

IN DEDICATION *The morning after*...

This Annual Report is dedicated to all the citizens of our Town for their patience, good spirits, and support of their neighbors during the December ice storm. Throughout our Town, during the most trying days, citizens worked together to clean up, look after neighbors, volunteer at the shelter, donate food, lend generators, make emergency repairs and, in all, exhibit the finest of human qualities: love for others.





Table of Contents

DIRECTORY OF TOWN OFFICIALS	3
2008 Town Meeting Minutes	11
2009 Warrant	29
Layman's Warrant	39
2009 Budget	55
Indefinite Delegation of Authority	67
FINANCIAL REPORTS	
2007 Audit Report	/3
2008 Trustee of the Trust Funds Report	80
2008 Capital Reserve Funds	82
2008 Report of Expenditures 2008 Statement of Bonded Debt	0/
2008 Summary of Inventory Valuation	89
2008 Tax Rate Town Clerk's Report	91
Tax Collector's Report	93
Treasurer's Report	90
Alice Poole Fund Report	98
REPORTS – BOARDS, COMMISSIONS AND COMMITTEES	101
Board of Selectmen	103
Town Moderator	105
Cemetery Committee	106
Cemetery Committee Community Center Committee	108
Conservation Commission	.112
Economic Development Council	.117
Energy Committee	121
Historic District Commission	124
Library Treasurer	126
Library Trustees	
Meetinghouse Committee	129
Monadnock Advisory Committee	131
Planning Board	132
T. E. A. M. Jaffrey	133
Jaffrey Rindge Memorial Ambulance	135
Zoning Board of Adjustment	137
REPORTS – STAFF	
Town Manager	
Building Inspector	142
Fire Department	
Health Officer	
Library Director	147
Overseer of the Public Welfare	
Police Department	149
Public Works Department	150
Recreation Department	155
Regional Prosecutor	160
VITAL STATISTICS	162
JAFFREY COMMUNITY PROFILES	
DIRECTORY OF TAXABLE PROPERTY	1/9

Photo Credits: *The cover picture was taken by Kathleen Batchelder and the other ice storm pictures were taken by Olivia Lemire.*

ELECTED OFFICIALS

BOARD OF SELECTMEN

G. Clay Hollister, Chairman	Term expires 2009
Franklin W. Sterling, Jr.	Term expires 2010
Donald MacIsaac	Term expires 2011

LIBRARY TRUSTEES

C. Tuesday Wright, Chairman	Term expires 2009
Mary Jo Marvin, Secretary	Term expires 2009
Carolyn Jalbert, Treasurer	Term expires 2010
Elizabeth Shea	Term expires 2010
Richard Porter	Term expires 2011

MODERATOR

Marc Tieger
Phil Cournoyer, Assistant (Appointed)
Jeanne LaBrie, Assistant (Appointed)

Term expires 2009

REPRESENTATIVES TO THE GENERAL COURT

Susan Emerson	Term expires 2010
John Hunt	Term expires 2010
Bonnie Mitchell	Term expires 2010
Franklin W. Sterling, Jr.	Term expires 2010

SUPERVISORS OF THE CHECKLIST

Betty Balentine	Term expires 2010
Kathleen Sterling	Term expires 2012
Caroline Hollister	Term expires 2014

TOWN CLERK

Maria Chamberlain Dawn Oswalt, Deputy (Appointed) Term expires 2009

TREASURER

Sandra Stewart Term expires 2009 Theresa Chamberlain, Deputy (Appointed)

TRUSTEES OF THE TRUST FUND

Gary Arceci	Term expires 2009
Charles Marvin	Term expires 2011
Frank Mieso	Term expires 2010

APPOINTED OFFICIALS

BUDGET COMMITTEE

Robert Bussiere, Chairman	Term expires 2010
Robert Jalbert	Term expires 2009
Sara Belletete-Abitz	Term expires 2009
Norman Langevin	Term expires 2010
William Gilson	Term expires 2011
Sarah Cournoyer	Term expires 2011
Franklin W. Sterling, Jr.	Selectmen's Representative

CEMETERY COMMITTEE

Donald Cramb, Memb	oer at Large	Term expires 2010
Cynthia Hamilton, Me	ember at Large	Term expires 2010
Thomas Rothermel, M	lember at Large	Term expires 2011
Randyl Cournoyer	Cour	noyer Funeral Home
Vacant	American Legion/	VFW Representative
Robert Stephenson	Historical Sc	ciety Representative
Donald A. MacIsaac	Selectr	men's Representative

COMMUNITY CENTER COMMITTEE

Susan Leach, Chair	Owen Houghton
John Baird	Matt Keenan
Jeanne Duval	Susan Peterson
Will Duval	Walt Pryor
Gus Harris	Lisa Record
Kyle Hotaling	Keith Dupuis
Christy Bergeron	Owen Houghton
G. Clay Hollister, Selectmen's Rep.	

CONSERVATION COMMISSION

John O. Field, Chairman	Term expires 2009
James R. Bearce	Term expires 2010
Nora Barton Bryant	Term expires 2010
Carolyn D. Garretson	Term expires 2010
William J. Graf	Term expires 2010
Ronald Rogstad, Alternate	Term expires 2011
Patricia T. Weiner, Alternate	Term expires 2011
Donald A. MacIsaac	Selectmen's Representative

ECONOMIC DEVELOPMENT COUNCIL

James Dumont, O	Chairman	Term expires 2009
Steve Krause		Term expires 2009
Kathleen Batche	lder	Term expires 2009
Steven Walker		Term expires 2010
Donald MacIsaa	с	Selectmen's Representative
Jo Anne Carr	Dir. of Planning	and Economic Development

HEALTH OFFICER

Joseph Frederick (Rick) Forcier, Jr. David Baron

HISTORIC DISTRICT COMMISSION

Janet Grant, Chair	Term expires 2010
Karen Nadeau, Vice Chair	Term expires 2009
Christine Pedott, Acting Secretary	Term expires 2011
Thomas Rothermel	Term expires 2011
Neil Ritter, Alternate	Term expires 2009
John Minteer, Alternate	Term expires 2011
Richard Ames, Alternate	Term expires 2011
Teresa Sargent, Alternate	Term expires 2011
Franklin W. Sterling, Jr.	Selectmen's Representative
Robert Deschenes	Planning Board Rep.

MEETINGHOUSE COMMITTEE

Janet Grant Robert Stephenson G. Clay Hollister Historic District Commission Village Improvement Society Selectmen's Representative

MONADNOCK ADVISORY COMMISSION

Ann Royce, Chairman John Smith

PLANNING BOARD

Michael J. Shea Edward Merrell, Vice Chair Richard Grodin, Secretary Robert Deschenes John W. McCarthy Thomas Doane, Alternate Mark Kresge, Alternate James Moore G. Clay Hollister Term expires 2011 Term expires 2009 Term expires 2010 Term expires 2010 Term expires 2010 Term expires 2009 Term expires 2010 Term expires 2011 Selectmen's Representative

SCHOOL BUDGET ADVISORY COMMITTEE

Rand Hinman Vacancy Term expires 2010

T.E.A.M. JAFFREY BOARD OF DIRECTORS

Pat MacIsaac, President Joanne Buck, Vice President Raymond Dodge, Secretary Georgia Scaringe, Treasurer Melanie McDonald Suzanne Mieso Gary Hunter Dawn Oswalt Bill Schofield Kathleen Batchelder, Executive Director Ex-officio

ZONING BOARD OF ADJUSTMENT

James Dumont, Chairman	Term expires 2009
Raymond T. Dodge, Vice Chairman	Term expires 2010
Lee Sawyer	Term expires 2010
Andrew Webber	Term expires 2011
Ernest J. Belletete	Term expires 2009
Kenneth Campbell, Alternate	Term expires 2010

TOWN OF JAFFREY EMPLOYEES

TOWN OFFICE PERSONNEL

Michael Hartman	Town Manager
Susan Richard	Administrative Assistant
Erlene Lemire	Secretary/Property Records
Dawn Oswalt	Tax Collector
Pamela Bernier	Finance Director
Phyllis Symonds	Finance Assistant (Part-time)
David Baron	Building Inspector
Jo Anne Carr	Director of Planning and Economic Dev.
Mark Kresge	Information Technology

FIRE DEPARTMENT (by Rank/Senority)

David Chamberlain	Fire Chief/Firefighter II/EMT
Keith Dupuis	Assistant Fire Chief/Firefighter II/EMT
Mark Bosse	Captain/Firefighter II/EMT
Chris Bergeron	EMS Captain/Firefighter I/EMT
Peter Chamberlain	Retired 11/30/08
Dave Kemp	2nd Lieutenant/Firefighter II
Wayne St. Laurent	3rd Lieutenant/Firefighter II/EMT
James Devlin	Firefighter I
William Oswalt	Firefighter I
Andy Baranowski	Firefighter I
Art Snow	Resigned 8/7/08
Richard Trempe	Firefighter I
Michael Greenough	Firefighter II/EMT-I
Dean Deschenes	Firefighter II/EMT
Scott Kemp	Firefighter I
David Cloutier	Firefighter I
Kris Shelley	Firefighter II/EMT
Adam Dunning	Firefighter II/EMT
Mark Lambert	Firefighter II/EMT
Matthew Ellia	Firefighter II/EMT-I
Raymond Turilli	Firefighter II/EMT
John Sava	Firefighter II
Dale Desmarais	Resigned 9/8/08
Clayton Olin	Firefighter I/EMT
James Golisano	Firefighter SCBA
Tony White	Probationary FF
Kassandra Dupre	Probationary FF
Ken Whicker	Firefighter II/EMTI
	0

LIBRARY PERSONNEL Joan Knight Director Linda Gleason Library Assistant Kathleen John Library Assistant Marilyn Simons Library Assistant Sheila Vanderhorst Children's Librarian OVERSEER OF PUBLIC WELFARE Mary Drew Director

POLICE DEPARTMENT William Oswalt Scott Stevens **Brandon Nicholopoulos** Craig Tucker Terry Choate Joseph Hileman Robert Fetzner Joseph Golinski Christopher Anderson **Thomas Bishop** Christopher Follomon Denise Chatel James Dumont Jacqueline Duval David O'Neil Paul Dionne Philip LaBrie

Chief Detective Officer Sergeant Sergeant Officer Part-time Officer Officer Officer Officer Officer Executive Assistant **Crossing Guard** Crossing Guard Crossing Guard **Crossing Guard** Crossing Guard

PUBLIC WORKS DEPARTMENT

Randall W. Heglin		Director
Douglas H. Starr		Town Engineer
Joseph Frederick (Rich	k) Forcier, Jr.	Maintenance Division
		Foreman
Thomas Lambert	Water Div. Fo	reman/Water Operator II
Andrew Baranowski		Utility Support
Averil Currier		Administrative Assistant

Janet Chalke Sherry Goss Bruce Hanson Bruce Hautanen James Eddy David Kemp Damon Poor James Price Howard Eaves Scott Hood Transfer/Recycling Center (Supervisor) Transfer/Recycling Center Attendant Transfer/Recycling Center Attendant Equipment Operator Truck Driver Mechanic Truck Driver Equipment Operator Laborer

RECREATION DEPARTMENT

Walter Pryor James Golisano Caren Lewis Janet Sullivan Alan Morris Karen Morris

REGIONAL PROSECUTOR

Richard Carpenter, Jr. Stephanie Marshall Director Program Director Administrative Assistant Senior Program Coordinator Maintenance Technician Part-time Program Assistant

> Prosecutor Legal Assistant

Results of the Annual Town Meeting March 11, 2008



STATE OF NEW HAMPSHIRE TOWN OF JAFFREY ANNUAL TOWN MEETING WARRANT 2008 Elections – March 11, 2008 (8:00 a.m. to 7:00 p.m.) Business Meeting – March 15, 2008 (9:00 a.m.)

TO: The inhabitants of the Town of Jaffrey, in the County of Cheshire, in the State of New Hampshire, qualified to vote in Town affairs:

You are hereby notified to meet at the Veterans of Foreign War, Post 5613 in said Jaffrey on Tuesday, the 11th of March, 2008 at eight o'clock in the forenoon (polls close at 7:00 p.m.) to vote for the town officers and to act on other questions as required by law to be decided by official ballot. Pursuant to RSA 39:2a and the vote of the Town at the adjourned session of Town Meeting on March 13, 1979 and the Town Meeting on March 13, 1993, the business portion of the meeting will be recessed until nine o'clock in the forenoon, Saturday, March 15th, 2008, at the Ernest J. Pratt Auditorium in Jaffrey, at which time the Town will act on all subjects described in the following Warrant Articles except those requiring action by official ballot:

Art. 1. To choose the following Town Officers: (by Official Ballot)

Selectman - for three-year term – Donald MacIsaac Trustee of Trust Funds - for three-year term – Charles B. Marvin Library Trustee - for three-year term – Richard Porter Supervisor of the Checklist –for six-year term – Caroline Hollister Moderator – for two-year term – Marc P. Tieger Town Clerk – for three-year term – Maria Chamberlain Treasurer – for three-year term – Sandra M. Stewart

Art. 2. To see if the Town will vote to adopt the following amendments to the Jaffrey Zoning Ordinances, as proposed by the Jaffrey Planning Board, to be voted on by Official Ballot: (The exact text, and related material, of each of these proposed changes is available at the Town Clerk's office and at the polling place.)

1. Are you in favor of Amendment #1 to the Jaffrey Land Use Plan as proposed by the Planning Board? This amendment proposes to change the title of the "Jaffrey Land Use Plan" to the "Jaffrey Zoning Ordinances".

Yes- 580 No- 168

2. Are you in favor of Amendment #2 to the Jaffrey Land Use Plan as proposed by the Planning Board? This Amendment deletes Para 4.26C of the Land Use Plan, which states that undevelopable land will not be considered in calculating density requirements.

Yes- 481 No- 255

3. Are you in favor of Amendment #3 to the Land Use Plan as proposed by the Planning Board? This amendment establishes the Mountain Zone as its own district (vs. the current overlay to the Rural Zone) and simplifies/ clarifies the requirements to provide differentiation with the existing Rural Zone.

Yes- 563 No-189

4. Are you in favor of Amendment #4 to the Land Use Plan as proposed by the Planning Board? This amendment revises the Open Space Development Plan (OSDP) ordinance to encourage its use and better define its requirements.

Yes-568 No-165

5. Are you in favor of updating the Floodplain Ordinance with revisions as proposed by the National Flood Insurance Program (OEP)?

Yes-607 No-118

The meeting was called to order at 9:10 a.m. The attendants were asked to stand as the Boy Scouts from Troop 33 Michael Sisk and Garrett Bergeron presented the colors and Locke Trimble led the assembly in the Pledge of Allegiance. After which Mr. Tieger, (the moderator), asked everyone to remain standing as he read the following:

"Once again we come together again as is our tradition to help guide and decide the business of the Town for the coming year. We are citizens with different philosophies and options and yet we are united in our common purpose – the continuing commitment to the well being of this wonderful town which we are so fortunate to call home.

We come with heavy hearts and confused minds, as we observe world events. For some of us this anxiety is intensified as our sons and daughters, husbands and wives, and our dear friends have been called to the service of their country. Please know that our thoughts and prayers are with them and with you, in theses most difficult times. We also respect and understand the rights of those with differing opinions and we sympathize with them in their aguish. Above all we are reminded again of how fortunate we are to live in the United States of America where the rights of all are respected.

As we reflect on the losses our community has endured during the past year we re-affirm in silence our gratitude to those of our community who are no longer with us. Let us pledge to honor their memories by continuing their tasks and upholding the values in which they believed.

So let us listen and question, let us speak and debate with civility and respect, let us learn from others even as we put forth our own views, and when the meeting is over let us leave here with the knowledge that the tradition of our Jaffrey Town Meeting, and our of participation in it, remains stronger than ever. Please join me in a few moments of silent meditation and reflection."

Mr.Tieger than recognized Chairman of the Board of Selectmen, Rick Lambert. Rick Lambert then offered the following resolutions:

"Whereas Sara Belletete-Abitz served the Town of Jaffrey with honor and distinction as a member of TEAM Jaffrey;

Now, therefore, be it resolved and proclaimed in Town Meeting convened March 15, 2007, that the Town of Jaffrey wishes to express our thanks and sincere gratitude and that this expression of our thanks be made a part of the official record of this meeting."

"Whereas John Sanderson served the Town of Jaffrey with honor and distinction as a member of the Historic District Commission;

Now, therefore, be it resolved and proclaimed in Town Meeting convened March 15, 2008, that the Town of Jaffrey wishes to express our thanks and sincere gratitude and that this expression of our thanks be made a part of the official record of this meeting."

"Whereas Steve Rigopoulus served the Town of Jaffrey with honor and distinction as a member of TEAM Jaffrey;

Now, therefore, be it resolved and proclaimed in Town Meeting convened March 15, 2008, that the Town of Jaffrey wishes to express our thanks and sincere gratitude and that this expression of our thanks be made a part of the official record of this meeting."

"Whereas Birgit Johanson served the Town of Jaffrey with honor and distinction as a member of the Conservation Commission;

Now, therefore, be it resolved and proclaimed in Town Meeting convened March 15, 2008, that the Town of Jaffrey wishes to express our thanks and sincere gratitude and that this expression of our thanks be made a part of the official record of this meeting."

"Whereas Cynthia Weimann served the Town of Jaffrey with honor and distinction as a member of the Community Center Committee;

Now, therefore, be it resolved and proclaimed in Town Meeting convened March 15, 2008, that the Town of Jaffrey wishes to express our thanks and sincere gratitude and that this expression of our thanks be made a part of the official record of this meeting."

"Whereas Nick Hill served the Town of Jaffrey with honor and distinction as a member TEAM Jaffrey;

Now, therefore, be it resolved and proclaimed in Town Meeting convened March 15, 2008, that the Town of Jaffrey wishes to express our thanks and sincere gratitude and that this expression of our thanks be made a part of the official record of this meeting."

"Whereas Tammy Griffin served the Town of Jaffrey with honor and distinction as a member of the Economic Development Council;

Now, therefore, be it resolved and proclaimed in Town Meeting convened March 15, 2008, that the Town of Jaffrey wishes to express our thanks and sincere gratitude and that this expression of our thanks be made a part of the official record of this meeting."

"Whereas Patty Farmer served the Town of Jaffrey with honor and distinction as a member of the Budget Committee;

Now, therefore, be it resolved and proclaimed in Town Meeting convened March 15, 2008, that the Town of Jaffrey wishes to express our thanks and sincere gratitude and that this expression of our thanks be made a part of the official record of this meeting."

"Whereas John Zimardo served the Town of Jaffrey with honor and distinction as a member of the Conservation Commission;

Now, therefore, be it resolved and proclaimed in Town Meeting convened March 15, 2008, that the Town of Jaffrey wishes to express our thanks and sincere gratitude and that this expression of our thanks be made a part of the official record of this meeting."

"Whereas Wayne Desrosiers served the Town of Jaffrey with honor and distinction as a member of the Energy Committee;

Now, therefore, be it resolved and proclaimed in Town Meeting convened March15, 2008, that the Town of Jaffrey wishes to express our thanks and sincere gratitude and that this expression of our thanks be made a part of the official record of this meeting."

The resolutions were accepted by acclamation.

Selectman Clay Hollister was recognized. He offered the following resolution:

"Whereas Richard Lambert served the Town of Jaffrey with honor and distinction as a member of the Board of Selectmen:

Now, therefore, be it resolved and proclaimed in Town Meeting convened March 15, 2008, that the Town of Jaffrey wishes to express our thanks and sincere gratitude and that this expression of our thanks be made a part of the official record of this meeting."

The resolution was accepted by a standing ovation.

Mr. Tieger then welcomed everyone to the meeting. Mr. Tieger introduced the front tables where the Selectmen, Town Manager, Department heads, Town Clerk and Budget Committee Chairman sat.

Mr. Tieger made note that Phil Cournoyer had been sworn in as Assistant Moderator for this town meeting. That he would be moderating a few of the articles and that he would also be over seeing the Ballot box for secret ballot articles.

Mr. Tieger went over the basic ground rules and guidelines for how our town meeting is conducted. He recognized the following non-residents to be allowed to speak: Town attorney David Tower, Town manager Michael Hartman, Town engineer Randy Heglin, and Developer Terry Aho.

Mr. Tieger thanked the Fire Departments "Fast Squad" for providing refreshments.

Mr. Tieger congratulated the Conant High School girl's basketball team for their State Title and the boy's team for their third straight State Title.

Mr. Tieger proposed to waive reading of the Warrant in its entirety. It was so moved and seconded.

Mr. Tieger read the results of Tuesday's voting.

Art. 3. That all reports submitted by Town Officers be accepted as read and as printed in the Town Report.

So moved and seconded. Town Clerk, Maria Chamberlain apologized for the disappointment anyone had in the Vital Stats not being in the report and "it was done with only the best intentions of it being one less source

for someone to misuse the information". She also stated that 2007 statistics will be published next year along with 2008 statistics "unless otherwise requested."

Owen Houghton presented the following amendment, on behalf of the Jaffrey Historical Society: "That all reports submitted by Town Officers be accepted as read and as printed in the Town Report, with the following exception: that from this time forward the Vital Statistics shall be included in the Town Report as per Article 19 of the 1981 Town Meeting; Further, that the Vital Statistics of 2007 be printed in the 2008 Town Report." This motion was seconded.

The article, as amended, was passed by voice vote.

Art. 4. To see if the Town will vote to approve the cost items included in the collective bargaining agreement reached between the Town and the Public Works Union, AFSCME Local 2973 that calls for the following increase in salaries and benefits, this amount is included in Article 8. Recommended by the Selectmen and the Budget Committee.

Year	Estimated Increase in Cost Items
2008	\$61,529

Selectman Frank Sterling moved and addressed the article. With no discussion it was moved to vote on the article.

The article passed by voice vote.

Art. 5. Shall the Town, if Article 4 is defeated, authorize the governing body to call one special meeting, at its option, to address Article 4 cost items only?

This article was postponed indefinitely.

Art. 6. To see if the Town will vote to approve the cost items included in the collective bargaining agreement reached between the Town and the Police Union, AFSCME Local 3657, that calls for the following increase in salaries and benefits, this amount is included in Article 8. Recommended

by the Selectmen and the Budget Committee.

Year	Estimated Increase in Cost Items
2008	\$65,223

Selectman Frank Sterling moved and addressed the article. With no discussion the article it was moved to vote on the article.

The article passed by voice vote.

Art. 7. Shall the Town, if Article 6 is defeated, authorize the governing body to call one special meeting, at its option, to address Article 6 cost items only?

This article was postponed indefinitely.

Art. 8. To see if the Town will vote to raise and appropriate the sum of \$6,975,714 for general municipal operations. Recommended by the Selectmen and Budget Committee.

The article was moved by Budget Chairman Robert Bussiere and seconded by Selectman Rick Lambert. Mr. Lambert addressed the article by thanking the new town manager the tight budget.

Mr. Bussiere thanked his fellow Budget Committee members for their responsibly and diligence in addressing the budget. He stated that there is a 5.8% increase due to energy, heath service and cost of living- a "bare bones" budget.

With only one question the article was moved to a vote.

The article passed by voice vote.

Art. 9. To see if the Town will vote to raise and appropriate the sum of \$45,000, and to deposit said sum into the capital reserve fund established in 2002 under RSA 35:1, for the purpose of conducting a Town wide property revaluation. Recommended by the Selectmen and the Budget Committee.

Selectman Clay Hollister moved and addressed the article. After a couple of questions the article was moved to vote.

The article passed by voice vote.

Art. 10. To see if the Town will vote to raise and appropriate the sum of \$125,000 for the purpose of purchasing new sidewalk plow. The purchase will be funded by 45,000 from Capital Reserve, \$40,000 from the Downtown TIFD and \$40,000 from the General Fund. Recommended by the Selectmen and the Budget Committee.

Selectman Clay Hollister moved and addressed the article. After a couple of comments the article was moved to vote.

The article passed by voice vote.

Art. 11. To see if the Town will vote to raise and appropriate the sum of \$25,000 for the purpose of purchasing and installing a new electrical back up generator for the Fire Department. Recommended by the Selectmen and the Budget Committee.

Selectman Frank Sterling moved the question and Selectman Rick Lambert addressed the article.

Chairman of the Budget Committee Robert Bussiere gave a "that-a-boy" to the Fire Chief in his work at getting Grant money whenever possible. After a brief question the article was moved to vote.

The article passed by voice vote.

Phil Cournoyer moderated the two articles.

Art. 12. To see if the Town will vote to raise and appropriate the sum of no more than \$70,000 for the purpose of acquiring a parcel of land (Map 239, Lot 213), consisting of approximately 1 acre, to complete the ball-field complex and as the site for a possible community center location in the future, and for costs associated with the purchase including surveys, closing costs and legal costs and other such costs necessary to complete the purchase. Funded \$35,000 from the Downtown TIFD and \$35,000 from the General Fund. Recommended by the Selectmen and the Budget Committee.

Selectman Clay Hollister moved and addressed the article. It was explained that the land was being purchased from the State and that we could not purchase it for less than the appraisal value.

After some questions, comments and words of support for the purchase the article was moved to vote.

The article passed by a unanimous voice vote.

Art.13. To see if the Town will vote to ratify the expenditure of up to \$160,000 for the acquisition of a conservation/water quality easement and for associated costs with the purchase. Said costs to include due diligence studies, surveys, appraisal, closing costs, legal fees and other such costs necessary to complete the purchase, by negotiated purchase, gift or otherwise, as substantiated by an independent third party appraisal using funds from the existing Conservation Fund and/or grants and/or private contributions, upon certain property referred to as "Grey Goose Farmland" with two accesses both off Squantum Road, consisting of 56 acres more or less, and being shown on Assessor's Map 242 as Lots 57.3 (31+/- acres) and 57.4 (25+/- acres), to be conveyed to the Town of Jaffrey in accordance with New Hampshire Chapter 36-A and other relevant New Hampshire statutes relating to Conservation, to be under the care, custody, management and control of the Jaffrey Conservation Commission for the purpose of protecting down gradient and subsurface water supplies, protection of agricultural soils, conservation of other natural resources including wildlife habitat and potential public access for passive recreation, and other uses consistent with the conservation, Submitted by the Conservation Commission. Recommended by the Selectmen and Budget Committee.

Selectman Frank Sterling moved and addressed the article. Brenda Bhatti from the Conservation Commission gave an overview of how all of this developed.

After some questions and comments the article was moved to a vote.

The article unanimously passed by voice vote.

At this point Marc Tieger took back the moderating duties.

Art.14. To see if the Town will vote to raise and appropriate the sum of \$3,000 and to be deposited into the Cemetery Trees Trust Fund created in

2007. Recommended by the Selectmen and Budget Committee.

Selectman Frank Sterling moved and addressed the article. After a couple of comments the article was moved to a vote.

The article passed by voice vote.

Art.15. To see if the Town will vote to raise and appropriate the sum of \$2,500 to be deposited into the Gravestone Restoration Trust Fund established in 2000. Recommended by the Selectmen and the Budget Committee.

Selectman Frank Sterling moved and addressed the article. After a couple of comments the article was moved to a vote.

The article passed by voice vote.

Art.16. To see if the Town will vote to raise and appropriate the sum of \$3,000 to be deposited into the Meeting House Trust Fund established in 1991. Recommended by the Selectmen and Budget Committee.

Selectman Clay Hollister moved and addressed the article. With no questions or comments the article was moved to vote.

The article passed by voice vote.

Art. 17. To see if the Town will vote to amend Article 12 of the 1998 Town Meeting to provide that the Town Clock fund is to be utilized for the maintenance and repair of both Town Clocks. (2/3 vote required) Recommended by Selectmen.

(2/3 vote required) Recommended by Selectmen.

Selectman Clay Hollister moved and addressed the article. With no questions or comments a Division vote was taken.

Yes – 149 No-0 The article passed unanimously.

Art. 18. To see if the Town will vote to accept the Stone Arch Bridge Tax Increment Finance District Financing Plan.

Selectman Rick Lambert moved and addressed the article.

Ken Campbell moved the following amendment: "To see if the Town will vote to accept the Stone Arch Bridge Tax Increment Finance District Financing Plan. Deleting the \$60,000 as shown on the Stone Arch Bridge TIF district summary which had been ear marked for survey and design of water expansion."

The amendment was seconded by Betty Royce. After a lot of discussion the article, as amended, was moved to a standing vote.

Yes- 53 No-101 The amendment failed.

After one comment on the article it was moved to vote on the original article.

The article passed by voice vote.

Art. 19. To see if the Town will vote to accept the Downtown Tax Increment Finance District Financing Plan.

Selectman Rick Lambert moved and addressed the article. After a couple of comments and questions the article was moved to vote.

The article passed by voice vote.

Phil Cournoyer moderated the next article.

Art. 20. To see if the Town will vote to authorize the Board of Selectmen to accept as a town roadway (Class V) the construction and completion of approximately 1300 feet of Perry Road (Clover Farms Subdivision) once all conditions of the Town, its Boards and Departments have been satisfied. Approved by the Planning Board on January 10, 2006, and as built to Town specifications at no cost to the Town of Jaffrey. Submitted by Board of Selectmen.

Selectman Clay Hollister moved and addressed the article. Terry Aho then spoke about the history of the road, etc. After some lively questions and

comments the article was moved to vote.

The article passed by voice vote.

Marc Tieger resumed moderating.

Art. 21. To see if the Town will vote to rescind Article 21 of the 1987 Annual Town Meeting regarding the discharge of firearms in the vicinity of Cheshire Pond. Recommended by the Selectmen.

Selectman Frank Sterling moved and addressed the article. After some passionate comments and some questions the article was moved to vote.

The article passed by voice vote.

Art. 22. To see if the Town will vote to amend Article 23 of the 1993 Annual Town Meeting to authorize that any proceeds which accrue from forest management on town-owned property shall be apportioned 50% to the Conservation Fund and 50% to the Town's General Fund, Enterprise Fund or Special Revenue Fund. This amendment shall expire on December 31, 2018, at which time, going forward, in accordance with Article 23 of the 1993 Annual Town Meeting, all revenues from forest management on Town property shall be placed in the Conservation Fund. Recommended by the Selectmen. Accepted by the Conservation Commission.

Selectman Rick Lambert moved and addressed the article.

Betty Royce moved to amend the article so that it deleted "Enterprise Fund or Special Revenue Fund." After some questions and comments Mrs. Royce withdrew her request to amend the article.

Discussion on the original article then proceeded. After many more comments it was moved to vote. It had been requested to vote on this as a secret ballot. Mr. Tieger instructed the voters to use their "a" ballot; he then declared the polls open for a sufficient amount of time to allow everyone to vote. The results were as follows:

Yes-81 No-64 The article passed by ballot vote.

Art. 23. To see if the Town will vote to raise and appropriate the sum of \$18,000 to support the Jaffrey-Rindge Memorial Ambulance for the ensuing year. Submitted by Petition. Recommended by the Selectmen and the Budget Committee.

The article was moved and second. Dr. Ross Ramey, President of the Jaffrey-Rindge Memorial Ambulance addressed the article.

With not discussion the article was moved to vote.

The article passed by voice vote.

Art. 24. To see if the Town will vote to raise and appropriate the sum of \$7,000 for the support of the Monadnock Community Early Learning Center, a non-profit agency, or take any other action relating thereto. Submitted by Petition. Recommended by the Selectmen and the Budget Committee.

The article was moved and seconded. The article was addressed by Susan Leach. After one comment in support of the article the article was moved to vote.

The article passed by voice vote.

Roy Stone moved to restrict reconsideration on all articles already passed. It was seconded and passed by voice vote.

Art. 25. To see if the Town will vote to raise and appropriate the sum of \$7,163 for Monadnock Family Services, or take any other action relating thereto. Submitted by Petition. Recommended by the Selectmen and the Budget Committee.

Bill Driscoll moved and addressed the article. With no discussion the article was moved to vote.

The article passed by voice vote.

Art. 26. To see if the Town will vote to raise and appropriate the sum of \$17,000 to support HCS – Home Healthcare, Hospice and Community Services to support the continuance of visiting nursing services being provided to the residents of Jaffrey. Submitted by Petition. Recommended by the Selectmen and the Budget Committee.

Owen Houghton moved and addressed the article. With no discussion the article was moved to vote.

The article passed by voice vote.

Art. 27. To see if the Town will vote to raise and appropriate the sum of \$5,000 to help support the work of The Community Kitchen, Inc. in Keene, NH. Submitted by Petition. Recommended by the Selectmen and the Budget Committee.

Bill Jackson moved and addressed the article. After a couple of comments the article was moved to vote.

The article passed by voice vote.

Art. 28. To see if the Town will vote to raise and appropriate the sum of \$3,800 (three thousand eight hundred dollars) to Southwestern Community Services, Inc., a private non-profit, multi-service, anti-poverty agency. Submitted by Petition. Recommended by the Selectmen. Not recommended by the Budget Committee.

Candy Murphy moved and addressed the article. After a few comments the article was moved to vote.

The article passed by voice vote.

Art. 29. To see if the Town will vote to approve the following resolution to be forwarded to our elected officials at the local and state levels: Resolved: We the citizens of Jaffrey, NH believe in a New Hampshire that is just and fair. The property tax has become unjust and unfair. State leaders who take a pledge for no new taxes perpetuate higher and higher property taxes. We call on our State Representatives, our State Senator and our Governor

to reject the "Pledge", have an open discussion covering all options, and adopt a revenue system that lowers property taxes. Submitted by petition.

Owen Houghton moved and addressed the article. After many comments the article was moved to vote.

The article passed by voice vote.

Art. 30. To take up any other business which may come legally before this meeting.

After a brief question the meeting was adjourned at 2:45 P.M.

Respectfully submitted by,

Maria Chamberlain Jaffrey Town Clerk

Warrant



- 2009 Warrant -

STATE OF NEW HAMPSHIRE TOWN OF JAFFREY ANNUAL TOWN MEETING WARRANT 2009 Elections – March 10, 2009 (8:00 a.m. to 7:00 p.m.) Business Meeting – March 14, 2009 (9:00 a.m.)

TO: The inhabitants of the Town of Jaffrey, in the County of Cheshire, in the State of New Hampshire, qualified to vote in Town affairs:

You are hereby notified to meet at the Veterans of Foreign War, Post 5613 in said Jaffrey on Tuesday, the 10th of March, 2009 at eight o'clock in the forenoon (polls close at 7:00 p.m.) to vote for the town officers and to act on other questions as required by law to be decided by official ballot. Pursuant to RSA 39:2a and the vote of the Town at the adjourned session of Town Meeting on March 13, 1979 and the Town Meeting on March 13, 1993, the business portion of the meeting will be recessed until nine o'clock in the forenoon, Saturday, March 14th, 2009, at the Ernest J. Pratt Auditorium in Jaffrey, at which time the Town will act on all subjects described in the following Warrant Articles except those requiring action by official ballot:

Art. 1. To choose the following Town Officers: (by Official Ballot)

Selectman - one person for three-year term Trustee of Trust Funds - one person for three-year term Library Trustee - two persons for three-year terms

Art. 2. To see if the Town will vote to adopt the following amendments to the Jaffrey Zoning Ordinance, as proposed by the Jaffrey Planning Board, to be voted on by official ballot:

- 1. Are you in favor of amending the Zoning Ordinance, Section XIV Signs, to clarify certain definitions, permitting requirements and enforcement procedures. The full text of the proposed changes is available at the Town Clerk's office and at the polling place.
- 2. Are you in favor of amending the Zoning ordinance, Section

— 2009 Warrant —

5.2 Areas and Setback for Buildings – All Districts, to read as follows:

5.2 No lot on which a building is located in any district shall be reduced or changed in size or shape so that the building or lot fails to comply with the lot area, frontage, setback, yard or height provisions of this ordinance that are applicable to the construction or placement of the building on the lot unless a variance is obtained from the Zoning Board of Adjustment. This provision shall not apply, however, when a portion of a lot is taken for public purposes.

Art. 3. To see if the Town will vote to raise and appropriate the sum of Two Million Eight Hundred Sixty-two Thousand Dollars (\$2,862,000) for

- Water Main Replacement construction (Bullet Tank/Cathedral Road/Prescott Road \$1.2 million)
- Water Main extension (extension to the Stone Bridge TIFD \$1.662 million)

and to authorize the issuance of not more than Two Million Eight Hundred Sixty-two Thousand Dollars (\$2,862,000) of bonds and notes in accordance with the provisions of the Municipal Finance Act (RSA 33, et. seq.), as amended, and to authorize the Board of Selectmen to issue, negotiate, sell and deliver such bonds or notes, and to determine the rate of interest thereon and the maturity and other terms thereof, and to take any other action the Board deems appropriate to effectuate the sale and/ or issuance of said bonds and to authorize the Selectmen to apply for, obtain and accept federal, state or other aid which may be available for said project and to comply with all laws applicable to this project: further without impairing the status of this bond as a general obligation bond of the Town, it is the intention of the Selectmen that the debt service on this bond will be paid 2/3 by the Water User fees and 1/3 general tax revenue. Recommended by the Selectmen and the Budget Committee. 2/3 Ballot Vote Required.

Art. 4. To see if the Town will vote to raise and appropriate the sum of Three Million Four Hundred Thousand Dollars (\$3,400,000) for construction of a Wastewater Filtration Process, Pellet Boiler and Sewer System improvements (Inflow Infiltration Removal and Pump Station

— 2009 Warrant —

Rehabilitation) and to authorize the issuance of not more than Three Million Four Hundred Thousand Dollars (\$3,400,000) of bonds and notes in accordance with the provisions of the Municipal Finance Act (RSA 33 et. seq.), as amended, and authorize the Board of Selectmen to issue, negotiate, sell and deliver such bonds or notes, and to determine the rate of interest thereon and the maturity and other terms thereof, and to take any other action the Board deems appropriate to effectuate the sale and/ or issuance of said bonds and to authorize the Selectmen to apply for, obtain and accept federal, state or other aid which may be available for said project and to comply with all laws applicable to this project; further without impairing the status of this bond as a general obligation bond of the Town, it is the intention of the Selectmen that the debt service on this bond will be paid 2/3 by Sewer User fees and 1/3 general tax revenue. Recommended by the Selectmen and Budget Committee. 2/3 Ballot Vote Required.

Art. 5. To see if the Town will vote to raise and appropriate the sum of One Million Two Hundred Thousand Dollars (\$1,200,000) for environmental assessment and commencement of preliminary design for road construction (Route 202 Bypass) and to authorize the issuance of not more than One Million Two Hundred Thousand Dollars (\$1,200,000) of bond and notes in accordance with the provisions of the Municipal Finance Act (RSA 33 et. seq.), as amended, and authorize the Selectmen to issue, negotiate sell and deliver such bonds or notes, and to determine the rate of interest thereon and the maturity and other terms thereof, and to take any other action the Board deems appropriate to effectuate the sale and/or issuance of said bonds and to authorize the Selectmen to apply for, obtain and accept federal, state or other aid which may be available for said project. This project is contingent upon the receipt of grant funding. Recommended by the Selectmen. 2/3 Ballot Vote Required.

Art. 6. To see if the Town will vote to raise and appropriate the sum of One Hundred Thousand Dollars (\$100,000) for the purpose of acquiring a parcel of land (Map 239, Lot 139) consisting of approximately ½ acre, to improve Humiston Field, and to authorize the issuance of One Hundred Thousand Dollars (\$100,000) of bonds and notes in accordance with the provisions of the Municipal Finance Act (RSA 33 et. Seq.) as amended, and to authorize the Board of Selectmen to issue, negotiate, sell and deliver

- 2009 Warrant -

such bonds or notes, and to determine the rate of interest thereon and the maturity and other terms thereof, and to take any other action the Board deems appropriate to effectuate the sale and/or issuance of said bonds. Recommended by the Selectmen and Budget Committee. 2/3 Ballot Vote Required.

Art. 7. That all reports submitted by Town Officers be accepted as read and as printed in the Town Report.

Art. 8. To see if the Town will vote to approve the cost items included in the collective bargaining agreement reached between the Town and the Public Works Union, AFSCME Local 2973 that calls for the following increase in salaries and benefits, this amount is included in Article 12. Recommended by the Selectmen and the Budget Committee.

Year	Estimated Increase in Cost Items
2009	\$12,140

Art. 9. Shall the Town, if Article 8 is defeated, authorize the governing body to call one special meeting, at its option, to address Article 8 cost items only?

Art. 10. To see if the Town will vote to approve the cost items included in the collective bargaining agreement reached between the Town and the Police Union, AFSCME Local 3657, that calls for the following increase in salaries and benefits, this amount is included in Article 12. Recommended by the Selectmen and the Budget Committee.

Year	Estimated Increase in Cost Items
2009	\$37,983

Art. 11. Shall the Town, if Article 10 is defeated, authorize the governing body to call one special meeting, at its option, to address Article 10 cost items only?

Art. 12. To see if the Town will vote to raise and appropriate the sum of \$7,590,372 for general municipal operations. Recommended by the Selectmen and Budget Committee.

— 2009 Warrant —

Art. 13. To see if the Town will vote to modify the income limit for elderly exemptions from property tax in the Town of Jaffrey, to a net annual income of not more than \$24,000 or, if married, a combined annual income of less than \$30,000. This change to the elderly exemption will take effect April 1, 2009.

Art.14. To see if the Town will vote to raise and appropriate the sum of \$3,000 to be deposited into the Cemetery Trees Trust Fund established in 2007. Recommended by the Selectmen and Budget Committee.

Art.15. To see if the Town will vote to raise and appropriate the sum of \$2,500 to be deposited into the Gravestone Restoration Trust Fund established in 2000. Recommended by the Selectmen and the Budget Committee.

Art.16. To see if the Town will vote to raise and appropriate the sum of \$3,000 to be deposited into the Meeting House Trust Fund established in 1991. Recommended by the Selectmen and Budget Committee.

Art. 17. To see if the Town will vote to accept the Stone Arch Bridge Tax Increment Finance District Financing Plan. Recommended by the Selectmen and the Budget Committee.

Art. 18. To see if the Town will vote to accept the Downtown Tax Increment Finance District Financing Plan. Recommended by the Selectmen and the Budget Committee.

Art. 19. To see if the Town shall adopt the provisions of RSA 36-A:4a,I(b) to authorize the Conservation Commission to expend Conservation Fund funds for contributions to qualified organizations for the purchase of property interests or facilitating transactions related thereto, where the property interest is to be held by the qualified organization and the Town will retain no interest in the property. The Conservation Commission shall consult with the Board of Selectmen prior to initiating any action under the provisions of RSA 36-A:4-a,I(b). Recommended by the Selectmen and the Conservation Commission. **Art. 20.** To see if the Town shall vote to adopt the provisions of RSA 36-A:4-a, I(a) to authorize the Conservation Commission to expend Conservation Fund funds to purchase interests in land outside the boundaries of our municipality, subject to the approval of the governing body. Recommended by the Selectmen and the Conservation Commission.

Art. 21. To see if the Town will vote to establish a Land Acquisition Capital Reserve Fund under the provisions of RSA 35:1 as part of the Town's Capital Improvement Program for the purpose of acquiring or assisting in the acquiring of land and conservation easements to conserve strategic open space for the Town of Jaffrey in order to stabilize tax base and help maintain scenic views, wildlife habitat and water quality. Recommended by the Selectmen and Conservation Commission.

Art. 22. To see if the Town will vote to raise and appropriate \$5,000 to be placed in the new Land Acquisition Capital Reserve Fund. Recommended by the Selectmen, Conservation Committee and Budget Committee.

Art. 23. To see if the Town will vote to raise and appropriate the sum of \$16,000 to support the Jaffrey-Rindge Memorial Ambulance for the ensuing year. Submitted by Petition. Recommended by the Selectmen and the Budget Committee.

Art. 24. To see if the Town will vote to raise and appropriate the sum of \$7,000 for the support of the Monadnock Community Early Learning Center, a non-profit agency, or take any other action relating thereto. Submitted by Petition. Recommended by the Selectmen and the Budget Committee.

Art. 25. To see if the Town will vote to raise and appropriate the sum of \$7,163 for Monadnock Family Services, or take any other action relating thereto. Submitted by Petition. Recommended by the Selectmen and the Budget Committee.

Art. 26. To see if the Town will vote to raise and appropriate the sum of \$17,000 to support HCS – Home Healthcare, Hospice and Community Services to support the continuance of visiting nursing services being provided to the residents of Jaffrey. Submitted by Petition. Recommended

by the Selectmen and the Budget Committee.

Art. 27. To see if the Town will vote to raise and appropriate the sum of \$6,000 to help support the work of The Community Kitchen, Inc. in Keene, NH. Submitted by Petition. Recommended by the Selectmen and the Budget Committee.

Art. 28. To see if the Town will vote to raise and appropriate the sum of \$3,800 to Southwestern Community Services, Inc., a private non-profit, multi-service, anti-poverty agency. Submitted by Petition. Recommended by the Selectmen and the Budget Committee.

Art. 29. To see if the Town will vote to raise and appropriate the sum of \$5,000 to the Park Theatre in Jaffrey, New Hampshire to demonstrate the Town's commitment to the restoration and re-opening of the Theatre for the benefit of its residents, businesses, schools and visitors and the greater Monadnock region beyond. Submitted by Petition. Recommended by the Selectmen and the Budget Committee

Art. 30. To take up any other business which may come legally before this meeting.

2009 Layman's Warrant



STATE OF NEW HAMPSHIRE TOWN OF JAFFREY ANNUAL TOWN MEETING WARRANT 2009 Elections – March 10, 2009 (8:00 a.m. to 7:00 p.m.) Business Meeting – March 14, 2009 (9:00 a.m.)

TO: The inhabitants of the Town of Jaffrey, in the County of Cheshire, in the State of New Hampshire, qualified to vote in Town affairs:

You are hereby notified to meet at the Veterans of Foreign War, Post 5613 in said Jaffrey on Tuesday, the 10th of March, 2009 at eight o'clock in the forenoon (polls close at 7:00 p.m.) to vote for the town officers and to act on other questions as required by law to be decided by official ballot. Pursuant to RSA 39:2a and the vote of the Town at the adjourned session of Town Meeting on March 13, 1979 and the Town Meeting on March 13, 1993, the business portion of the meeting will be recessed until nine o'clock in the forenoon, Saturday, March 14th, 2009, at the Ernest J. Pratt Auditorium in Jaffrey, at which time the Town will act on all subjects described in the following Warrant Articles except those requiring action by official ballot:

Art. 1. To choose the following Town Officers: (by Official Ballot)

Selectman - one person for three-year term Trustee of Trust Funds - one person for three-year term Library Trustee - two persons for three-year terms

Art. 2. To see if the Town will vote to adopt the following amendments to the Jaffrey Zoning Ordinance, as proposed by the Jaffrey Planning Board, to be voted on by official ballot:

1. Are you in favor of amending the Zoning Ordinance, Section XIV Signs, to clarify certain definitions, permitting requirements and enforcement procedures. The full text of the proposed changes is available at the Town Clerk's office and at the polling place.

LAYMAN'S LANGUAGE: This proposal clarifies definitions of

permanent, non-commercial and political signs and more clearly defines when a permit is required. Permitting procedures are also clarified providing application standards, timelines for the Town's issuance of a permit and process for enforcement.

2. Are you in favor of amending the Zoning ordinance, Section V, 5.2 Areas and Setback for Buildings – All Districts, to read as follows:

5.2 No lot on which a building is located in any district shall be reduced or changed in size or shape so that the building or lot fails to comply with the lot area, frontage, setback, yard or height provisions of this ordinance that are applicable to the construction or placement of the building on the lot unless a variance is obtained from the Zoning Board of Adjustment. This provision shall not apply, however, when a portion of a lot is taken for public purposes.

LAYMAN'S LANGUAGE: The proposal specifies that a variance must be obtained from the Zoning Board of adjustment to create a lot or place a building which does not conform to the provisions of the zoning ordinance.

Art. 3. To see if the Town will vote to raise and appropriate the sum of Two Million Eight Hundred Sixty-two Thousand Dollars (\$2,862,000) for

- Water Main Replacement construction (Bullet Tank/Cathedral Road/Prescott Road \$1.2 million)
- Water Main extension (extension to the Stone Bridge TIFD \$1.662 million)

and to authorize the issuance of not more than Two Million Eight Hundred Sixty-two Thousand Dollars (\$2,862,000) of bonds and notes in accordance with the provisions of the Municipal Finance Act (RSA 33, et. seq.), as amended, and to authorize the Board of Selectmen to issue, negotiate, sell and deliver such bonds or notes, and to determine the rate of interest thereon and the maturity and other terms thereof, and to take any other action the Board deems appropriate to effectuate the sale and/or issuance of said bonds and to authorize the Selectmen to apply for, obtain and accept federal, state or other aid which may be available for said project and to comply with all laws applicable to this project: further without impairing

the status of this bond as a general obligation bond of the Town, it is the intention of the Selectmen that the debt service on this bond will be paid 2/3 by the Water User fees and 1/3 general tax revenue. Recommended by the Selectmen and the Budget Committee. 2/3 Ballot Vote Required.

LAYMAN'S LANGUAGE: This article will allow the Town to participate in the proposed Federal Economic Stimulus Plan. It is likely that federal funds for water and sewer projects will be distributed through existing programs like the State Revolving Fund administered by the NHDES and existing federal and state agencies. Funding through the plan is expected to come in the form of a 75% grant, with the Town providing a match of 25%. The projects the Town has identified for participation in the stimulus plan are projects that will need to be completed within the next decade, and the Board is seeking authorization at this point in order to take advantage of federal funding should it become available. The Bullet Tank/ Cathedral Road/Prescott Road project will be undertaken whether or not it is approved for participation in the Stimulus Plan.

- The Cathedral Road water main replacement project addresses flow deficiencies in this pipe which affect fire flow characteristics throughout the distribution system. This project would also be eligible for typical SRF funding with probable 30% principal forgiveness. Funds for this project have already been appropriated from the water department retained earnings account. Passage of this article would allow the leveraging of these funds to complete additional water main replacement in the area (approximately 1700 lf on Prescott Rd.) through the Economic Stimulus Plan or the State Revolving Fund. If the water main replacement project is undertaken utilizing SRF funding the loan repayment would be made from the funds appropriated for this purpose, having no additional impact on the water rate.
- The extension of the water main to the Stone Arch Bridge TIFD will be undertaken at this time if the project is approved for federal funding. The project may be eligible for federal stimulus grant funds distributed through the EDA, USDA Rural Development or Community Development Block Grant and or SRF. The project will also be eligible for regular fund-

ing available through these same federal programs. This project will not proceed, at this time, unless a favorable grant package is obtained

Art. 4. To see if the Town will vote to raise and appropriate the sum of Three Million Four Hundred Thousand Dollars (\$3,400,000) for construction of a Wastewater Filtration Process, Pellet Boiler and Sewer System improvements (Inflow Infiltration Removal and Pump Station Rehabilitation) and to authorize the issuance of not more than Three Million Four Hundred Thousand Dollars (\$3,400,000) of bonds and notes in accordance with the provisions of the Municipal Finance Act (RSA 33 et. seq.), as amended, and authorize the Board of Selectmen to issue, negotiate, sell and deliver such bonds or notes, and to determine the rate of interest thereon and the maturity and other terms thereof, and to take any other action the Board deems appropriate to effectuate the sale and/or issuance of said bonds and to authorize the Selectmen to apply for, obtain and accept federal, state or other aid which may be available for said project and to comply with all laws applicable to this project; further without impairing the status of this bond as a general obligation bond of the Town, it is the intention of the Selectmen that the debt service on this bond will be paid 2/3 by Sewer User fees and 1/3 general tax revenue. Recommended by the Selectmen and Budget Committee. 2/3 Ballot Vote Required.

LAYMAN'S LANGUAGE: This article will allow the Town to participate in the proposed Federal Economic Stimulus Plan. It is likely that federal funds for water and wastewater projects will be distributed through existing programs like the SRF administered by the NHDES. Funding through the plan is expected to come in the form of a 75% grant, with the Town providing a match of 25%. The projects the Town has identified for participation in the stimulus plan are projects that will need to be completed within the next decade, and the Board is seeking authorization at this point in order to take advantage of federal grant funding should it become available. The projects will be undertaken only if they are approved for participation in the Stimulus Plan.

The projects include the construction of a filtration system to comply with anticipated phosphorus limit in the NPDES permit. This

filtration will enhance the overall quality of the wastewater effluent including but not limited to reducing the amount of phosphorus discharged to the environment benefiting the quality of water in the Contoocook River. This treatment process was removed from the previously approved wastewater treatment facility construction authorization due to financial concerns. The Town at the time was reminded that this process will likely be needed in the future. As the necessity of this treatment is likely, it is to the advantage of the town to seek stimulus funding for this project at a much higher grant level than currently available to the town. Additional work includes the installation of a wood boiler to heat the process building. This installation will reduce the town's reliance on fossil fuels. Work also includes the relining of sewer mains and rehabilitation of manholes to remove extraneous inflow and infiltration in the system, thereby reducing the amount of water that is treated at the facility and lowering the costs to operate the new facility. Additional work includes the rehabilitation of the 40 year old River Street pump station and the Nelson Circle pump station.

Art. 5. To see if the Town will vote to raise and appropriate the sum of One Million Two Hundred Thousand Dollars (\$1,200,000) for environmental assessment and commencement of preliminary design for road construction (Route 202 Bypass) and to authorize the issuance of not more than One Million Two Hundred Thousand Dollars (\$1,200,000) of bond and notes in accordance with the provisions of the Municipal Finance Act (RSA 33 et. seq.), as amended, and authorize the Selectmen to issue, negotiate sell and deliver such bonds or notes, and to determine the rate of interest thereon and the maturity and other terms thereof, and to take any other action the Board deems appropriate to effectuate the sale and/or issuance of said bonds and to authorize the Selectmen to apply for, obtain and accept federal, state or other aid which may be available for said project. This project is contingent upon the receipt of grant funding. Recommended by the Selectmen. 2/3 Ballot Vote Required.

LAYMAN'S LANGUAGE: This article will allow the Town to commence with the required environmental assessment and preliminary design to allow the project to proceed and obtain placement on the NHDOT Ten Year Transportation Improvement Plan

listing of highway projects. Once projects are included on the Ten Year Plan, funding then becomes possible through various sources. The Town will seek grant funding for this environmental assessment and preliminary design through the US Department of Commerce Economic Development Agency. The application is competitive with similar projects with possible 50% grant funding. Authorization to proceed with this assessment will allow the project to be competitive and receive a higher ranking than those projects without funding in place. Other possible grant mechanisms exist through Rural Development, Community Development Block Grant, which the Town will actively pursue. Net costs will be shared between the general fund and the Downtown TIF District. This project will not proceed unless a favorable grant package is obtained. Due to the current status of this project, economic stimulus funding is not likely. The Board of Selectman will be required to hold a public hearing on this project to accept grant funds and to proceed with this environmental assessment and preliminary design.

Art. 6. To see if the Town will vote to raise and appropriate the sum of One Hundred Thousand Dollars (\$100,000) for the purpose of acquiring a parcel of land (Map 239, Lot 139) consisting of approximately ½ acre, to improve Humiston Field, and to authorize the issuance of One Hundred Thousand Dollars (\$100,000) of bonds and notes in accordance with the provisions of the Municipal Finance Act (RSA 33 et. Seq.) as amended, and to authorize the Board of Selectmen to issue, negotiate, sell and deliver such bonds or notes, and to determine the rate of interest thereon and the maturity and other terms thereof, and to take any other action the Board deems appropriate to effectuate the sale and/or issuance of said bonds. Recommended by the Selectmen and Budget Committee. 2/3 Ballot Vote Required.

LAYMAN'S LANGUAGE: The Hunt property abuts Humiston Field. When the field was developed, it was configured in a way that creates a very short distance from home plate to the fence in right field. Past efforts included raising the fence to the maximum height of 10 feet. Mr. Hunt has graciously offered the property to the town at a very reasonable price. It is our intention to tear down the existing house to expand the field and, if at all possible,

save the garage for storage or other use. The acquisition of the parcel will allow re-configuration of the soccer fields and allow expanded use of the field, making it more of a multi use facility.

Art. 7. That all reports submitted by Town Officers be accepted as read and as printed in the Town Report.

LAYMAN'S LANGUAGE: The purpose of this article is to accept all reports as printed in the Town Report.

Art. 8. To see if the Town will vote to approve the cost items included in the collective bargaining agreement reached between the Town and the Public Works Union, AFSCME Local 2973 that calls for the following increase in salaries and benefits, this amount is included in Article 12. Recommended by the Selectmen and the Budget Committee.

Year	Estimated Increase in Cost Items
2009	\$12,140

LAYMAN'S LANGUAGE: This article allows for the continuation of the contract as agreed to by the Town and the Public Works union and the payment of the cost items included therein.

Art. 9. Shall the Town, if Article 8 is defeated, authorize the governing body to call one special meeting, at its option, to address Article 8 cost items only?

LAYMAN'S LANGUAGE: This article is a requirement to allow the Town to delegate the authority to the Selectmen to call one special Town Meeting to reconsider Article 8 should it fail. If Article 8 passes, then this article is passed over.

Art. 10. To see if the Town will vote to approve the cost items included in the collective bargaining agreement reached between the Town and the Police Union, AFSCME Local 3657, that calls for the following increase in salaries and benefits, this amount is included in Article 12. Recommended by the Selectmen and the Budget Committee.

Year	Estimated Increase in Cost Items
2009	\$37,983

LAYMAN'S LANGUAGE: This article allows for the continuation of the contract agreed to by the Town and the Police union and the payment of the cost items included therein.

Art. 11. Shall the Town, if Article 10 is defeated, authorize the governing body to call one special meeting, at its option, to address Article 10 cost items only?

LAYMAN'S LANGUAGE: This article is a requirement to allow the Town to delegate the authority to the Selectmen to call one special town meeting to reconsider Article 10 should it fail. If Article 10 passes, then this article is passed over.

Art. 12. To see if the Town will vote to raise and appropriate the sum of \$7,590,372 for general municipal operations. Recommended by the Selectmen and Budget Committee.

LAYMAN'S LANGUAGE: This is the article which provides the funds necessary to operate the Town on an annual basis. This includes all salaries, maintenance, supplies and programs which are funded and operated by the Town.

Art. 13. To see if the Town will vote to modify the income limit for elderly exemptions from property tax in the Town of Jaffrey, to a net annual income of not more than \$24,000 or, if married, a combined annual income of less than \$30,000. This change to the elderly exemption will take effect April 1, 2009.

LAYMAN'S LANGUAGE: This article will change the income limits for elderly property tax exemptions. The current income limits were adopted in 1998.

Art.14. To see if the Town will vote to raise and appropriate the sum of \$3,000 to be deposited into the Cemetery Trees Trust Fund established in 2007. Recommended by the Selectmen and Budget Committee.

LAYMAN'S LANGUAGE: The Cemetery Trust Fund was created in 2007; its purpose is to set aside funds for the removal of trees in the Town's cemeteries. Several large trees have been identified for removal as they pose a threat to historic gravestones. Removal costs will be very expensive and the fund has been established for these expenditures. A separate fund has been established to accept private donations and the private and public funds are maintained separately by the Trustees. The current balance of private funds is \$519.81 and public funds total \$8,103.70.

Art.15. To see if the Town will vote to raise and appropriate the sum of \$2,500 to be deposited into the Gravestone Restoration Trust Fund established in 2000. Recommended by the Selectmen and the Budget Committee.

LAYMAN'S LANGUAGE: The Gravestone Restoration Fund, created in 2000, is used to repair and maintain gravestones in Jaffrey's cemeteries that have been damaged or vandalized, specifically in those instances where no family member can be found to assume responsibility. Work is generally done in the Fall by a professional monument company. The current balance in the fund is \$2,356.02

Art.16. To see if the Town will vote to raise and appropriate the sum of \$3,000 to be deposited into the Meeting House Trust Fund established in 1991. Recommended by the Selectmen and Budget Committee.

LAYMAN'S LANGUAGE: The Meeting House Trust Fund was created in 1999 and is overseen by the Trustees of Trust Funds. Prior to last year's appropriation, funds had not been placed in the fund since 1999. The current balance is \$27,265.38.

Art. 17. To see if the Town will vote to accept the Stone Arch Bridge Tax Increment Finance District Financing Plan. Recommended by the Selectmen and the Budget Committee.

LAYMAN'S LANGUAGE: The Stone Arch Bridge TIFD encompasses all of the Industrial District which is bordered by Route

202 as well as lands to the north of 202 along Nutting Road and extending south toward Turnpike Road. Residential properties along Fitch, White and Cheshire Roads have been excluded from the tax increment assessment. The Stone Arch Bridge TIFD funds the bond payments for the intersection and bridge improvements from Route 202 onto Old Sharon Road providing adequate access to the District. The study evaluating possible alternatives for providing water and fire protection to the District was completed in the fall of 2008, and the EDC has recommended extension of the water main. Funds have been included in the TIFD budget to commence design work on the recommended alternative.

Art. 18. To see if the Town will vote to accept the Downtown Tax Increment Finance District Financing Plan. Recommended by the Selectmen and the Budget Committee.

LAYMAN'S LANGUAGE: The Downtown TIFD includes the Downtown District and the Main Street Program area. The TIFD supports TEAM Jaffrey, the bond for the Community Center Ballfield, pedestrian enhancements through sidewalk improvements, infrastructure and public facilities projects and analysis of traffic mitigation proposals. This year's plan also includes funding for repairs to the Main Street dam as well as funds for the demolition and removal of the Elite Laundry buildings and hazardous materials.

Art. 19. To see if the Town shall adopt the provisions of RSA 36-A:4a,I(b) to authorize the Conservation Commission to expend Conservation Fund funds for contributions to qualified organizations for the purchase of property interests or facilitating transactions related thereto, where the property interest is to be held by the qualified organization and the Town will retain no interest in the property. The Conservation Commission shall consult with the Board of Selectmen prior to initiating any action under the provisions of RSA 36-A:4-a,I(b). Recommended by the Selectmen and the Conservation Commission.

LAYMAN'S LANGUAGE: This article will allow the Conservation Commission to have the ability to support land protection

by giving money from the Conservation Fund to qualified organizations (such as a land trust) without taking a property interest in the property that is to be protected. Caring for conservation land entails costs in money, time and responsibility and there are instances where partnering with another organization may be the most efficient use of conservation funds.

Art. 20. To see if the Town shall vote to adopt the provisions of RSA 36-A:4-a, I(a) to authorize the Conservation Commission to expend Conservation Fund funds to purchase interests in land outside the boundaries of our municipality, subject to the approval of the governing body. Recommended by the Selectmen and the Conservation Commission.

> LAYMAN'S LANGUAGE: This article will allow the Conservation Commission to have the ability to expend Conservation Fund money on projects that occur outside the municipal boundaries of Jaffrey. Important natural resources like drinking water supplies, aquifers, wildlife corridors etc. often cross Town boundaries. This article would allow communities to work together to protect the whole natural resource. Expenditures require the approval of the governing body.

Art. 21. To see if the Town will vote to establish a Land Acquisition Capital Reserve Fund under the provisions of RSA 35:1 as part of the Town's Capital Improvement Program for the purpose of acquiring or assisting in the acquiring of land and conservation easements to conserve strategic open space for the Town of Jaffrey in order to stabilize tax base and help maintain scenic views, wildlife habitat and water quality. Recommended by the Selectmen and Conservation Commission.

LAYMAN'S LANGUAGE: A Capital Reserve Fund is like a savings account for future expenditures. By putting a portion of anticipated costs aside on a regular basis, a big jump in the tax rate or the need to borrow can be avoided. In the past purchase of land and easements were made out of the Conservation Fund, which is now depleted for that use. The recent completion of a Natural Resources Inventory will enable the Town to prioritize lands for protection.

Art. 22. To see if the Town will vote to raise and appropriate \$5,000 to be placed in the new Land Acquisition Capital Reserve Fund. Recommended by the Selectmen, Conservation Committee and Budget Committee.

LAYMAN'S LANGUAGE: This article will place \$5,000 into the Land Acquisition Capital Reserve Fund created by Article 21. If Article 21 fails then this article is passed over.

Art. 23. To see if the Town will vote to raise and appropriate the sum of \$16,000 to support the Jaffrey-Rindge Memorial Ambulance for the ensuing year. Submitted by Petition. Recommended by the Selectmen and the Budget Committee.

LAYMAN'S LANGUAGE: The Jaffrey – Rindge Memorial Ambulance has submitted this request which is \$2,000 less than last year.

Art. 24. To see if the Town will vote to raise and appropriate the sum of \$7,000 for the support of the Monadnock Community Early Learning Center, a non-profit agency, or take any other action relating thereto. Submitted by Petition. Recommended by the Selectmen and the Budget Committee.

LAYMAN'S LANGUAGE: This is a petition article that we receive annually and provides a community benefit to the residents of Jaffrey and the region.

Art. 25. To see if the Town will vote to raise and appropriate the sum of \$7,163 for Monadnock Family Services, or take any other action relating thereto. Submitted by Petition. Recommended by the Selectmen and the Budget Committee.

LAYMAN'S LANGUAGE: This is a petition article that we receive annually and provides a community benefit to the residents of Jaffrey and the region.

Art. 26. To see if the Town will vote to raise and appropriate the sum of \$17,000 to support HCS – Home Healthcare, Hospice and Community Services to support the continuance of visiting nursing services being pro-

vided to the residents of Jaffrey. Submitted by Petition. Recommended by the Selectmen and the Budget Committee.

LAYMAN'S LANGUAGE: This is a petition article that we receive annually and provides a community benefit to the residents of Jaffrey and the region.

Art. 27. To see if the Town will vote to raise and appropriate the sum of \$6,000 to help support the work of The Community Kitchen, Inc. in Keene, NH. Submitted by Petition. Recommended by the Selectmen and the Budget Committee.

LAYMAN'S LANGUAGE: This is a petition article that we receive annually and provides a community benefit to the residents of Jaffrey and the region.

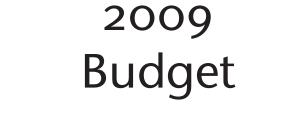
Art. 28. To see if the Town will vote to raise and appropriate the sum of \$3,800 to Southwestern Community Services, Inc., a private non-profit, multi-service, anti-poverty agency. Submitted by Petition. Recommended by the Selectmen and the Budget Committee.

LAYMAN'S LANGUAGE: This is a petition article that we receive annually and provides a community benefit to the residents of Jaffrey and the region.

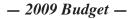
Art. 29. To see if the Town will vote to raise and appropriate the sum of \$5,000 to the Park Theatre in Jaffrey, New Hampshire to demonstrate the Town's commitment to the restoration and re-opening of the Theatre for the benefit of its residents, businesses, schools and visitors and the greater Monadnock region beyond. Submitted by Petition. Recommended by the Selectmen and the Budget Committee

LAYMAN'S LANGUAGE: This is a new petition article that would demonstrate the Town's commitment to the restoration of the Park Theatre providing a community benefit to the residents of Jaffrey and the region.

Art. 30. To take up any other business which may come legally before this meeting.







MS-7

BUDGET OF THE TOWN/CITY

OF: JAFFREY, NEW HAMPSHIRE

BUDGET FORM FOR TOWNS WHICH HAVE ADOPTED THE PROVISION OF RSA 32:14 THROUGH 32:24

Appropriations and Estimates of Revenue for the Ensuing Year January 1, 2009 to December 31, 2009

or Fiscal Year From ____

_____ to ___

IMPORTANT:

Please read RSA 32:5 applicable to all municipalities.

 Use this form to list the entire budget in the appropriate recommended and not recommended area. This means the operating budget and all special and individual warrant articles must be posted.

2. Hold at least one public hearing on this budget.

3. When completed, a copy of the budget must be posted with the warrant. Another copy must be placed on file with the Town Clerk, and a copy sent to the Department of Revenue Administration at the above address.

This is to certify that this budget was posted with the warrant on the (date)

BUDGET COMMITTEE

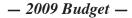
Please sign in ink.

THIS BUDGET SHALL BE POSTED WITH THE TOWN WARRANT



NH DEPARTMENT OF REVENUE ADMINISTRATION MUNICIPAL FINANCE BUREAU P.O. BOX 487, CONCORD, NH 03302-0487 (603) 271-3397

Page 1



BUDGET COMMITTEE SUPPLEMENTAL SCHEDULE

(For Calculation 10% Maximum Increase)

(RSA 32:18, 19, 32:21)

VERSION #3: Use if you have Collective Barga	ining Cost Items & RSA	32:31 Water Costs	
LOCAL GOVERNMENT UNIT:	JAFFREY	FISCAL YEAR END	FY 2009
	Col. A		
	RECOMMENDED		
	AMOUNT		
1. Total RECOMMENDED by Budget Comm.			
(See Posted Budget MS7, 27, or 37)	15,227,835		
LESS EXCLUSION:			
2. Principal: Long-Term Bonds & Notes	582,882		
3. Interest : Long-Term Bonds & Notes	264,346		
4. Capital Outlays Funded from Long-Term	7,562,000		
Bonds & Notes per RSA 33:8 & 33:7-b	-		
5. Mandatory Assessment	-		
6. Total exclusions (sum of row 2 - 5)	(8,409,228)		
7. Amount recommended less recommended			
exclusion amounts (line 1 less line 6)	6,818,607		
8. Line 7 times 10%	681,861		
9. Maximum allowable appropriations prior to	15,909,696		Col. C
vote (line 1+8)		Col. B	(Col. B - A)
10. Collective Bargaining Cost Items, RSA	Cost items recommended	Cost items voted	Amt. Voted above
32:19 & 273-A:1, IV (Complete Col. A prior to			recommended
meeting & Col. B and Col. C at meeting)	50,123		-
11. Mandatory Water & Waste Treatment	Amount recommended	Amount voted	Amt. Voted above
Facilities (RSA 32:21). (Complete Col. A prior			
to meeting & Col. B and Col. C at meeting)	-		-

MAXIMUM ALLOWABLE APPRORIATIONS VOTED At meeting, add Line 9 + Column C. <u>\$</u>

15,909,696

Line 8 plus any not recommended RSA 32:21 appropriations or collective bargaining cost items or increases to cost items voted is the maximum allowable increase to budget committee's recommended budget. Please enter this amount on the bottom of the posted budget form, MS7, 27, or 37.

Please attach a copy of this completed supplmental schedule to the back of the budget form.

MS-7	Budget-Town/City of Town of JAFFREY	Lown of J	AFFREY	<u>FY 2009</u>				
1	2	3	4	5	6	7	8	9
	PURPOSE OF APPROPRIATIONS	Warr.	A ppropriations Prior Year As	Actual Expenditures	SELECTMEN'S APPRORIATIONS ENSUING FISCAL YEAR	DRIATIONS L YEAR	BUD COMM'S APPROPRATIONS ENSUING FISCAL YEAR	PRATIONS L YEAR
ACCT#	(RSA 32:3, y)	Art.#	Approved by DRA	Prior Year	Recommended	Not Recommended	Recommended	Not Recommended
	GENERAL GOVERNMENT		XXXXXXXXX	XXXXXXXXX	XXXXXXXXX	XXXXXXXXX	XXXXXXXXX	XXXXXXXXX
4130-4139	Executive	12	243,659	246,125	253,792	(4,950)	253,792	
4140-4149	Election, Reg. & Vital Statistics	12	83,640	92,647	81,673	(4,615)	81,773	100
4150-4151	Financial Administration	12	156,522	165,886	171,972	1,401	171,972	
4152	Revaluation of Property	12	29,509	24,274	29,353	(1,500)	29,353	
4153	Legal Expense	12	89,000	64,496	85,000	(4,000)	85,000	
4155-4159	4155-4159 Personnel Administration						-	
4191-4193	4191-4193 Planning & Zoning	12	65,967	42,477	69,472	(12,422)	69,472	
4194	General Government Buildings	12	42,776	24,858	45,192	100	45,192	
4195	Cemeteries	12	26,025	23,870	24,671	(3,905)	24,671	
4196	Insurance		43,972	41,862	38,830	(5,142)	38,830	
4197	Advertising & Regional Assoc.				-		-	
4199	Other:							
	PUBLIC SAFETY		XXXXXXXXX	XXXXXXXXX	XXXXXXXXX	XXXXXXXXX	XXXXXXXXX	XXXXXXXXX
4210-4214 Police	Police	12	1,168,701	1,056,010	1,204,031	(30,035)	1,204,031	
4215-4219	4215-4219 Ambulance						-	
4220-4229 Fire	Fire	12	266,467	278,572	298,601	(1,455)	287,854	(10,747)
4240-4249	4240-4249 Building Inspection	12	55,145	63,330	64,389	(200)	64,389	
4290-4298	4290-4298 Emergency Management	12	951	45	951		951	
4299	Other: Prosecution	12	154,531	148,394	156,752	30	156,752	
	AIRPORT/AVIATION CENTER		XXXXXXXXX	XXXXXXXXX	XXXXXXXXX	XXXXXXXXX	XXXXXXXXX	XXXXXXXXX
4301-4309	Airport Operations							
	HIGHWAYS & STREETS		XXXXXXXXX	XXXXXXXXX	XXXXXXXXX	XXXXXXXXX	XXXXXXXXX	XXXXXXXXX
4312	Administration	12	645,669	645,049	658,100	(150)	658,100	
4312	Highways & Streets	12	251,402	363,313	307,153	(76, 749)	307,153	
4313	Bridges	12	6,501	1,900	2,501		2,501	

— 2009 Budget —

MS-7	Budget-Town/City of Town of JAFFREY	Town of J	AFFREY	FY 2009				
1	2	3	4	5	9	7	8	9
	PURPOSE OF APPROPRIATIONS	Warr	Appropriations Prior Year As	Actual Expenditures	SELECTMEN'S APPRORIATIONS ENSUING FISCAL YEAR	DRIATIONS L YEAR	BUD COMM'S APPROPRATIONS ENSUING FISCAL YEAR	PRATIONS AL YEAR
ACCT#	(RSA 32:3, v)	Art.#	Approved by DRA	Prior Year	Recommended	Not Recommended	Recommended	Not Recommended
	HIGHWAYS & STREETS cont.		XXXXXXXXX	XXXXXXXXX	XXXXXXXXX	XXXXXXXXX	XXXXXXXXX	XXXXXXXXX
4316	Street Lighting	12	45,000	46,825	45,000	(2,250)	40,000	(5,000)
4317-4319	4317-4319 Other: Parks & Commons	12	23,251	26,249	23,801	(4,000)	23,801	
	SANITATION							
4321	Administration	12	168,159	170,019	171,375		171,375	
4323	Solid Waste Collection						-	
4324	Solid Waste Disposal	12	232,251	216,834	227,901		227,901	
4325	Solid Waste Clean-up						-	
4326-4329	4326-4329 Sewage Coll. & Disposal & Other	12	882,921	671,037	1,371,149	(2,639)	1,371,149	
IAW	WATER DISTRIBUTION & TREATMENT		XXXXXXXXX	XXXXXXXXX	XXXXXXXXX	XXXXXXXXX	XXXXXXXXX	XXXXXXXXX
4331	Administration	12	716,028	736,597	801,649	2,667	801,649	
4332	Water Service	12	213,425	186,666	211,675		211,675	
4335-4339	4335-4339 Water Treatment, Conserv., & Other							
	ELECTRIC		XXXXXXXXX	XXXXXXXXX	XXXXXXXXX	XXXXXXXXX	XXXXXXXXX	XXXXXXXXX
4351-4352	4351-4352 Admin. & Generation		-	-				
4353	Purchase Costs		-	-			-	
4354	Electric Equipment Maintenance							
4359	Other Electric Costs							
	HEALTH & WELFARE		XXXXXXXXX	XXXXXXXXX	XXXXXXXXXX	XXXXXXXXX	XXXXXXXXX	XXXXXXXXX
4412	Administration	12	6,650	1,753	4,652	(2,000)	4,652	
4414	Pest Control	12	700	-	700		002	
4415-4419	4415-4419 Health Agencies & Hosp. & Other	23-28	57,963	57,963	56,963		56,963	
4441-4442	4441-4442 Administration & Direct Assistance	12	199,731	149,692	181,304	(20, 475)	181,304	
4444	Intergovernmental Welfare Payments							
4445-4449	4445-4449 Vendor Payments & Other							

60

Page 4

- 2009 Budget -

Budget-Town/City of Town of JAFFREY 2 3 4 Appropr PURPOSE OF APPROPRIATIONS Warr. Prior YV (RSA 32:3, v) Art. # Approved
12
12
12.29
12
12
12
12
12
12, 6
12
12,4
12, 3, 5

- 2009 Budget -

Page 5

MS-7	Budget-Town/City of <u>Town of JAFFREY</u>	of Town of J	AFFREY	FY 2009				
1	2	3	4	5	9	7	8	1
ACCT#	PURPOSE OF APPROPRIATIONS (RSA 32:3, v)	Warr. Art. #	Appropriations Prior Year As Approved by DRA	Actual Expenditures Prior Year	SELECTMEN'S APPRORIATIONS ENSUING FISCALYEAR Recommended Not Recon	ORIATIONS L YEAR Not Recommended	BUD COMM'S APPROPRATI ENSUING FISCALYE/ Recommended Not	LATI VEZ Not
0	OPERATING TRANSFERS OUT cont.		XXXXXXXXXX	XXXXXXXXXX	XXXXXXXXX	XXXXXXXXXX	XXXXXXXXX	8
	Electric -							
	Airport -							
4915	To Capital Reserve Fund	22	45,000	45,000	5,000		5,000	
4916	To Exp. Trust Fund - except #4917	14, 15, 16	8,500	8,500	8,500		8,500	
4917	To Health Maint. Trust Funds						•	
4918	To Nonexpendable Trust Funds							
4919	To Agency Funds							
	SUBTOTAL 1		7,467,177	6,990,289	15,243,482	(171,478)	15,227,835	
		Operating Budget <i>§</i>	\$ 6,975,714.00		\$ 7,606,019.00		\$ 7,590,372.00	1
If you have a lii	If you have a line item of appropriations from more than one warrant article, please use the space below to identify the make-up of the line total for the ensuing year.	rant article, please u	ise the space below to iden	tify the make-up of the li	ne total for the ensuing ye	ar.		

 Account #
 Warr. Art. #
 Amount

 4415-4419
 23 thru 28
 56.963

 4589
 29
 5.000

 4501
 6
 100,000

 4903
 4
 3,400,000

 4915
 22
 6,000

 4915
 22
 6,000

 4916
 14,15,16
 8,500

 4916
 14,15,16
 8,500

Page 6

- 2009 Budget -

Budget - Town of JAFFREY MS-7

FY 2009

**** SPECIAL WARRANT ARTICLES ****

Special warrant articles are defined in RSA 32:3,VL as appropriations 1) in petitioned warrant articles; 2) appropriations raised by bonds or notes; 3) appropriations to a separate fund created pursuant to law, such as capital reserve funds or trust funds; or 4) an appropriation desgnated on the warrant as a special warrant article or as a nonlapsing or nontransferable article.

1	2	3	4	5	6	7	8	9
			Appropriations	Actual	SELECTMEN'S APPRORIATIONS	IATIONS	BUD COMM'S APPROPRATIONS	PRATIONS
ACCT.	PURPOSE OF APPROPRIATIONS (RSA 32:3.V)	WARR. ART.#	Prior Year As Approved by DRA	Expenditures Prior Year	ENSUING FISCALYEAR Recommended Not	YEAR Not Recommended	ENSUING FISCALYEAR Recommended Not R	LYEAR Not Recommended
4215	Ambulance	23	18,000	18,000	16.000		16.000	
4415	Monadnock Early Learning Center	24	7,000	7,000	7,000		7,000	
4415	Monadnock Family Services	25	7,163	7,163	7,163	•	7,163	
4415	Home Health Care & Community Svcs	26	17,000	17,000	17,000	•	17,000	
4415	The Community Kitchen	27	5,000	5,000	6,000	•	6,000	
4415	Southwest Community Services	28	3,800	3,800	3,800	•	3,800	
4589	(Other Cult&Rec) Park Theatre Restore	29		-	5,000		5,000	
4901	Land - Humiston Field	9	70,000	70,000	100,000		1 00,000	
4901	Land - Conservation		160,000	158,985		•		
4902	MV&E - DPW and Fire		150,000	149,420		•		
4903	Wastewater Filtration Constuction	4	•	•	3,400,000	•	3,400,000	
4909	Route 202 Bypass-Engineering	5	•	•	1,200,000	•	1,200,000	
4909	Water Main Replacement/Extension	3		-	2,862,000		2,862,000	
4915	C.R Land Acquisition	22			5,000	•	5,000	
4915	C.R Property Revaluation		45,000	45,000		•		
4916	T.F Cemetery Trees	14	3,000	3,000	3,000		3,000	
4916	T.F Gravestone Restoration	15	2,500	2,500	2,500		2,500	
4916	T.F Meeting House L/T Maintenance	16	3,000	3,000	3,000		3,000	
	SUBTOTAL 2 RECOMMENDED		\$ 491,463.00 \$	\$ 489,868.00	\$ 7,637,463.00	' \$	\$ 7,637,463.00	۰ ج
					77.00			
			"" INDIVIDUAL WAKKANI AKHICLES	AKKANI AKLIUL	E.S			
"Individu	"Individual" warrant articles are not necessarily the same as "special warrant articles". An example of an individual warrant article might be negotiated cost	me as "spe	ecial warrant articles"	. An example of ar	n individual warrant art	icle might be negotia	ated cost	

items for labor agreements or items of a one time nature you wish to address individually.

1	2	3	4	5	6	7	8	9
ACCT.	PURPOSE OF A PPROPRIATIONS	WARR. ART#	Appropriations Prior Year As	Actual Expenditures	SELECTMEN'S APPRORIATIONS ENSUING FISCAL YEAR	RIATIONS VEAR	BUD COMM'S APPROPRATIONS ENSUING FISCAL YEAR	DPRATIONS AL YEAR
	(RSA 32:3,V)		Approved by DRA	Prior Year	Recommended	Recommended Not Recommended	Recommended	Recommended Not Recommended
4210	Union Labor Costs - Police	10	Included in W. A. #12		37,983		37,983	
4312	Union Labor Costs - Dept Public Works	8	Included in W. A. #12		12,140		12,140	

÷; 50,123

> ¢, 1

ŝ 50,123

÷;

SUBTOTAL 3 RECOMMENDED

- 2009 Budget -

63

- 2009 Budget -

MS-7 Budget - Town of JAFFREY FY 2009

1	2	3	4	5	6
ACCT#	SOURCE OF REVENUE	WARR. ART.#	ESTIMATED REVENUES PRIOR YEAR	ACTUAL REVENUES PRIOR YEAR	ESTIMATED REVENUES ENSUING YEAR
	TAXES		XXXXXXXXXXXX	XXXXXXXXXXXX	XXXXXXXXXXXX
3120	Land Use Change Taxes	11	25,000	22,244	22,000
3180	Resident Taxes		-	-	-
3185	Timber Taxes	11	10,000	8,378	8,300
3186	Payment in Lieu of Taxes	11	7,400	7,400	7,400
3187	Gravel Excavation Tax	11	2,000	2,277	2,200
3189	Other: Boat Taxes, Residual TIFDS	11	43,161	43,161	103,250
3190	Interest & Penalties on Deling. Taxes	11	45,000	77,053	50,000
	LICENSES, PERMITS & FEES		XXXXXXXXXXXX	XXXXXXXXXXXX	XXXXXXXXXXXX
3210	Business Licenses & Permits	11	1,260	1,840	1,500
3220	Motor Vehicle Permit Fees	11	785,000	759,764	755,000
3230	Building Permits	11	10,000	18,810	10,000
3290	Other Licenses, Permits & Fees	11	40,000	42,431	40,000
3311-3319	9 FROM FEDERAL GOVERNMENT			-	
	FROM STATE		XXXXXXXXXXXX	XXXXXXXXXXX	XXXXXXXXXXXX
3351	Shared Revenues		64,169	64,169	63,000
3352	Meals & Rooms Tax Distribution		255,837	255,837	240,000
3353	Highway Block Grant	11	142,118	141,629	137,000
3354	Water Pollution Grant: GF & SWR	11	65,588	65,588	64,055
3355	Housing & Community Development		-		
3356	State & Federal Forest Land Reimburse	11	425	425	400
3357	Water Grant		-		
3359	Other (Landfill/Witness Fees/Misc)	11	14,183	16,552	15,000
3379	FM OTHER GOVTS: Reg. Prosecutor	11	61,812	59,358	62,700
	CHARGES FOR SERVICES				
3401-3400	6 Income from Departments	11	91,200	100,373	95,000
3409	Other Charges		-	-	-
	MISCELLANEOUS REVENUES		XXXXXXXXXXXX	XXXXXXXXXXX	XXXXXXXXXXXX
3501	Sale of Municipal Property		8,000	8,055	-
3501 3502	Sale of Municipal Property Interest on Investments	11	8,000	8,055 54,371	20,000
3502		11 11		.,	
3502 3503-3509	Interest on Investments	11	20,000	54,371	20,000
3502 3503-3509	Interest on Investments 9 Other: Rents, Fines, Ins., Misc Rev	11	20,000 6,450	54,371 11,558	20,000 8,000

*3912 SR-Rec, Impact Fees, Downtown TIFD \$75,350 \$0 \$0

- 2009 Budget -

MS-7 Budget - Town of JAFFREY FY 2009

1	2	3	4	5	6
ACCT#	SOURCE OF REVENUE	WARR. ART.#	ESTIMATED REVENUES PRIOR YEAR	ACTUAL REVENUES PRIOR YEAR	ESTIMATED REVENUES ENSUING YEAR
INT	FERFUND OPERATING TRANSFERS IN	Cont.	XXXXXXXXXXXX	XXXXXXXXXXXX	XXXXXXXXXXXX
3914	From Enterprise Funds				
	Sewer - (Offset) SPECIAL REV.	11	838,999	812,278	1,328,255
	Water - (Offset)	11	929,453	774,196	1,013,324
	Electric - (Offset)		-	<u> </u>	
	Airport - (Offset)		-		
3915	From Capital Reserve Funds		45,000	45,000	
*3916	From Trust & Agency Funds (see below)	11	70,500	47,443	67,000
3917	From Conservation Funds	11	160,000	160,000	-
	OTHER FINANCING SOURCES	-	XXXXXXXXXXX	XXXXXXXXXXX	XXXXXXXXXXXX
3934	Proc. From Long Term Bonds & Notes	3,4,5,6	-	-	7,562,000
	Amts VOTED from F/B ("Surplus")		-	-	
	Fund Balance ("Surplus") to Reduce Taxes		-	-	
	TOTAL ESTIMATED REVENUE & CR	EDITS	3,908,931	3,766,566	11,750,734
*3916	#4195 (Cem) #4321 (Rcy) #4442 (Wlf) #4550 (Lib) \$12k \$15k \$15k \$25k				

	** BU	DGET SUMMARY **		
		PRIOR YEAR ADOPTED BUDGET	SELECTMEN'S Recommended Budget	BUDGET COMMITTEE Recommended Budget
SUBTOTAL	Appropriations Recommended (from page 6)	6,975,714	7,606,019	7,590,372
SUBTOTAL 2	2 Special Warrant Articles Recommended (page 7)	491,463	7,637,463	7,637,463
SUBTOTAL 3	3 "Individual" Warrant Articles Recommended (7)	-	-	-
TOTAL Appr	opriations Recommended	7,467,177	15,243,482	15,227,835
Less: Amoun	t of Estimated Revenues & Credits (from above)	(3,908,931) (11,750,734)	(11,750,734)
Estimated An	nount of Taxes to be Raised	\$ 3,558,246	\$ 3,492,748	\$ 3,477,101

Maximum Allowable Increase to Budget Committee's Recommended Budget per RSA 32:18: (See Supplemental Schedule With 10% Calculation)

\$ 15,909,696

Indefinite Delegation of Authority



- Indefinite Delegation of Authority -

Prior to 1999, a number of articles appeared on the Town Warrant each year delegating specific powers to the Board of Selectmen and the Library Trustees. These articles are usually referred to as "boilerplate articles." During the 1999 annual meeting, Jaffrey's citizens voted (Articles 32-38) to "authorize indefinitely, until specific recision of such authority" the Selectmen and the Library Trustees to undertake various actions and, therefore, to no longer include these articles on future Town Meeting Warrants. The Town of Jaffrey now has seven such warrant articles, which are listed below for your reference:

1) ACCEPTANCE OF GRANTS

Shall the Town accept the provisions of New Hampshire *Revised Statutes Annotated (RSA) 31:95-b*, providing that any town, during an annual meeting, may adopt an article authorizing indefinitely, until specific recision of such authority, the Selectmen to apply for, accept, and expend without further action by the Town Meeting, unanticipated money from federal, state, or other governmental agencies or a private source that becomes available during the year?

2) ACCEPTANCE OF GRANTS BY LIBRARIES

Shall the Town accept the provisions of NH *RSA 202-A:4-c*, providing that any town, during an annual meeting, may adopt an article authorizing indefinitely, until specific recision of such authority, the Library Trustees to apply for, accept, and expend without further action by the Town Meeting, unanticipated money from a federal, state, or other governmental unit or a private source that becomes available during the year?

3) TAX ANTICIPATION NOTES

Shall the Town accept the provisions of NH *RSA 33:7*, providing that any town, during an annual meeting, may adopt an article authorizing indefinitely, until specific recision of such authority, the Selectmen to issue tax anticipation notes?

4) ACCEPTANCE OF GIFTS, LEGACIES, AND DEVISES

Shall the Town accept the provisions of NH *RSA 31:19*, providing that any town, during an annual meeting, may adopt an article authorizing indefinitely, until specific recision of such authority, the Selectmen to

- Indefinite Delegation of Authority -

accept on behalf of the Town gifts, legacies, and devises made to the Town in trust for any public purpose, as permitted by this statute?

5) ACCEPTANCE OF GIFTS OF PERSONAL PROPERTY

Shall the Town adopt the provisions of NH *RSA 31:95-e*, providing that any town, during an annual meeting, may adopt an article authorizing indefinitely, until specific recision of such authority, the Selectmen to accept gifts of personal property that may be offered to the Town for any public purpose? The Selectmen must hold a public hearing before accepting such a gift, and the acceptance shall not bind the Town to raise, appropriate, or expend any public funds for the operation, maintenance, repair, or replacement of such equipment.

6) ACCEPTANCE OF GIFTS OF PERSONAL PROPERTY BY LIBRARIES

Shall the Town adopt the provisions of NH *RSA 202-A:4-d*, providing that any town, during an annual meeting, may adopt an article authorizing indefinitely, until specific recision of such authority, the Library Trustees to accept gifts of personal property that may be offered to the Library for any purpose; provided, however, that no acceptance of personal property by the Library Trustees shall be deemed to bind the Town or the Library Trustees to raise, appropriate, or expend any public funds for the operation, maintenance, repair, or replacement of such personal property?

7) TRANSFER OF TAX LIENS AND SALE OF TAX DEED PROPERTY

Shall the Town adopt the provisions of NH *RSA* 80:80, providing that any town, during an annual meeting, may adopt an article authorizing indefinitely, until specific recision of such authority, the Selectmen to dispose of property acquired by Tax Deed by either conveying said property back to its original owner(s) for consideration equal to all associated unpaid property taxes, interest, and expenses, or to sell said property at public auction, or to otherwise dispose of property as justice may require?

Financial Reports



Vachon, Clukay & Co., PC

Certified Public Accountants

45 Market Street Manchester, New Hampshire 03101 (603) 622-7070 FAX: 622-1452

INDEPENDENT AUDITOR'S REPORT

To the Board of Selectmen Town of Jaffrey, New Hampshire

We have audited the accompanying financial statements of the governmental activities, businesstype activities, each major fund, and the aggregate remaining fund information of the Town of Jaffrey, New Hampshire as of and for the year ended December 31, 2007, which collectively comprise the Town's basic financial statements as listed in the table of contents. These financial statements are the responsibility of the Town's management. Our responsibility is to express opinions on these financial statements based on our audit.

We conducted our audit in accordance with auditing standards generally accepted in the United States of America and the standards applicable to financial audits contained in *Government Auditing Standards* issued by the Comptroller General of the United States. Those standards require that we plan and perform the audit to obtain reasonable assurance about whether the financial statements are free of material misstatement. An audit includes examining, on a test basis, evidence supporting the amounts and disclosures in the financial statements. An audit also includes assessing the accounting principles used and the significant estimates made by management, as well as evaluating the overall financial statement presentation. We believe that our audit provides a reasonable basis for our opinions.

In our opinion, the financial statements referred to above present fairly, in all material respects, the respective financial position of the governmental activities, business-type activities, each major fund, and the aggregate remaining fund information of the Town of Jaffrey, New Hampshire, as of December 31, 2007, and the respective changes in financial position and cash flows, where applicable, thereof for the year then ended in conformity with accounting principles generally accepted in the United States of America.

In accordance with Government Auditing Standards, we have also issued our report dated June 13, 2008, on our consideration of the Town of Jaffrey, New Hampshire's internal control over financial reporting and on our tests of its compliance with certain provisions of laws, regulations, contracts, and grant agreements and other matters. The purpose of that report is to describe the scope of our testing of internal control over financial reporting and compliance and the results of that testing and not to provide an opinion on the internal control over financial reporting or on compliance. That report is an integral part of an audit performed in accordance with Government Auditing Standards and should be considered in conjunction with this report in considering the results of our audit.

The management's discussion and analysis and budgetary comparison information on pages i-v and 28-29, respectively, are not a required part of the basic financial statements but are supplementary information required by accounting principles generally accepted in the United States of America. We

have applied certain limited procedures, which consisted principally of inquiries of management regarding the methods of measurement and presentation of the required supplementary information. However, we did not audit the information and express no opinion on it.

Our audit was conducted for the purpose of forming opinions on the financial statements that collectively comprise the Town of Jaffrey, New Hampshire's basic financial statements. The accompanying schedule of expenditures of federal awards is presented for purposes of additional analysis as required by U.S. Office of Management and Budget Circular A-133, *Audits of States, Local Governments, and Non-Profit Organizations*, and is not a required part of the basic financial statements. The schedule of expenditures of federal awards. The schedule of expenditures of federal awards, the combining nonmajor fund financial statements. The schedule of expenditures of federal awards, the combining nonmajor fund financial statements and the combining statement of fiduciary net assets have been subjected to the auditing procedures applied in the audit of the basic financial statements and, in our opinion, are fairly stated in all material respects in relation to the basic financial statements taken as a whole.

Nachon, Chilay + lo, PC

June 13, 2008

EXHIBIT A TOWN OF JAFFREY, NEW HAMPSHIRE Statement of Net Assets December 31, 2007

	Governmental <u>Activities</u>	Business-type Activities	Total
ASSETS			
Current Assets:			
Cash and cash equivalents	\$ 3,023,221		\$ 3,023,221
Investments	2,848,984		2,848,984
Taxes receivable, net	840,270		840,270
Accounts receivable, net	260,686	\$ 205,757	466,443
Due from other governments	2,453,470	753,703	3,207,173
Prepaid expenses	35,405		35,405
Internal balance	(420,881)	420,881	-
Total Current Assets	9,041,155	1,380,341	10,421,496
			<u></u>
Noncurrent Assets:			
Tax deeded property	125,068		125,068
Capital assets:			
Non-depreciable capital assets	6,287,803	1,020,525	7,308,328
Depreciable capital assets, net	9,034,577	4,329,698	13,364,275
Total Noncurrent Assets	15,447,448	5,350,223	20,797,671
Total Assets	\$ 24,488,603	\$ 6,730,564	\$ 31,219,167
LIABILITIES			
Current Liabilities:			
Accounts payable	\$ 870,153	\$ 17,077	\$ 887,230
Accrued expenses	166,868	54,406	221,274
Retainage payable	371,359	12,697	384,056
Deferred revenue	45,301	452	45,753
Deferred bond premium	10,625	452	10,625
Due to other governments	2,464,081		2,464,081
Deposits	12,444		12,444
Total Current Liabilities	3,940,831	84,632	4,025,463
Noncurrent Liabilities:			
Due within one year	337,087	270,582	607,669
Due in more than one year	8,894,561	3,477,036	12,371,597
Total Noncurrent Liabilities	9,231,648	3,747,618	12,979,266
Total Liabilities	13,172,479	3,832,250	17,004,729
NET ASSETS			
Invested in capital assets, net of related debt	7,451,066	1,602,605	9,053,671
Restricted	1,460,364	1,002,005	1,460,364
Unrestricted	2,404,694	1,295,709	3,700,403
Total Net Assets	11,316,124	2,898,314	14,214,438
Total Liabilities and Net Assets	\$ 24,488,603	\$ 6,730,564	\$ 31,219,167
Total Liddinities and Net Assets	φ 24,400,003	φ 0,750,304	φ 51,219,107

See accompanying notes to the basic financial statements

Exhibit B Town of Jaffrey, New Hampshire Statement of Activities, For the Year Ended Deember 31, 2007

e and ets	Total	<pre>\$ (717,619) (1,498,929) (1,094,678) (253,454) (547,486) (183,386) (183,386) (470,274) (151,410) (151,410) (4,917,236)</pre>	$\frac{(129,037)}{(129,037)}$	4,029,448 872,096 111,015 241,851 241,851 305,917 169,681 93,533 32,339 33,533 32,339 33,533 34,5333 34,53333 34,53333 34,53333 34,53333 34,53333 34,53333 34,53333 34,53333 34,53333 34,53333 34,53333 34,533333 34,533333 34,533333 34,5333333 34,5333333 35,5333333 35,5333333 35,53333333 35,53333333 35,53333333 35,533333333
Net (Expense) Revenue and Changes in Net Assets	Business-type <u>Activities</u>		$\frac{(129,037)}{(129,037)}$	2,037 697,591 699,628 570,591 2,327,723 <u>5,058,314</u>
Net (Cł	Governmental <u>Activities</u>	\$ (717,619) (1,498,929) (1,094,678) (1,094,678) (253,454) (347,486) (183,386) (183,386) (183,386) (183,386) (183,386) (183,386) (183,386) (183,386) (181,286) (181,286) (181,286) (181,286) (181,286) (181,286) (181,286) (181,286) (181,286) (181,286) (181,286) (181,286) (181,286) (181,286) (181,286) (181,286) (181,286) (181,286) (181,286) (191,286	- - (4,917,236)	4,029,448 872,096 1111,015 241,851 398 305,917 169,681 91,496 91,496 <u>5,124,311</u> 207,075 <u>5,124,311</u> 207,075 <u>5,11,109,049</u>
ŝ	Capital Grants and Contributions	۰ ج	8,947 8,947 \$ 8,947	tion s d principal ansfers
Program Revenues	Operating Grants and Contributions	<pre>\$ 110,558 \$ 254,157 79,818 499,396 1,082 945,011 </pre>	5 945,011	eneral revenues: Property and other taxes Licenses and permits Grants and contributions: State shared revenues Rooms and meals tax distribution State and federal forest land Interest and investment earnings Contributions to permanent fund principal Miscellaneous Total general revenues and transfers Change in net assets tet assets - beginning let assets - ending
I	Charges for <u>Services</u>	 \$ 4,379 47,185 10,504 6,328 842,799 79,050 79,050 	886,512 886,512 \$ 1,876,757	General revenues: Property and other taxes Licenses and permits Grants and contributions: State shared revenues Rooms and meals tax di State and federal forest Interest and investment ea Contributions to permane Miscellaneous Transfers Transfers Transfers Change in net assets Net assets - beginning Net assets - ending
	Expenses	\$ 721,998 1,656,672 1,359,339 259,782 1,470,103 682,782 550,406 151,410 6,852,492	1,024,496 1,024,496 \$ 7,876,988	
	Functions/Programs	Governmental Activities: General government Public safety Highways and streets Health and welfare Sanitation Economic development Culture and recreation Interest and fiscal charges Total governmental activities	Business-type activities: Water Total business-type activities Total primary government	

- Audit Report -

EXHIBIT C TOWN OF JAFFREY, NEW HAMPSHIRE Balance Sheet Governmental Funds December 31, 2007

December 31, 2007					
ASSETS	General <u>Fund</u>	Permanent <u>Funds</u>	Capital Project <u>Fund</u>	Other Governmental <u>Funds</u>	Total Governmental <u>Funds</u>
Cash and cash equivalents	\$ 2,978,030	\$ 1,750		\$ 43,441	\$ 3,023,221
Investments	530,309	1,233,929		1,084,746	2,848,984
Taxes receivable, net	840,270	1,233,929		1,004,740	840,270
Accounts receivable, net	4,327			256,359	260,686
Due from other governments	16,170		\$ 2,275,445	161,855	2,453,470
Due from other funds	2,604,870		Φ 2,275,445	1,657,420	4,262,290
Prepaid expenses	35,405			1,007,120	35,405
Tax deeded property	125,068				125,068
Total Assets	\$ 7,134,449	\$ 1,235,679	\$ 2,275,445	\$ 3,203,821	\$ 13,849,394
				and the second second second second	No. of Concession, Name
LIABILITIES					
Accounts payable	\$ 117,865		\$ 678,477	\$ 73,811	\$ 870,153
Accrued expenses	55,484			1,524	57,008
Retainage payable			371,359	,	371,359
Deferred revenue	679,059			17,364	696,423
Deferred bond premium				10,625	10,625
Due to other governments	2,464,081				2,464,081
Due to other funds	3,139,424		1,387,339	156,408	4,683,171
Deposits	12,444				12,444
Total Liabilities	6,468,357	\$	2,437,175	259,732	9,165,264
FUND BALANCES					
Reserved for encumbrances	66,447			58,691	125,138
Reserved for prepaid expenses	35,405				35,405
Reserved for tax deeded property	125,068				125,068
Reserved for endowments		1,208,470			1,208,470
Unreserved (deficit), reported in:					
General fund	439,172				439,172
Permanent funds		27,209			27,209
Special revenue funds				2,885,398	2,885,398
Capital projects funds			(161,730)		(161,730)
Total Fund Balances	666,092	1,235,679	(161,730)	2,944,089	4,684,130
Total Liabilities and Fund Balances	\$ 7,134,449	\$ 1,235,679	\$ 2,275,445	\$ 3,203,821	

Amounts reported for governmental activities in the statement of net assets are different because:

Capital assets used in governmental activities are not financial resources and, therefore, are not reported in the funds	15,322,380
Property taxes are recognized on an accrual basis in the statement of net assets, not the modified accrual basis	651,122
statement of net assets, not the mounted accidat basis	051,122
Long-term liabilities are not due and payable in the current	
period and therefore are not reported in the funds. Long-term	
liabilities at year end consist of:	
Bonds payable	(3,318,823)
Capital leases payable	(117,692)
Compensated absences payable	(45,334)
Other long-term obligations	(5,299,799)
Landfill postclosure care costs	(450,000)
Accrued interest	(109,860)
Net assets of governmental activities	\$ 11,316,124

See accompanying notes to the basic financial statements

			\$ 359,400					e. M	3,940,157		t				(3,099)		206.608		5,	(4,407,799)		s 305.491			9,597			(203, 280)	\$ 207.075
TOWN OF JAFFREY, NEW HAMPSHIRE Reconciliation of the Statement of Revenues, Expenditures and Changes in Fund Balances of Governmental Funds to the Statement of Activities For the Year Ended December 31, 2007			Net Change in Fund BalancesTotal Governmental Funds	Amounts reported for governmental activities in the	statement of activities are different because:	Governmental funds report capital outlavs as expenditures.	However, in the statement of activities, the cost of those assets is	allocated over their estimated useful lives as depreciation expense. This is the amount by which capital outlays exceeded depreciation	in the current period.		Governmental funds only report the disposal of assets to the extent	proceeds are received from the sale. In the statement of activities,	a gain or loss is reported for each disposal. This is the amount of	the loss on disposed capital assets reduced by the actual proceeds	received from the sale of capital assets.	e e	Kevenues in the statement of activities that do not provide current financial resources are not reported as revenues in the funds.		Proceeds from bond issues are other financing sources in the funds,	but bond and capital lease issues increase long-term liabilities in the statement of net assets.	Repayment of principal on bonds and capital leases is an	expenditure in the governmental funds, but the repayment reduces long-term liabilities in the statement of net assets.		In the statement of activities, interest is accrued on outstanding houde whenever in covernmental funds on interest even diture is	ouros, whereas in governmentar aurus, an interest experiment is is reported when due.	Some expenses reported in the statement of activities, such as compensated absences and the estimated landfill closure and	postclosure care costs, do not require the use of current financial resources and therefore are not reported as expenditures in	governmental funds.	Change in Net Assets of Governmental Activities
	Total Governmental Bunds	<u>ruius</u>	\$ 3,822,840	872,096 1.298.275	990,245	305,917 262.777	7,552,150			710,200	1,564,900	1,047,894	259,782	776,491	631,905	542,918	4,902,370	305,491	10.002.058	806,206,01	(3,350,808)		4,407,799	150,178	3,710,208	359,400.	4,324,730		\$ 4,684,130
	Other Governmental Eurode	<u>Sullus</u>	\$ 234,346	671.954	882,512	137,384 59.289	1,985,485			4,080	9,458	117,129		408,666	102,187	533,479	556,965	159,469	94,795	1,/83,/90	201,689			110,250	(548,790)	(347,101)	3,291,190		\$ 2,944,089
	Other Total Capital Project Governmental Governmental Evende Evende	DIN J					- \$										4,140,256		1140756	4,140,230	(4,140,256)		4,407,799		4,407,799	267,543	(429,273)		\$ (161,730)
Balances	Permanent	<u>runus</u>				\$ 121,383 169.681	291,064														291,064			(34 078)	(24,978)	266,086	969,593		\$ 1,235,679
ıanges in Fund	General	<u>runa</u>	\$ 3,588,494	872,096 626.321	107,733	47,150 33.807	5,275,601			706,120	1,555,442	930,765	259,782	367,825	529,718	9,439	40/,781	146,022	66,212	4,9/8,900	296,695			39,928	(123,823)	172,872	493,220		\$ 666,092
EXHIBIT D TOWN OF JAFFREY, NEW HAMPSHIRE Statement of Revenues, Expenditures and Changes in Fund Balances Governmental Funds For the Year Ended December 31, 2007		Revenues:	Taxes	Licenses and permits Interpovernmental	Charges for services	Interest and investment income Miscellaneous	Total Revenues	Exnenditures:	Current operations:	General government	Public safety	Highways and streets	Health and welfare	Sanitation	Culture and recreation	Economic development	Capital outlay Debt service:	Principal retirement	Interest and fiscal charges	Total Expenditures	Excess revenues over (under) expenditures	Other financing sources (uses):	Proceeds from long-term debt	Operating transfers in	Total other financing sources (uses)	Excess revenues and other sources over expenditures and other uses	Fund balances (deficit) at beginning of year		Fund balances (deficit) at end of year

– Audit Report –

EXHIBIT E TOWN OF JAFFREY, NEW HAMPSHIRE Statement of Net Assets Proprietary Funds December 31, 2007

	Business-type Activities Water <u>Fund</u>
ASSETS	
Current Assets:	
Accounts receivable, net	\$ 205,757
Due from other governments	753,703
Due from other funds	1,518,366
Total Current Assets	2,477,826
Noncurrent Assets:	
Capital assets, net	5,350,223
Total Noncurrent Assets	5,350,223
Total Assets	\$ 7,828,049
LIABILITIES	
Current Liabilities:	
Accounts payable	\$ 17,077
Accrued expenses	54,406
Retainage payable	12,697
Deferred revenue	452
Due to other funds	1,097,485
Current portion of bonds payable	270,582
Total Current Liabilities	1,452,699
Noncurrent Liabilities:	
Bonds payable	3,477,036
Total Noncurrent Liabilities	3,477,036
Total Liabilities	4,929,735
NET ASSETS	
Invested in capital assets, net of related debt	1,602,605
Unrestricted	1,295,709
Total Net Assets	2,898,314
Total Liabilities and Net Assets	\$ 7,828,049

Fun	8
Common	
Jaffrey, (
Town of	•

σ

MS-9, December 2008

INCOME - ACCT # 5850910910

PRINCIPAL - ACCT # 5850910910

MPA

10,434.08 4,643.95 2,163.35 8,782.66 34,799.06 86,041.42 27,554.97 553,378.03 30,140.12 336,807.66 3,496.16 20,715.88 223,162.08 86,041.43 3,420,338.47 46,830.28 46,894.25 10,414.58 60,316.14 29,302.83 15,871.95 1,087.40 24,283.71 87,771.37 11,870.58 504,938.49 40,574.81 257,450.21 69,128.38 1,709.67 178,917.17 108,013.78 6,685.74 PRINCIPAL & INCOME 90,116.30 TOTAL DEC 247,122.18 BALANCE INCOME YEAR END DEC 1,353.53 1,411.94 153.07 3,604.74 2,812.57 101.15 45.02 284.08 153.87 10.54 20.97 2,352.03 2,516.98 252.70 341.95 14,476.49 9,972.21 1,982.28 788.60 49.39 3,425.63 1,372.27 759.03 2,738.24 1,167.74 12,798.62 74,809.65 78,950.89 14,696.17 2,441.78 5,944.91 2,594.88 2,738.24 (300.34) (573.21) (90.84) (42.32) (16.24) (2.75) (27,387.37) 1,650.10) (652.92) 3,305.19) (204.11) (310.49) (21.28) (0.72) (2.82) (0.28) (0.38) (1.30) (2.22) (0.89) (0.05) (3.45) (19.02) (0.51) (3.46) (0.07) (0.49) (0.20) (2.75) 5,675.19] 2,136.29 (800.73) (9,132.01) (6,707.30) EXPEND TRANS YTD TOTALS 84,139.14 7,620.50 NET 1,206.38 272.18 274.07 121.98 769.70 416.91 28.56 56.82 580.25 2,261.30 226.25 305.79 3,009.10 1,045.24 6,541.06 708.99 44.04 583.54 2,761.37 409.64 56.33 157.20 2,208.39 2,208.39 1,206.23 4,156.64 1,781.00 5,236.21 2,774.12 8,868.78 391.79 5,850.37 0.0143 0.0780 0.0019 0.0695 0.0263 0.0263 1.0000 **** 0.0143 0.0032 0.0494 0.0905 0.0033 0.0014 0.0091 0.0050 0.0003 0.0007 0.0069 0.0269 0.0027 0.0036 0.1546 0.0124 0.0212 0.0084 0.0005 0.0069 0.0328 0.0049 0.0330 0.1054 0.0007 0.0047 0.1810 BEC 1.772.50 1,294.86 203.50 190,370.41 181.23 31.19 13.88 87.59 47.45 258.50 2,705.01 532.60 532.60 797.39 858.47 2,753.29 867.27 3.25 26.74 483.63 123.81 80.49 5.41 33,733.70 654.98 5,553.62 602.03 3,451.82 6.47 36.54 3,015.81 2,051.74 1,316.00 4,287.04 BALANCE INCOME 01/01/08 3,173,216.28 2,142.38 21,931.68 39,407.07 1,660.28 15,443.95 4,598.93 85,254.39 190,462.00 67,146.10 83,303.19 83,303.18 BALANCE PRINCIPAL YEAR END 45,476.75 10,261.50 56,711.39 10,332.92 29,018.75 1,076.86 8,529.96 11,528.63 247,478.00 26,766.36 04,107.52 04,588.15 2,123.89 5,926.71 220,567.20 45,482.31 87,303.72 15,718.08 22,000.44 574,427.14 334,365.88 14,770.97 DEC 0.00 0.00 0.00 0.0 0.0 0.00 0.00 0.00 0.00 0.00 0.0 0.00 0.00 0.00 0.00 0.00 0.0 0.00 0.0 0.00 0.0 0.00 0.00 0.00 0.00 0.00 0.00 0.00 0.00 800 0.00 0.00 0.0 0.00 EXPEND YTD TOTALS 205.12 236.75 2,552.97 541.90 80.39 11.06 76.89 30.85 1,148.11 433.59 16,483.02 236.72 53.41 815.72 495.49 53.79 23.94 151.05 81.82 5.61 11.15 113.05 443.77 44.40 60.01 1,254.99 349.51 139.33 8.64 114:52 544.41 1,740.45 433.59 2,990.03 GAIN / LOSS 3,695.34 0.00 0.00 0.00 0.00 0.00 0.00 0.00 0.00 164.00 0.0 0.00 0.00 0.00 700.00 0.00 0.00 0.00 0.00 0.00 0.00 0.00 0.00 0.00 190.67 190.67 0.00 0.00 0.0 0.00 0.00 0.00 2,450.00 NEW 3,153,037.92 4,574.99 8,485.56 1,651.63 2,112.83 2,131.22 332,625.42 14,694.08 5,895.86 219,419.09 82,678.92 82,678.91 45,240.03 45,245.56 10,208.09 55,895.67 85,808.24 10,279.14 28,867.70 15,636 26 1,071.26 21,654.63 84,810.62 11,468.62 187,909.02 39,201.95 243,773.01 66,796.59 25,927.04 21.885.92 103,565.61 571,437.11 15,363.56 104,043.74 **BALANCE PRINCIPAL** 01/01/08 % of TOTAL DEC **FOTAL** 0.01 0.19 0.03 0.10 0.03 0.03 0.01 0.01 8 0.05 0.08 0.0 800 0.00 8.0 0.0 C.01 0.03 0.0 800 0.15 0.08 0.02 0.01 0.00 0.01 0.05 0.01 0.00 0.01 0.0 0.07 0.01 Stcks & Bnds HOW Stcks & Bnds Stcks & Bnus Stcks & Bnds Stcks & Bnds itcks & Bnds itcks & Brids Stcks & Bnds PURPOSE cholarship Scholarship Scholarship Scholarship Scholarship Cemeter Cemetery Library Library Library Library Library Library Library Velfare Cemeter Cemeter Cemeter School School School Velfare Velfare Welfare Misc Misc Misc Misc Misc Misc Misc Misc Misc 2003 HENRY & MARIE BELLETETE HAROLD TURNER - Police TRUST NAME OLD BURYING GROUND DOWNTOWN PLANTING 2008 HAROLD TURNER - Fire PHILLIPS CEMETERY CONANT CEMETERY CUTTER CEMETERY BAPTIST CEMETERY ETHEL DESCHENES CONANT INDIGENT **DURANT - LIBRARY** DURANT - SCHOOL GEORGE GORDON ALICE K. DUNCAN ARTHUR DANIELS RALPH BOYNTON SHATTUCK PARK JOHN J MORGAN LEONARD ALLEN JULIE BRADLEY AMOS FORTUNE BADGER TRUST TOLMAN TRUST SUSAN B. CLAY WILLA CATHER H & A MORGAN JOEL PARKER CONANT HIGH ALICE POOLE LUIGI CILLI STRATTON WARREN 6191 2008 DATE 981 971 912 982 988 958 925 942 986 930 970 910 986 8 948 2002 981 925 901 90 066 885 950 949 925 955 975 86 986

Funds
Other
Jaffrey,
ę
Town

MS-9, December 2008

				1	P	RINCIPAL -	ACCT#	PRINCIPAL - ACCT # 5850911310		A.	ICOME -	NCOME - ACCT # 5850911310	50911310		
					BAI ANCE	,	TD TOTALS		BALANCE	RAI ANCE		YTD TOTALS	LALS	BALANCE	TOTAL
DATE	E TRUST NAME	PURPOSE	HOW INVSTD	% of TOTAL DEC	PRINCIPAL 01/01/08	NEW FUNDS	GAIN / LOSS	EXPEND	YEAR END	INCOME 01/01/08	%%%% DEC	NET INCOME	TRANS / EXPEND	YEAR END DEC	& INCOME DEC
1978	TENNIS COURTS	Resurfacing	Stoks & Bnds	0.01	8,825.14	0.00	00.0	00.0	8,825.14	7,342.50	0.0063	157.59	0.00	7,500.08	16,325.23
1991	HISTORIC DISTRICT	Preservation	Stcks & Bnds	0.00	1,690.49	0.00	0.00	0.00	1,690.49	501.91	0.0012	30.19	0.00	532.09	2,222.59
1991	SAU 47 - REAL ESTATE	School Property	Stcks & Bnds	0.00	3,211.54	0.00	0.00	0.00	3,211.54	410.30	0.0023	57.35	0.00	467.65	3,679.19
1991	SAU 47 - BUILDING MAINT	Maintenance	Stcks & Bnds	0.41	397,982.28	300,000.00	0.00	(113,926.34)	584,055.94	15,340.99	0.4187	6,740.06	0.00	22,081.05	606,136.99
2005	SAU 47 - SPECIAL EDUCATION	Education	Stcks & Bnds	0.07	50,966.14	50,000.00	0.00	0.00	100,966.14	1,802.79	0.0724	961.38	0.00	2,764.17	103,730.32
1999	SAU 47 - TEACHER'S RETIREMENT	Retirement	Stcks & Bnds	0.24	440,854.66	76,000.00	0.00	(192,321.36)	324,533.30	23,208.87	0.2326	7,104.59	0.00	30,313.45	354,846.75
1991	MEETING HOUSE FUND	Maintenance	Stcks & Bnds	0.02	22,082.58	6,350.00	0.00	(2,080.00)	26,352.58	560.73	0.0189	372.07	0.00	932.80	27,285.38
1996	SCHOOL DIST EXP FUND	Pensions	Stcks & Bnds	0.00	0.00	00.00	0.00	0.00	0.00	0.00	0.0000	00.0	0.00	0.00	00.0
1999	CHAMPIONSHIP FUND	Academic	Stcks & Bnds	0.00	3,839.87	0.00	0.00	0.00	3,839.87	494.89	0.0028	68.57	0.00	563.46	4,403.32
2000	GRAVESTONE RESTORATION	Restoration	Stcks & Bnds	0.00	83.74	2,500.00	0.00	0.00	2,583.74	2.45	0.0019	(0.17)	(230.00)	(227.73)	2,356.02
1996	PLANNING BOARD	Town Projects	Stcks & Bnds	0.00	1,555.99	0.00	0.00	0.00	1,555.99	252.93	0.0011	27.78	0.00	280.71	1,836.70
1998	TOWN CLOCK	Restoration	Stoks & Bnds	0.01	17,969.96	0.00	0.00	00.0	17,969.96	1,752.06	0.0129	320.88	0.00	2,072.94	20,042.91
2004	STREET SIGN MAINTENANCE	Maintenance	Stcks & Bnds	0.00	749.02	0.00	00.0	0.00	749.02	83.77	0.0005	13.37	0.00	97.15	846.17
2006	GIFTED & TALENTED EDUC. FUND	Education	Stcks & Bnds	0.05	50,521.67	25,000.00	0.00	(9,465.44)	66,056.23	1,307.17	0.0474	871.77	0.00	2,178.94	68,235.17
2008	3 Cemetery Trees - Private Donations	Maintenance	Stcks & Bnds	0.00	500.00	00.0	0.00	0.00	500.00	10.88	0.0004	8.93	00.0	19.81	519.81
2008	3 Cemetery Trees - Public Donations	Maintenance	Stcks & Bnds	0.01	5,000.00	3,000.00	0.00	0.00	8,000.00	16.42	0.0057	87.28	0.00	103.70	8,103.70
2008	3 Building Construction Reserv	Maintenance	Stcks & Bnds	0.16	0.00	234,150.00	0.00	0.00	234,150.00	0.00	0.1678	240.25	0.00	240.25	234,390.25
2008	3 Excep Student Achievement	Academic	Stcks & Bnds	0.01	0.00	10,000.00	0.00	0.00	10,000.00	0.00	0.0072	10.26	00.0	10.26	10,010.26
				TOTAL =	1,005,833.09	707,000.00	0.00	(317,793.14)	1,395,039.95	53,088.66	1.0000	17,072.13	(230.00)	69,930.79	1,464,970.74

NST NY
LAR RU DMP
Ú-U
"E

Town of Jaffrey, Capital Reserve Funds MS-9, December 2008

DATE TRUST INAME ACT # PALANCE BALANCE TYD TOTALS BALANCE TAUSI TAUSI THONE BALANCE TAUSI TAUSI TAUSI TAUSI THONE BALANCE BALANCE TAUSI					,		-	PRINCIPAL				INCOME	ME		-
TRUST NAME ACCT # UNROPE NEW GAN / TOWNED / NEW NEW AN / TOWNED / NEW NE					•			YTD TOTALS		BALANCE	DAI ANCE	YTD TC	DTALS	BALANCE	TOTAL
Fire Truck 5350817210 Capital Reserve Money Mk1 35.688.56 0.00 0.00 36.688.56 5,760.68 1,003.23 0.00 Hg/wwy Equipment 5560032210 Capital Reserve Money Mk1 101.334.87 0.00 0.00 45.600.00 55.34.87 11.376.45 2.555.90 0.00 Property Revaluation 800000383 Capital Reserve Money Mk1 101.334.87 0.00 0.00 45.600.00 55.34.87 11.376.45 2.555.90 0.00 Property Revaluation 800000438 Capital Reserve Money Mk1 14.750.00 0.00 0.00 4.116.15 4.90.32 4.567.01 Add AB Scoolastion Capital Reserve Money Mk1 14.750.00 0.00<	DATE	TRUST NAME	ACCT #	PURPOSE	HOW INVSTD	PRINCIPAL	NEW		EXPEND	YEAR END DEC		NET	TRANS / EXPEND	YEAR END DEC	& INCOME DEC
Highway Equipment 585032210 Capital Reterve Money Mit 101,334.87 0.00 45,000.000 55,34.87 11,376.45 2,565.90 0.00 Property Revaluation 800000383 Capital Reterve Merry Mit 45,000.00 0.00 4,000.00 51,723 1,242.42 0.00 GASS Capital Reterve Merry Mit 14,750.00 0.00 4,1155 4,502.20 4,502.00 0.00 GASS Capital Reterve Merry Mit 14,750.00 0.00 <td< td=""><td></td><td>Fire Truck</td><td>5850911210</td><td>Capital Reserve</td><td>Money Mkt</td><td>36,688.58</td><td>0.00</td><td>0.00</td><td>0.00</td><td>36,688.58</td><td>5,760.88</td><td>1,003.23</td><td>0.00</td><td>6,764.11</td><td>43,452.69</td></td<>		Fire Truck	5850911210	Capital Reserve	Money Mkt	36,688.58	0.00	0.00	0.00	36,688.58	5,760.88	1,003.23	0.00	6,764.11	43,452.69
Property Reveluation 800000393 Capital Reverve Morey Mit 45,000.00 0.00 0.00 2,172.39 1.264.24 0.00 RASB 34 8000004192 Capital Reverve Morey Mit 14,750.00 0.00 0.00 4,116.15 45.032 45.032 0.00 0.	1997	Highway Equipment	5850935210	Capital Reserve	Money Mkt	101,334.87	00.00	0.00	(45,000.00)	56,334.87	11,376.45	2,565.90	00.00	13,942.35	70,277.22
GASB 34 B000004132 Capital Reserve Morey Mut 14,750.00 0.00 0.116.15 4.50.32 (4,57.07) Water Department 800000413 Capital Reserve Morey Mut 0.00	1928	Property Revaluation	8000003993	Capital Reserve	Money Mkt	45,000.00	00.00	0.00	45,000.00	90,000,00	2,172.39	1,264.24	0.00	3,436.63	93,436.63
Water Department 8000004589 Capital Reserve Money Mixt 0.00 <td></td> <td>GASB 34</td> <td>800004192</td> <td>Capital Reserve</td> <td>Money Mkt</td> <td>14,750.00</td> <td>00.00</td> <td>0.00</td> <td>(14,750.00)</td> <td>0.00</td> <td>4,116.15</td> <td>450.92</td> <td>(4,567.07)</td> <td>00.0</td> <td>0.00</td>		GASB 34	800004192	Capital Reserve	Money Mkt	14,750.00	00.00	0.00	(14,750.00)	0.00	4,116.15	450.92	(4,567.07)	00.0	0.00
Gifted & Talented 8000004728 Extraction Money Mit 0.00		Water Department	8000004689	Capital Reserve	Money Mkt	0.00	0.00	0.00	0.00	0.00	0.00	00.00	0.00	0.00	00.0
0.00 0.00 (14,750.00) 183,023.45 23,425.87 5,284.29 (4,567.07)		Gifted & Talented	8000004726	Education	Money Mkt	00.00	0.00		0.00	00:0	00.00	0.00	0.00	0.00	0.00
						197,773.45	00.0		(14,750.00)	183,023.45	23,425.87	5,284.29		24,143.09	207,166.54



Sh	ares				Balance Begin.		Proceeds from	Gain / (Loss)	Adjust. to Book	Balance End of	Income During	Beginning Market	Year End Market
1/1	12/31	Description of	of Investr	nent	of Year	Purchases	Sales	from Sales	Value	Year	Year	Value	Value
Noney Mo	arket Fund	ts											
0.00	0.0	00 TREASURY II MMKT FUND	#37		0.00	192,582.44	151,643.21	0.00	-40,939.23	0.00	223.16	0.00	0.
0.00	429.013	72 GOVERNMENT II MMKT	FUND 033		379.933.70	231,390.24	223,249.45	0.00	40.939.23	429,013.72	9,206.54	379,933.70	429,013.
0.00	427,010.			rket Funds	379,933.70	423,972.68	374,892.66	0.00	0.00	429,013.72	9,429.70	379,933.70	429,013.2
	nment No	otes and Bonds 0 US TREASURY NOTE	3 3759	11/15/2008	176.421.13	0.00	175.000.00	-1,421.13	0.00	0.00	5,906.26	174,986.00	0.
175,000 100.000	100.0	0 US TREASURY NOTE	3.3/5%	5/15/2008	99.932.26	0.00	0.00	0.00	0.00	99,932.26	3.875.00	101,891.00	104,840.
100,000		0 US TREASURY NOTE	4.125%	5/15/2015	99,231.43	0.00	0.00	0.00	0.00	99,231.43	4,125.00	101,961.00	114,688.
50,000		00 US TREASURY NOTE	4.250%	8/15/2014	49,673.83	0.00	0.00		0.00	49,673.83	2,125.00	51,699.00	57,469.
50,000		00 US TREASURY NOTE		11/15/2016	50,384.77	0.00	0.00	0.00	0.00	50,384.77	2,312.50	52,363.50 52,801.00	59,031. 54,660
50,000	50,00	00 US TREASURY NOTE Total U.S. Governme	5.000%	2/15/2011	51,322.27 526,965.69	0.00	0.00	-1,421.13	0.00	51,322.27 350,544.56	2,500.00	535,701.50	390,688.
		Ioidi U.S. Governme	in noies	and bonds	320,903.09	0.00	175,000.00	-1,421.13	0.00	330,344.30	20,040.70	333,701.30	070,000.
orporate	Bonds												
75,000	75,000	GENERAL ELEC CAP	4.000%	2/17/2009	73,588.50	0.00	0.00	0.00	0.00	73,588.50	3,000.00	74,904.00	75,018
50,000	50,000	GOLDMAN SACHS GR	5.250%	4/1/2013	50,386.00	0.00	0.00	0.00	0.00	50,386.00	2,625.00	50,199.50	46,047
50,000	50,000	HSBC FINANCE CORP	5.250%	1/14/2011	49,965.50	0.00	0.00	0.00	0.00	49,965.50 49,970.50	2,625.00 2,625.00	49,983.00 50,041.00	48,476 50,236
50,000 50.000	50,000 50.000	HSBC HLDGS PLC IBM CORP	5.250% 4.375%	12/12/2012 6/1/2009	49,970.50 49,048.50	0.00	0.00	0.00	0.00	49,970.50 49,048.50	2,625.00 2,187.50	50,041.00 50,457.50	50,236
50,000	50,000			ate Bonds	272,959.00	0.00	0.00	0.00	0.00	272,959.00	13,062.50	275,585.00	269,957.
ommon l	Equity Sec												
800	0	AFLAC			25,828.48	0.00	53,690.73	27,862.25	0.00	0.00	384.00	50,104.00	0
500	600	AIR PRODUCTS & CHEMI	ICALS INC		32,950.00	5,193.00	0.00	0.00	0.00	38,143.00	850.00	49,315.00	30,162
500	400	APACHE CORP			33,875.00	0.00	14,666.72	7,891.72	0.00	27,100.00	320.00	53,770.00	29,812
700	600	APPLE COMPUTER INC			48.223.00	0.00	18,461.43 0.00	11,347.43	0.00	41,109.00 72,163.32	0.00 2.400.00	138,656.00 54.028.00	51,210 57,000
1300 1200	2000 1200	AT & T INC AUTOMATIC DATA PROC	SESSING IN	~	50,989.32 50.458.34	21,174.00	0.00	0.00	0.00	72,163.32 50,458.34	1,392.00	53,436,00	47,208
1200	1200	BANK AMERICA CORP	223311403 114	-	47,444.70	16,529.73	0.00	0.00	0.00	63,974,43	3.360.00	49.512.00	23,936
600	800	CATERPILLAR INC			24,884.40	7,267.82	0.00	0.00	0.00	32,152.22	936.00	43,536.00	35,736
1000	900	CHEVRON CORP			38,420.46	0.00	10,316.94	6,474.89	0.00	34,578.41	2,400.00	93,330.00	66,573
2000	2000	CISCO SYS INC			52,060.00	0.00	0.00	0.00	0.00	52,060.00	0.00	54,140.00	32,600
600	1200	CONOPHILLIPS			40,986.00	30,197.98	0.00	0.00	0.00	71,183.98	1,128.00	52,980.00	62,160
500 2500	500 0	CONSTELLATION ENERGY CORNING INC	Y GROUP II	1C	29,232.00 60,371.00	0.00 0.00	0.00 30,205.06	0.00 -30.165.94	0.00	29,232.00	933.75 425.00	51,265.00 59,975.00	12,545
1000	1100	DOMINION RESOURCES	INC VA		37,365.00	3,680.00	30,203.08	-30,163.74	0.00	41,045.00	1,619.50	47.450.00	39,424
700	1000	DU PONT E I DE NEMOUR			28,846.00	12,087.13	0.00	0.00	0.00	40,933.13	1,394.00	30,863.00	25,300
800	1200	EMERSON ELEC CO			44,040.00	17,015.73	0.00	0.00	0.00	61,055.73	1,170.00	45,328.00	43,932
1000	1000	EXXON MOBIL CORP			5,919.48	0.00	0.00	0.00	0.00	5,919.48	1,550.00	93,690.00	79,830
0 700	0	FAIRPOINT COMMUNICA FPL GROUP INC	TIONS		0.00 47,747.00	0.00	226.76 0.00	-17.48 0.00	244.24 0.00	0.00 64,737.02	0.00 1,468.50	0.00 47,446.00	0 50,330
700 500	500	FPL GROUP INC FRANKLIN RESOURCES IN	ic		47,747.00	0.00	0.00	0.00	0.00	41.268.00	400.00	47,446.00	31,890.
500	700	FREEPORT-MCMORAN C		OLD INC	37,949.00	4,403.54	0.00	0.00	0.00	42,352.54	906.25	51,220.00	17,108
1200	1600	GENERAL ELECTRIC CO			10,062.61	12,501.16	0.00	0.00	0.00	22,563.77	1,674.00	44,484.00	25,920.
1600	1600	GILEAD SCIENCES INC			48,614.00	0.00	0.00	0.00	0.00	48,614.00	0.00	73,616.00	81,824
300 1200	300 1200	GOLDMAN SACHS GROU HONEYWELL INTERNATIO			42,621.00 40.020.00	0.00	0.00	0.00	0.00	42,621.00 40.020.00	420.00 1.320.00	64,515.00 73,884.00	25.317
1200 500	800	HONEYWELL INTERNATION	NAL INC		40,020.00 31,215.70	0.00 24,155.97	0.00	0.00	0.00	40,020.00 55,371.67	950.00	73,884.00 54.050.00	39,396 67,328
800	800	JOHNSON & JOHNSON			19,964.99	0.00	0.00	0.00	0.00	19,964.99	1,436.00	53,360.00	47,864
1500	2000	JOHNSON CONTROLS IN	с		53,901.20	7,448.10	0.00	0.00	0.00	61,349.30	780.00	54,060.00	36,320
800	1000	KIMBERLY CLARK CORP			18,579.54	12,252.84	0.00	0.00	0.00	30,832.38	1,932.00	55,472.00	52,740
0	1000	McDONALDS CORP			0.00	59,401.30 4.059.00	0.00	0.00	0.00	59,401.30	1,100.00	0.00	62,190
800 900	0	MCGRAW HILL COMPAN MCKESSON CORP	ILS INC		10,021.81 57,120.00	4,059.00 5,777.00	37,498.91	23,418.10 0.00	0.00	0.00 62,897.00	176.00 348.00	35,048.00 58,959.00	0. 38,730.
1400	2000	MICROSOFT			56,208.80	13,552.92	0.00	0.00	0.00	69,761.72	714.00	49,840.00	38,730.
1200	1000	NORFOLK SOUTHERN CO	RP		55,410.00	0.00	9,709.94	-0.06	0.00	45,700.00	1,464.00	60,528.00	47,050
1000	1100	PEPSICO INC			35,397.00	6,793.83	0.00	0.00	0.00	42,190.83	1,685.00	75,900.00	60,247
1200	1200	PFIZER INC			53,214.00	0.00	0.00	0.00	0.00	53,214.00	1,536.00	27,276.00	21,252
900 2200	1000 2500	PROCTER & GAMBLE CO			53,019.00	6,577.00	0.00	0.00	0.00	59,596.00	1,475.00	66,078.00	61,820.
2200 1000	2500	STAPLES INC STATE STREET CORP			51,101.29 55,105.00	4,977.00	0.00	0.00	0.00	56,078.29 55,105.00	726.00 940.00	50,754.00 81,200.00	44,800. 39,330.
900	1500	TARGET CORP			54,040.00	27,051.74	0.00	0.00	0.00	81,091.74	664.00	45,000.00	51,795.
1200	1200	THERMO FISHER SCIENTIFIC			47,275.02	0.00	0.00	0.00	0.00	47,275.02	0.00	69,216.00	40,884.
800	800	UNITED TECHNOLOGIES C			48,616.00	0.00	0.00	0.00	0.00	48,616.00	1,076.00	61,232.00	42,880
1200	2000	VERIZON COMMUNICATIO	ONS		45,546.60	25,567.26	0.00	0.00	-244.24	70,869.62	2,456.00	52,428.00	67,800.
1600	1600	WACHOVIA CORP			43,439.64	0.00	0.00	0.00	0.00	43,439.64	1,784.00	60,848.00	8,864.
1100	0 800	WALGREEN CO WAL MART STORES INC			49,160.00 0.00	18,156,19 42,816.00	38,831.78 0.00	-28,484.41 0.00	0.00	0.00 42.816.00	588.00 0.00	41,888.00	0. 44,848.
1500	1700	WAL MART STORES INC WELLS FARGO & CO			45.903.00	42,816.00	0.00	0.00	0.00	42,816.00	2.148.00	0.00 45,285.00	44,848. 50,116.
		Total Commo			10,700,00	0,000.22	213.608.27	18,326.50	0.00	31,737.22		40,200.00	JU, 110.

E C C C C C C C C C C C C C C C C C C C	
PERS	

MS - 10 Jaffrey Common Trust Funds, January 2008 - December 2008

		Balance		Proceeds	Gain /	Adjust.	Balance	Income	Beginning	Year End
Shares	108	Begin.		from	(Loss)	to Book	End of	During	Market	Market
1/1	12/31 Description of Investment	of Year	Purchases	Sales	from Sales	Value	Year	Year	Value	Value
Taxable Fixe	Taxable Fixed Income Funds									
26,139	23,539 VANGUARD FIXED INCOME - PORT. # 536	271,136.57	10,310.00	36,936.00	-734.04	0.00	243,776.53	13,321.43	271,065.33	249,046.60
8,000	6,746 VANGUARD INTERMEDIATE TERM #571	78,000.00	45,105.02	57,938.00	206.67	0.00	65,373.69	3,280.38	78,323.72	58,349.09
	Total U.S. Government Agency	y 349,136.57	55,415.02	94,874.00	-527.37	0.00	309,150.22 16,601.81	16,601.81	349,389.05	307,395.69
Domestic Eq	Domestic Equity Mutual Funds and and vanicitating con Innex clinin #1340		98 054 88	80	80	6	38 054 88	17 202	0 005 13	78 450 74
01			001000/07	0	3	300	00,00000	1.000	01.02212	70,001
	Total Domestic Equity Mutual Funds	ls 10,000.00	28,056.88	0.00	0.00	0.00	38,056.88	606.71	9,995.13	28,659.26
	TOTAL ASSE	TOTAL ASSETS 3,343,408.34	918,927.06	858,374.93	16,378.00	0.00	0.00 3,420,338.47 110,973.48	110,973.48	4,082,784.38 3,260,665.42	3,260,665.42
Cash	PRINCIPAL - CASH INCOME - CASH	00.0 00.0	0.00	0.00	0.0 0.0	0.0	0.0	0.0 00.0	0.00	0.00
Fees	BANKING ASSISTANCE FEES	0.00	0.00	0.00	0.00	0.00	0.00	-26,834.34	0.00	0.00
	TOTAL FUIR	TOTAL Funds 3,343,408.34	918,927.06	858,374.93	16,378.00	0.00	0.00 3,420,338.47	84,139.14	4,082,784.38 3,260,665.42	3,260,665.42
				i			:			

3/28/08 - Rec'd capital gain on Vanguard Inter Term #5/1 in the amount of \$105.02 which was reinvested in same fund. The gain is reflected in the purchases and Income column.

4/7/08 - Federal Cost basis adjustment resulting from Verizon spinoff shown in Adjust to Book Value column

10/B08- Money market Fund Swap - Recid 385,194.05 units of Treasury II MMKT Fund #037 for every unit of Gov II MMKT Fund #033 shown in Adjust to Book Value column. 12/11/08 - Money Market Fund Swap - Recid 428,133.28 units of Gov II MMKT fund #033 for every unit of Treasury II MMKT Fund #034 shown in Adjust to Book Value column.

17 Z	CHARTER TRUST COMPANY	ER ST MY NV	er Funds,	January .	2008 - D	ecember	- 2008				
S.	Shares	Description of Investment	Balance Begin. of Year	Purchases	Proceeds from Sales	Gain / (Loss) from Sales	Adjust. to Book Value	Balance End of Year	Income During Year	Beginning Market Value	Year End Market Value
Money M	Money Market Funds										
0.00	0.00	TREASURY II MMKT FUND 037	0.00	10,446.12	1,957.13	00.0	-8,488.99	00.0	800.99	0.00	00.00
0.00	1,058,921.75	1,058,921,75 GOVERNMENT II MMKT FUND 033	1,058,921.75	721,509.26	323,949.26	0.00	8,488.99	1,464,970.74	24,154.39	8,488.99 1,464,970.74 24,154.39 1,058,921.75 1,464,970.74	1,464,970.74
		Total Money Market Funds 1,058,921.75 731,955.38 325,906.39	1,058,921.75	731,955.38	325,906.39	00.0	0.00	1,464,970.74	24,955.38	0.00 1,464,970.74 24,955.38 1,058,921.75 1,464,970.74	1,464,970.74
		ICIAL ASSETS 1,058,921.75 731,955.38 325,906.39	1,058,921.75	731,955.38	325,906.39	0.00	0.00	1,464,970.74	24,955.38	0.00 1,464,970.74 24,955.38 1,058,921.75 1,464,970.74	1,464,970.74
Cash		PRINCIPAL - CASH INCOME - CASH	0.00	0.00	0.00	0.00	0.00	0.00	0.00	0.00	0.00
fees		BANKING ASSIGTANCE FEES	0.00	0.00	0.00	0.00	0.00	0.00	0.00 -7,883.25	0.00	0.00
		TOTAL Funds	TOTAL Funds 1,058,921.75 731,955.38	731,955.38	325,906.39	0.00	0.00	1,464,970.74	17,072.13	0.00 1,464,970.74 17,072.13 1,058,921.75 1,464,970.74	1,464,970.74

10/6/08 - Money Market Swap - Rectd 1,457290.11 of Treasury II MMKT Fund #037 for every unit of Gov II MMKT Fund 033 shown in adjust to book value column.

12/11/08 - Money Market Swap - Rec'd 1,465,779.10 to Gov II MMKT Fund 037 shown in adjust to book value column.

	CHAR DIRU SOMB	TER ST ANY ANY	sr Funds,	January	2008 - D	есетры	- 2008				
Sha	Shares		Balance Begin.		Proceeds from	Gain / (Loss)	Adjust. to Book	Balance End of	Income During	Beginning Market	Year End Market
4	12/31	Description of Investment	of Year	Purchases	Sales	from Sales	Value	Year	Year	Value	Value
Money Market Funds	ket Funds										
0.00	0.00	TREASURY II MMKT FUND 037	00.00	10,446.12	10,446.12 1,957.13	0.0	-8,488.99	00.0	800.99	00'0	0.0
00.0	1,058,921,75	1,058,921,75 GOVERNMENT II MMKT FUND 033	1,058,921.75	1,058,921.75 721,509.26	323,949.26	0.00	8,488.99	1,464,970.74	24,154.39	8,488.99 1,464,970.74 24,154.39 1,058,921.75 1,464,970.74	1,464,970.74
		Total Money Market Funds I,058,921.75 731,955.38	1,058,921.75	731,955.38	325,906.39	0.00	0.00	1,464,970.74	24,955.38	0.00 1,464,970.74 24,955.38 1,058,921.75 1,464,970.74	1,464,970.74
		TOTAL ASSETS 1,058,921.75 731,955.38 325,906.39	1,058,921.75	731,955.38	325,906.39	0.00	0.00	1,464,970.74	24,955.38	0.00 1,464,970.74 24,955.38 1,058,921.75 1,464,970.74	1,464,970.74
Cash		PRINCIPAL - CASH INCOME - CASH	0.00	0.00	0.00	0.00	0.00	0.00	0.0	0.00	00.0
									30 000 1		
1963		BANKING ASSOLANCE FED	0.0	000	200	8	0.0	000	67°500'/- 00'0	00m	0.0

10/6/08 - Money Market Swap - Rec'd 1,457290.11 of Treesury II MMKT Fund #037 for every unit of Gov II MMKT Fund 033 shown in adjust to book value column.

0.00 1,464,970.74 17,072.13 1,058,921.75 1,464,970.74

0.00

TOTAL Funds 1,058,921.75 731,955.38 325,906.39

12/11/08 - Money Market Swap - Rec'd 1,465,779.10 fo Gov II MMKT Fund 037 shown in adjust to book value column.

- 2008 Report of Expenditures -

DEPARTMENT	APPROVED	ACTUAL	ENCUMB.	BALANCE
EXECUTIVE OFFICE	243,659	246,125		(2,466)
ELECTION & REGIST.	83,640	92,647		(9,007)
FINANCE ADMIN.	156,522	165,886		(9,364)
PROPERTY RECORDS	29,509	24,274		5,235
JUDICIAL & LEGAL	89,000	64,724		24,276
PLANNING & ZONING	65,967	42,477	3,675	19,815
GENERAL GOVT BLDGS	42,776	24,858	18,503	(585)
CEMETERIES	26,025	23,870		2,155
INSURANCE - PROP,LIAB,VEH	43,972	41,862		2,110
POLICE DEPARTMENT	1,123,701	1,020,860	1,289	101,552
CONTRACTED SERVICES	45,000	35,150		9,850
FIRE DEPARTMENT	266,467	278,572	2,367	(14,472)
BUILDING INSPECTION	55,145	63,330		(8,185)
EMERGENCY MGMT	951	45		906
PROSECUTION	154,531	148,754	608	5,169
HIGHWAY DEPARTMENT	897,071	1,008,363	2,084	(113,376)
BRIDGES	6,501	1,900		4,601
STREET LIGHTING	45,000	46,825		(1,825)
PARKS & COMMONS	23,251	26,249		(2,998)
RECYCLING/TRANSFER STA.	400,410	386,852		13,558
HEALTH DEPARTMENT	6,650	1,753		4,897
ANIMAL CONTROL	700	-		700
WELFARE	199,731	149,692		50,039
RECREATION DEPARTMENT	272,222	279,101		(6,879)
PUBLIC LIBRARY	275,883	273,985		1,898
PATRIOTIC PURPOSES	1,000	835		165
CONSERVATION	200	200		-
ECONOMIC DEVELOPMENT	19,084	9,895		9,189
DEBT SERVICE	269,146	263,113		6,033
CAPITAL OUTLAY	245,000	107,337	17,040	120,623
TOTAL GENERAL FUND	5,088,714	4,829,534	45,566	213,614
RECREATION REVENUE FUND	74,626	83,117		(8,491)
WATER FUND	929,453	926,305	<u> </u>	3,148
SEWER/INDUSTRIAL PRETRMT	882,921	675,620	31,577	175,724
TOTAL COMBINED FUNDS	\$ 6,975,714	\$ 6,514,576	\$ 77,143	\$ 383,995
				, -

Does not include year-end Adjusting Entries

TOWN OF JAFFREY						2005	2009 PAYMENT SCHEDULE	SCHEDULE	
	ō	ORIGINAL <u>ISSUE</u>	YEAR ISSUED	LENGTH	DATE OF MATURITY	Beginning BALANCE	PRINCIPAL	INTEREST	TOTAL
JAFFREY FIRE STATION 1981 Warrant Article S250,000	\$	250,000	1982	30 years	1-Jan-2011	25,800.00	8,600.00	1,075.00	9,675.00
LANDFILL CLOSURE 1992 Warrant Article #2 \$1.6M	69	1,191,000	1992	20 years	15-Jan-2013	295,000.00	60,000.00	15,985.00	75,985.00
SEWER FACILITY UPGRADE 2001 1995 Warrant Article #3 \$400,000 Authority	69	239,517	2001	10 years	1-Mar-2010	47,903.47	23,951.73	1,341.29	25,293.02
SEWER FACILITY UPGRADE 2002 State of NH DES @ 3.7040% (66% Swr 34% GF)	69	933,681	2002	20 years	1-Jan-2023	700,261.05	46,684.07	25,937.67	72,621.74
SEWER FACILITY UPGRADE 2005 2000 Warrant Article #4 for \$3.75M (66%, Swr 34%, GF)	69	1,506,247	2005	20 years	1-Jan-2025	1,280,309.61	75,312.33	47,217.82	122,530.15
WATER SYSTEM IMPROVEMENT USDA - Rural Development @ 4.50%	50	2,355,000	1996	27 years	11-Jul-2014	900,194.38	84,108.00 75,383.25	40,508.75 (Additional Principal)	200,000.00
WATER MAINS BOND (67% Wit 33% GF)	\$	1,500,000	2000	20 years	15-Jan-2021	975,000.00	75,000.00	47,812.50	122,812.50
RIVER ST. WATER MAINS (DWSRF) (67% Wir 33% GF)	\$	680,000	2006	20 years	1-Oct-2026	612,000.00	34,000.00	25,612.81	59,612.81
NEW WATER SOURCE (DWSRF) (67% Wir 33% GF)	\$	1,649,460	2008	20 years	1-May-2028	1,649,460.00	60,636.00 21,703.42	55,295.76 (Principal Forgiveness)	115,931.76
PIERCE CROSSING/HADLEY RD BRIDGE Stone Bridge TIFD District	5 9	750,000	2001	20 years	15-Aug-2021	470,000.00	40,000.00	22,211.26	62,211.26
JAFFREY COMMUNITY CENTER Downtown TIFD District	\$	287,500	2004	20 years	15-Aug-2024	230,000.00	15,000.00	11,425.00	26,425.00
CAPITALLEASE - Fire Truck Crimson Fire	\$	188,629	2005	Ś	10-Jun-2010	80,153.00	39,205.99	3,559.36	42,765.35
TOTAL DEBT SERVICE	s	\$ 11,531,034				\$ 7,266,081.51 \$	659,584.79	\$ 297,982.22 \$	935,863.59

- 2008 Statement of Bonded Debt -

- 2008 Summary of Inventory Valuation -

VALUATION

GROSS VALUATION	\$466,506,304
Utilities	
Total Building Valuation	309,463,811
Total Current Use Valuation (breakdown below)	
Total Land Valuation	\$151,682,563

EXEMPTIONS ALLOWED

Blind	\$30,000
Elderly	
Totally and Permanently Disabled	
Solar115,631	
TOTAL APPLIED EXEMPTIONS	\$1,881,221
NET VALUATION	\$468,387,525

CURRENT USE SUMMARY INVENTORY

Classification	Acreage	Current Value
Farm Land	1,131.09	\$314,528
Forest Land	11,793.30	1,171,679
Unproductive/Wetland	1,510.79	20,610
TOTALS	\$14,435.18	\$1,506,817

- 2008 Summary of Inventory Valuation -

FINANCIAL SUMMARY — TAX INCREMENT FINANCE DISTRICTS (TIFDs)

Stonebridge Industrial Park TIFD

2008 Assessed Value	\$11,615,506
1998 Assessed Value (TIFD created)	\$ 4,740,601

Captured Assessed Value\$6,874,905

Revenue Expenditures	\$174,279 \$145,931	(2008 tax increment)
Balance :	\$ 28,348 (R Fund)	eturned to the General

Downtown TIFD

2008 Assessed Value	\$22,269,837
1998 Assessed Value (TIFD created)	.\$12,601,300

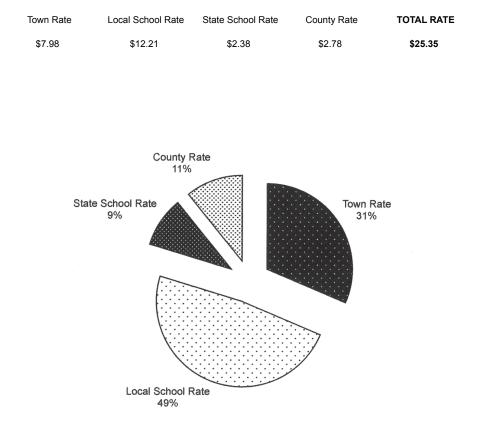
Captured Assessed Value\$9,668,537

Revenue Expenditures	45,097 40,975	(2008 tax increment)
Balance	\$ 4,122	(Returned to the General Fund)

TOTAL RETURNED TO THE GENERAL FUND\$32,470

- 2008 Tax Rate -

2008 TAX RATE \$25.35 PER \$1,000 VALUATION EQUALIZATION RATIO - 88.3%



- Town Clerk -

Motor Vehicle Registration, Municipal Agent fee,	
Motor Vehicle Surcharge fee, & other MV fees total remitted to the Treasurer	\$773,334.73
Dog Licenses, & other misc dog fees total licenses issued - 999	
total remitted to the Treasurer	\$6,115.00
Building Permits, Boiler Permits total remitted to the Treasurer	\$18,659.68
Pistol Permits and Parking Tickets total remitted to the Treasurer	\$1,190.00
Town History Volumes total remitted to the Treasurer	\$285.00
Land Fill Revenue total remitted to the Treasurer	\$3,832.50
Dog Fines total remitted to the Treasurer	\$1,100.00
Cable Franchise Fee total remitted to the Treasurer	\$31,975.74
UCC, Marriage Lic. Fees, Certified Copy fees, Tax Lien fees, etc.total remitted to the Treasurer	\$8,424.36
Income not picked up in motor vehicle reports due to computer conversion	\$12,569.50

GRAND TOTAL REMITTED TO THE TREASURER \$857,486.51

- Tax Collector -

TAX COLLETOR'S REPORT JAFFREY NH YEAR ENDING 2008

		Le	vy for Year of						
DEBITS		thi	s Report	Prior Levies		Prior Levies		Prior Levie	
Uncollected Beg. Year			Year		Year	Year		Year	
			2008	2007			2006		2005
Property Tax	3110		XXXXXX	\$	654,059.35				
Downtown TIFT	3110		XXXXXX	\$	30,316.62				
Stonebridge TIFT	3110		XXXXXX	\$	24,102.25				
Land Use Change Tax	3120		XXXXXX			\$	5,500.00		
Yield Tax	3185		XXXXXX	\$	17,787.48				
Water	3189		XXXXXX	\$	222,171.84	\$	691.23	\$	367.43
Sewer	3189		XXXXXX	\$	228,663.32	\$	8.75		
Taxes Committed This									
Year Description Tour	0440	¢	44 400 055 00	-		-		-	
Property Tax	3110	\$	11,130,255.00						
Downtown TIFT	3110	\$	578,599.59	<u> </u>					
Stonebridge TIFT	3110	\$	371,510.00						
PSNH Property Tax	3110	\$	87,886.00						
Land Use Change Tax	3120	\$	60,388.00						
Yield Tax	3185	\$	8,750.49						
Excavation Tax @ .02 Yd	3187	\$	2,276.81						
Water	3189	\$	784,833.02		2,524.12	\$	2,520.00	\$	1,656.00
Sewer	3189	\$	777,105.90	\$	1,871.10	\$	2,425.50		
Boat		\$	11,450.25						
Overpayment									
Property Tax	3110	\$	14,250.87	\$	13.50				
Water	3189	\$	2,736.51						
Sewer	3189	\$	834.66						
Refunds									
Property Tax	3110	\$	29,358.15	\$	1,520.71				
Downtown Tif'd	3110	\$	2,016.00						
Water		\$	10.50						
Sewer		\$	11.25						
Interest - Late Tax	3190	\$	10,396.21	\$	40,089.47	\$	322.83	\$	53.50
Total Debits		\$	13,872,669.21	\$	1,223,119.76	\$	11,468.31	\$	2,076.93
				Pag	ge 1				


TAX COLLECTOR'S REPORT TOWN OF JAFFREY YEAR ENDING 2007

		YEAR ENDIN				
Remitted To Treasurer		2008		2007	2006	2005
Property Tax	\$	10,132,953.99	\$	394,168.32		
Downtown TIFT	\$	508,139.00	\$	12,540.62		
Stonebridge TIFT	\$	317,363.42	\$	24,102.25		
PSNH Property Tax	\$	35,026.00				
Land Use Change Tax	\$	49,488.00			\$ 5,500.00	
Yield Tax	\$	7,853.18	\$	-		
Interest (include Lien Conversion	\$	10,396.21	\$	40,091.21	\$ 322.83	\$ 53.50
Excavation Tax @ .02 Yd	\$	2,276.81				
Water	\$	706,833.48	\$	220,079.71	\$ 3,147.23	\$ 2,023.43
Sewer	\$	683,108.52	\$	212,872.41	\$ 2,434.25	
Boat	\$	11,450.25				
Conversion to Lien (principal only)		· · · · ·	\$	311,332.33		
Overpayments	-					
Property Tax			\$	1,733.71		
Water			\$	309.24		
Sewer			\$	65.10		
Abatements Made						
Property Tax	\$	28,097.00	\$	2.93		
Downtown TIFT	\$	16,661.59				
Yield	\$	66.86	\$	305.33		
Water	\$	21,195.43	\$	3,023.49	\$ 62.00	
Sewer	\$	19,382.34	\$	1,211.33		
Current Use	\$	10,900.00				
Uncollected Taxes - EOY #1080	-					
Property Tax	\$	1,012,813.03				
Downtown TIFT	\$	55,815.00				
Stonebridge TIFT	\$	54,146.58				
PSNH	\$	52,860.00				
Yield Tax	\$	830.45				
Water	\$	59,551.12	\$	1,281.78	\$ 2.00	
Sewer	\$	75,460.95				
Total Credits	\$	13,872,669.21	\$	1,223,119.76	\$ 11,468.31	\$ 2,076.93
			D .			
			Pa	ge 2		

- Tax Collector -

TAX COLLECTOR'S REPORT TOWN OF JAFFREY YEAR ENDING 2007

	Las	st year's Levy		Prior Levies		Prior Levies
Undredeemed Liens Balance at Beg. Of Fiscal year			\$	90,572.04	\$	27,932.03
Liens executed during Fiscal Year	\$	332,374.21				
Interest & Costs Collected (After Lien Execution)	\$	11,944.56	\$	12,882.10	\$	11,997.28
Total Debits	\$	344,318.77	\$	103,454.14	\$	39,929.31
Remitted to Treasurer		st year's Levy		Prior Levies		Prior Levies
Redemptions	S	159,892.46	\$	49,233.59	\$	23,095.55
	Ψ	109,092.40	Ψ	+3,200.03	Ψ	20,000.00
Interst & Costs Collected (After Lien Execution)		44 0 4 4 50		10 000 10		44 007 00
#3190	\$	11,944.56	\$	12,882.10	\$	11,997.28
Abatements of Unredeemed Liens						
Liens Deeded to Municipality						
unredeemed Liens Balance EOY #1110	\$	172,481.75	\$	41,338.45	\$	4,836.48
				100 101 11		
Total Credits	\$	344,318.77	\$	103,454.14	\$	39,929.31
	-					
	Pag	ge 3				



- Treasurer's Report -

For the Period of January 1, 2008, to December 31, 2008

RECREATION REVENUE FUND

Balance as of January 1, 2008 Income Interest Bank Fee Credit	25,410.00 83,247.25 76.19 .00
	108,733.44
Expended (Town of Jaffrey) Returned Checks Bank Fee	\$77,823.01 35.00 8.57
Balance as of December 31, 2008	30,866.86
BONDS AND SECURITY ACCOUNT	
Balance as of January 1, 2008 Income Interest	\$12,444.03 5,400.00 35.43
	17,879.46
Expended (Released Security Deposits)	\$2,645.05
Balance as of December 31, 2008	15,234.41
HELD EVIDENCE ACCOUNT	
Balance as of January 1, 2008 Income Interest	\$7,797.97 4,000.00 20.70
	\$11,818.67
Expended	00.00
Balance as of December 31, 2008	\$11,818.67
JAFFREY CONSERVATION FUND	
Balance as of January 1, 2008 Income Interest	\$155,491.23 12,209.44 3,614.90
	\$171,315.57
Expended	\$151,160.15
Balance as of December 31, 2008	\$201,155.42

- Treasurer's Report -

IMPACT FEE ACCOUNT

Balance as of January 1, 2008 Income Interest	\$90,745.18 21,802.61
	\$112,724.74
Expended	\$34,850.00
Balance as of December 31, 2008	\$77,874.74
D.A.R.E. PROGRAM	
Balance as of January 1, 2008 Income Interest	\$388.47 .00 <u>.95</u> \$389.42
Expended	\$0.00
Balance as of December 31, 2008	\$389.42
JAFFREY EQUITABLE SHARING FUNDS	
Balance as of January 1, 2008 Income Interest	\$1,979.98 .00 <u>4.89</u>
	\$1,984.87
Expended	\$0.00
Balance as of December 31, 2008	\$1,984.87

Respectfully submitted,

Sandra M. Stewart Treasurer

- Alice Poole Fund -

During the year 2008, the Alice Poole Fund Committee has met on a regular basis and has been busy working with the elderly and needy residents of our community.

Again this year we made contributions to the annual Santa's House, and Jaffrey Food Pantry. We contributed to the Good Shepherd Birthday Fund and re-newed magazine subscriptions for that home. We also gave, for the first time in several years, three new student loans for Conant High School students going off to college.

We sponsored fourteen young children at the AIM summer camp offered by the Jaffrey Recreation Department.

Elderly residents were remembered with small gifts during the year. Gift certificates were purchased at Wal-Mart and at our local grocery stores and were distributed during the Holiday Season and at other times during the year.

Also this was the second year that we have received donations from private individuals in memory of deceased loved ones or in one case a matching donation from a local employer.

As usual, The Alice Poole Fund Committee continues to spend all of the interest received from the Alice Poole Fund Trustees in accordance with the will of Alice Poole.

We feel that we have had a very busy and rewarding year.

Randyl P. Cournoyer, Jr. Chairman Judith L. Roberts, Treasurer Cynthia E. Hamilton Sheila Girbach Jeannelle Moore

- Alice Poole Fund Financials -

Beginning Balance, January 1, 2008		156.62
Receipts: Donations Student loan repayments Trustees of Trust Funds Total of Receipts Total:	1,000.00 0.00 9,120.94	10,120.94 10,277.56
Disbursements:		
Aid to families (gift card purchases) Aid and gifts to elderly	5,770.00	
(cash gifts & donations) Bookkeeping supplies, stamps,	2,305.90	
cards, etc.	102.00	
Student Loan	1,800.00	
Total Disbursements		9,977.90
Ending Balance, December 31, 2008		299.66
Total:		10,277.56
Respectfully Submitted		

Judith L. Roberts, Treasurer

Reports Boards, Commissions, and Committees



- Board of Selectmen -

This past year, the major event for our Town was the December ice storm. We all have stories to tell about damage, cold, power or lack of it, phones or not, food and friends. The most common conversation starter for weeks was: "How long did you go without power?" And this was usually followed by comments about how well our Town services performed. We note with pride and gratitude the work of our Fire Chief David Chamberlain and his volunteer firefighters, Police Chief Bill Oswalt and his officers, Randy Heglin and his DPW staff, Walt Pryor and the Rec. staff and the crews of the Jaffrey-Rindge Memorial Ambulance Service.

These people worked long hard hours in very difficult circumstances, often around the clock, to help us all get through this unique and dramatic event safe and sound. We are lucky to have such dedicated people and we owe them a huge debt of gratitude.

The rest of the year was one of quiet, steady progress on many fronts. The Community Center project, off Union Street, moved another step closer to completion with the acquisition of the last piece of land needed to complete the parcel for a future Community Center. This land, just under one acre, was owned by the state and the Town needed it in order to have the space for the Center as well as parking for the ball field. The Town successfully negotiated with the State and purchased the property. The plans for building of the Center are proceeding forward under a very active committee. The ball field was opened and had a very successful, busy year. The highlight, of course, was the Jaffrey-Rindge Rotary Club sponsored softball game between the staffs of Jaffrey and Rindge. Jaffrey won and holds the cup.

The new Waste Water Treatment Plant is nearing completion and is scheduled to open Spring '09. It is on time and slightly under budget. This is not often the case with such large scale municipal projects and is the result of close monitoring by DPW and or contractors. It will result in higher user fees and operating costs but it will be in compliance with state and federal regulations and it will result in a cleaner Contoocook River. We are hopeful that State will not cut the promised 30% grant funding for this plant. The economic crisis facing New Hampshire has forced a delay in funding for other such projects. We are not eligible until 2010, but have already been in contact with our Representatives and DES.

— Board of Selectmen —

Work continues on solving the environmental problems associated with the Elite Laundry site on Rt. 202. While much has been done to remove the contaminated soil, there are still issues which will require remediation and monitoring for years to come. Such activity will be the responsibility of the Town. We have been in discussions with State and Federal officials and our plan is to tear down the buildings this spring, clear the land and then sell off three of the four lots. The proceeds will go to help cover the yearly cost to mitigate and monitor the remaining pollution. Once we have the system in place, the three lots could be sold with the new owners held harmless of any potential liability.

As required by DES and approved at Town Meeting in 2005, the Town has installed redundant wells at Turnpike and Contoocook well sites. Work continues on completing the Town's third well off Squantum Road and we expect to be able to bring it on line next year. In conjunction with the 3rd well, the Conservation Commission received endorsement at Town Meeting to purchase a conservation/water quality easement to the "Grey Goose Farmland" to protect the water quality of the subsurface aquifer and down gradient public wells. Funding was from the Conservation Fund; execution of the due diligence and a baseline survey of the existing natural features came via the Conservation Commission.

The Town has hired Gomez & Sullivan to complete a hazard analysis to verify the hazard classification of the Main Street Dam. In addition the firm will complete emergency operations and flood inundation mapping and update the Town's Operation and Maintenance plan for the dam. The Town is currently soliciting proposals to repair and/or replace the gate and gate mechanisms on the dam.

The Department of Public Works has prepared a report detailing several possible options for providing fire protection to the Stone Bridge TIFD. This report is presently under review by the Town's Economic Development Committee.

The Board greatly appreciates the work of our Town employees, the many committee volunteers and the support of the community.

G. Clay Hollister, Chairman Franklin W. Sterling, Jr. Donald A. MacIsaac

- Town Moderator -

It is my pleasure, once again, to report to you, the voters of the Town of Jaffrey. In 2008 there were four elections held at our "new" location, the Veterans of Foreign Wars Post 5613 facility on Hathorn Road, just off Route 202. In January we had the much - heralded Federal Primary; in March the election for municipal and school offices; the Federal and State Primaries were held in September and, of course, the Federal Election in November at which almost 3,000 votes were cast. Due to unfortunate circumstances I was unable to be present on Election Day. However the event was very well- managed because of good prior planning, excellent cooperation from all of the supporting departments and our hosts, and the superior efforts of our moderator pro-tem, Jeanne LaBrie. I am so very proud that we in Jaffrey reflect the philosophy of our Secretary of State William Gardner in affirming that the election process employed in New Hampshire is beyond reproach. I have recommended to the Selectmen that we continue to have our elections at the VFW and that we utilize Pratt Auditorium for the recessed business portion of our annual Town Meeting. Special thanks to Assistant Moderator at Town Meeting Phil Cournoyer, The Jaffrey Chamber of Commerce, Jaffrey Department of Public Works, The Jaffrey Police Department, Dawn Oswalt, Parks and Recreation, Steve Rigopoulous of Steve's Lettering, Rob Stephenson, Roy and Nancy Stone, to the Supervisors of the Checklist, the folks at the VFW, our dedicated volunteer election officials, and to our Town Clerk Maria Chamberlain who makes it all work.

Respectfully submitted,

Marc P. Tieger, Moderator Town of Jaffrey THE CEMETERY COMMITTEE was established in 1991 to advise the Town on the operation, maintenance and preservation of Jaffrey's public cemeteries: Conant, The Old Burying Ground, Cutter, Cutter Extension and Phillips-Heil (also the inactive cemeteries, Village and Smallpox). It is composed of representatives of the American Legion and Veterans of Foreign Wars, the Historical Society, Cournoyer Funeral Home, the Board of Selectmen and three appointed Members at Large. Town employees Randy Heglin, Rick Forcier and Peachie Chalke assist the Committee in its work.

						Old
			Phillips	-	Cutter	Burying
Available Lots:	Conant	Phillips	Heil	Cutter	Extension	Ground
Burial (double)	352	0	80	0	29*	0
Cremation	23	21	30	0	131*	0
Sale of Lots:						
Burial (double)	3	0	0	0	0	0
Burial (single)	0	0	0	0	0	0
Cremation	0	0	0	0	0	0
Burials:						
Full	2	0	0	2	1	0
Cremation	3	2	0	4	0	4
Disinterment	0	0	0	0	0	0
*Section I only.						

CEMETERY STATISTICS FOR 2008

During 2008 the Committee met six times with Town staff to discuss operation, budget and maintenance issues, to participate in work sessions or to undertake inspections and cleanups. Each cemetery is overseen by a member of the Committee. This oversight involves inspecting the cemetery from time to time and reporting on conditions and problems at Committee meetings.

A Cemetery Trees Fund was established at the 2007 Town Meeting. At last year's Town Meeting, \$3,000 was added to the original \$5,000 (and \$500 in private contributions). The present balance is \$8,624. This fund has paid for the removal of a very large dead maple tree in the Old Burying Ground. Treework is planned for this Spring at Phillips-Heil and Conant Cemeteries.

This past Fall, repair to headstones and lot curbing in Conant and Cutter

— Cemetery Committee —

Cemeteries was undertaken by the Kaufhold Family Memorials & Stone Works of Peterborough. Additional stone straightening was also done by volunteers, mainly in the Old Burying Ground.

Phase III of the volunteer effort of restoring the iron fencing surrounding John Conant's grave at the cemetery named for him was undertaken by members of the Committee and others. Two sections were scraped and partially painted. With luck this project will reach the half-way point in 2009. Anyone wishing to help out for a two- or three-hour work session should contact a member of the Committee.

On November 13th the Committee and Public Works staff visited all active cemeteries and removed all unauthorized materials from gravesites. This was preceded by newspaper advertisements and signs posted at each cemetery. This is now done annually after October 31st.

Residents and lot owners are reminded that the Town's Cemetery Rules & Regulations and A Guide to the Public Cemeteries of Jaffrey are available from the Department of Public Works and on the Town website at http:// town.jaffrey.nh.us.

The Ice Storm of December 11th & 12th resulted in many tree branches coming down in all the Town's cemeteries. At least two headstones were broken at the Old Burying Ground and one at Phillips-Heil. Portions of the fencing at Conant were damaged. A considerable amount of cleaning-up will be required when conditions permit.

The contract for maintaining Jaffrey's cemeteries and other public spaces was advertised in December. The Committee looks forward to working with the winning bidder.

The Committee thanks those volunteers who have shown an interest in Jaffrey cemeteries by devoting their time and attention to their care and maintenance over the past year.

And lastly, the Committee looks forward in 2009 to 1) improving cemetery record keeping including computerization; 2) continuing the restoration of the iron fencing around John Conant's grave; and 3) finding ways and means to remove several aged trees posing a hazard in the Old Burying Ground and to maintain and replace trees in the Town's other cemeteries.

The ball field has been used consistently and the concession stand's foundation has been poured and will be completed this spring.

Last year you voted to purchase from the State, the land on which the Community Center is to be built. Thank you one and all!!

Now to finish this project we need the building. The building will fit on the land purchased from the State.

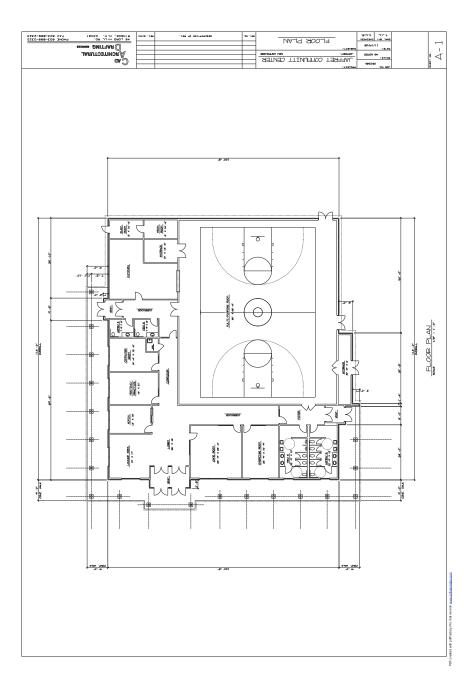
This year we have continued to tweak the plans. We have elevation designs for the building and are working on structural designs.

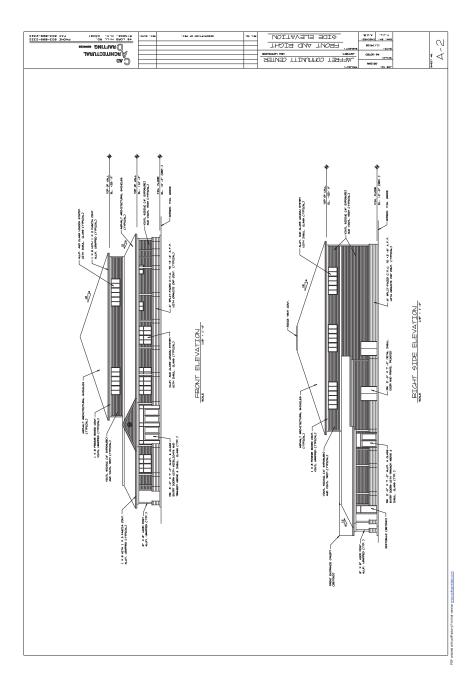
We are presently developing operational costs and plan to contact energy auditors, are applying for grants, will begin fund-raising events and hope to talk to contractors and seek bids.

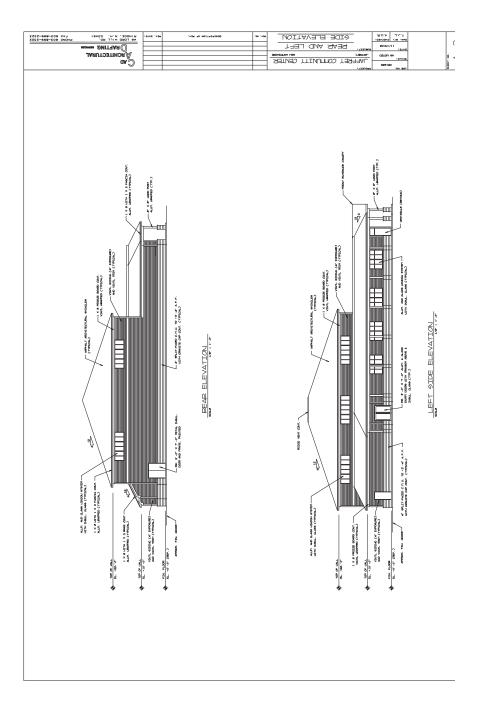
We will keep the public informed with some informational meetings and continue to ask for your input.

Following are a front elevation design and a floor plan. Please call me or any member of the committee for any concerns, ideas or desire to help.

Susan Leach, Chairman







The Conservation Commission was established in accordance with Revised Statutes Annotated (RSA) 36-A for the proper use and protection of Jaffrey's natural resources and watersheds. The Commission provides a focal point within the town and its government for environmental concerns, joined in 2007 by the Energy Committee. The Commission may advise the Planning Board and other local bodies on conservation matters. The Commission may act more directly to protect natural resources by acquiring land, either outright or through easements, with the approval of the Selectmen. The Commission may then manage these conservation areas. The Commission also manages designated town forests.

2008 was a busy and productive year for the Jaffrey Commission. Much was accomplished; and several initiatives launched in 2008, or earlier, are sufficiently advanced that they should be completed by Town Meeting in March 2009. Among the highlights:

The Commission completed purchase of a conservation easement on 56 acres of meadow and woods off Squantum Road known as Gray Goose Farm. This property is a watershed vital to protecting the aquifer that sustains the existing town well and a prospective new town well on its downside. The Commission also funded a baseline survey documenting the property's natural features. When completed, in January 2009, the survey will assist the Commission in its annual monitoring of the property to ensure future compliance with terms of the easement. To the best of our knowledge, this is the first time that the Commission will assume responsibility for managing an easement on behalf of the town.

- The Commission completed its management plan for the new Cheshire Pond Conservation Area (CPCA), the 66-acre parcel purchased by the Commission in 2007. This property also protects a large aquifer on which much of the town's water supply depends, while protecting water quality and fish habitats of the Contoocook River and Cheshire Pond and providing recreational opportunities close to the town center. The product of a lengthy process of public deliberation, the management plan lists permitted and not permitted uses; it may be found on the town website.
- Most importantly, the Commission expects to complete, at long last, Jaffrey's first Natural Resource Inventory (NRI) in February 2009.

This has been a major preoccupation in 2008, especially working with the contractor on preparation of maps locating natural features of significance. Completion of the report will be accompanied by a public rollout. It is hoped that the NRI will serve as a strong foundation for deliberation, in 2009 and beyond, concerning the town's priorities in land preservation and potential new ways of funding land acquisition. When finalized, the NRI will be posted on the town website.

An important responsibility is assistance to property owners. The Commission regularly reviews and signs off on citizen applications to the NH Department of Environmental Services (DES), and this often involves extensive discussion with owners concerning options and a preferred course of action. There were eight such instances in 2008, ranging from wetlands crossings to tree removal and placement of a retaining wall. Additional cases entailed possible violations. The Commission also deliberated with the Selectmen on issues ranging from rights of public access to land coming under easement to the status of a wilderness road no longer in use and repeal of a 1987 ordinance restricting the discharge of firearms. Similarly, it sent advisory letters to the Planning Board and Zoning Board on several proposals having environmental impact, the most significant of which urged upholding the wetlands ordinance in a case involving shore frontage requirements.

In a development having broad implications, the Commission in 2008 began interacting with citizens and officials in neighboring towns, mostly to protect lands whose ecosystems cross town lines and/or comprise a contiguous expanse of unfragmented wilderness. The Commission encouraged initiatives in Dublin and Peterborough that have a direct bearing on land in Jaffrey. The Commission also advised its counterpart in Peterborough on pitfalls to avoid in doing a natural resource inventory, and it shared project documents on Jaffrey's NRI with the Selectmen of Troy. Inter-town collaboration is likely to expand in the future, something the Commission views as a definite plus for all concerned.

In 2008, as in previous years, the Commission contributed to Riverfest, manning a booth with maps and photographs of interest, plus informational handouts on watersheds, pressures on land, ticks and wildlife-related diseases. The Commission also sponsored a nature walk in Children's

Woods led by Paul St. Pierre. Again this year the Commission provided scholarship support for two Jaffrey students to attend Camp Wildwood, an educational program in Rindge sponsored by Mass Audubon.

Other developments of note include arranging with the Town Clerk to ensure that any conditions in DES-approved projects are brought to the attention of the Building Inspector so that he can monitor compliance, and clarification with the Town Manager of what is and is not permitted under the new Right-to-Know Law concerning use of email communications in the conduct of the Commission's work. The latter is one of several initiatives to streamline operations. Others include improved management of the Conservation Fund, specifically with regard to tracking revenues, commitments, and expenditures associated with different projects; centralization of project files at the Town Offices to bring previously disparate documents (surveys, appraisals, environmental assessments, deeds, etc.) together and thereby facilitate ease of access; posting more materials of public interest on the town website and keeping them current; and otherwise enhancing visibility and accountability to the larger community.

The Commission held its first-ever retreat in April, facilitated by Brenda Bhatti. Members of the Commission also attended the annual "Saving Special Places" symposium, which brings together leading conservation organizations throughout New Hampshire, and six other conferences in 2008. Subject matter covered in these meetings include the state's Wildlife Action Plan, changes to the Shoreland Protection Act, the new round of Moose Plate grants, and requirements of the updated Right-to-Know Law passed this year. Especially valuable was a "Land Conservation Leadership Training Program" sponsored by The Monadnock Conservancy (MC), the Society for the Protection of New Hampshire Forests, and other organizations, which featured five three-hour sessions from October to December on easement acquisition and management, the work of land trusts, outreach to landowners, selection criteria, and program evaluation. This training program will culminate in a "Land Summit" of towns in the Monadnock region at the end of January 2009, followed by extension of MC's Community Conservation Partnership to towns south and east of the mountain, potentially including Jaffrey.

As we enter 2009, the Commission is working on an action plan to enhance public access to and enjoyment of the Cheshire Pond Conservation Area. A similar effort is underway to improve the Commission's management of Children's Woods, including possible creation of a school-based conservation corps for trail maintenance and ecological studies. Clarification of the Commission's responsibility for managing other town forests is also on the agenda, as is the possibility of using "Leave No Child Inside" legislation to leverage funding that could link easements, farmland, and other open space to educational opportunities for children. The Commission has also begun to examine offering support to other organizations whose conservation work on the ground – for example, protecting Jaffrey's lakes and ponds from invasive species of exotic aquatic plants – is of clear benefit to the town.

Looking ahead, completion of the NRI is an opportunity for Jaffrey to think more ambitiously and plan more consciously for land preservation in the years ahead. Among the options for consideration are the following:

- Establishment of an Open Space Committee comprised of town officials and citizens to prioritize lands for protection and to develop a strategy of engagement with owners of high-value conservation property. Negotiations are currently underway to place easements on several strategically located properties in Jaffrey, making it all the more important that the town's own priorities come into play.
- Creation of a Land Acquisition Capital Reserve Fund to enable purchase of high-value land when on the market and possibly to secure easements on land remaining in the same hands. The Conservation Commission's ability to pursue these objectives via the Conservation Fund has been greatly diminished by recent purchases (CPCA and Gray Goose; total of \$340K) and by the loss of 50% of timber cut revenues in the coming decade. Projecting past revenues from timber cuts to this time period suggests an aggregate loss to the Conservation Fund of \$122.2K between 2008 and 2018. The Conservation Fund currently has only \$7.6K in uncommitted funds available for discretionary spending. Revenues from the Land Use Change Tax will help; but they have averaged only \$40.7K per year over the past six years, an annual flow insufficient to permit costly acquisitions more than once or twice a decade.
- Participation in The Monadnock Conservancy's Community

Conservation Partnership to access professional advice and organizational capacity, augment available resources, share cost burdens, and coordinate with adjacent towns participating in the Partnership.

Transitions: The Commission bade farewell to Brenda Bhatti in 2008. Brenda was a long-time member, chair, resident expert, and friend whose vision, skill, and tenacity brought the Commission to new heights of achievement. She is now applying her extraordinary energy to the preservation of Jaffrey's farmland. The Commission welcomed Patricia T. Weiner as a new Alternate Member, and her presence has already been felt in a most positive way. Joining the Commission's deliberations in 2008 as the Selectmen's Representative is Donald A. MacIsaac. Don's guidance and advice have been very helpful in reality-checking ideas big and small. Another welcome resource is Jo Anne Carr, whose arrival in August as the town's Director of Planning and Economic Development has been of tremendous benefit to the Commission. An internal development of significance is the willingness of Carolyn D. Garretson to replace Brenda Bhatti as the Commission's Financial Officer, in which capacity she has already made huge contributions in a short time.

Respectfully submitted,

James R. Bearce Nora Barton Bryant John O. Field, Chair Carolyn D. Garretson William J. Graf Ronald H. Rogstad, Alternate Patricia T. Weiner, Alternate

- Economic Development Council -

The Economic Development Council (EDC) is made up of business people, community leaders, and local residents with an interest in promoting the economic vitality and growth of Jaffrey.

Two key projects have been completed this year, the Downtown Traffic Study and the Stone Bridge TIFD Fire Protection Alternatives Analysis. The Feasibility Study for the Route 202 "dogleg" based on the earlier report and consensus on the preferred alternative assesses existing conditions and environmental constraints for potential locations of a river crossing south of Main Street. The full report is available on the Town website. The Stone Bridge Fire Protection Study presents several alternatives and cost estimates for construction, and operation and maintenance for potential water supply systems to the TIF District. This report is available through the Economic Development Office.

The Tax Increment Financing Districts have provided funding for several important projects in the Downtown and Stone Bridge districts which are summarized below.

TEAM Jaffrey	\$30,000	Team Jaffrey Support – administration
Community Center Bond	\$27,175	Bond for the land purchase and building demolition at the Community Center Ballfield Site.
Community Center Planning	\$10,000	Architectural design for Community Center and survey work.
Community Center Land Purchase	\$35,000	Land Purchase for an additional parcel from the state bordering the ballfield.
Pedestrian Enhancements	\$10,000	Pedestrian Enhancements are ongoing sidewalk repairs and improvements.
Sidewalk Plow	\$40,000	Purchase of a sidewalk plow – cost shared through DPW budget.
Downtown Traffic Study	\$22,800	The Downtown Traffic and Intersection Improvements for the "dogleg" report is complete, pending final public meeting.
Downtown Dam	\$60,000	The Downtown Dam assessment and repair work will be ongoing through FY 09.
Administration	\$6,000	Economic Development administration costs
Expenses:	\$240,975	Note any unexpended funds or revenues not anticipated at the onset of the fiscal year are returned to the General Fund.

Downtown Projects:

- Economic Development Council -

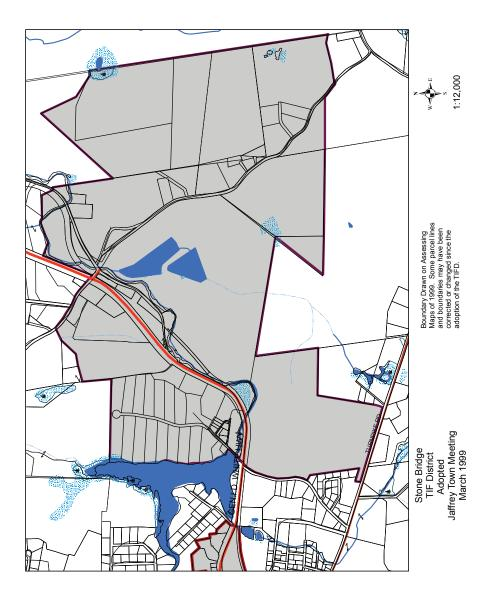
Stone Bridge Projects:

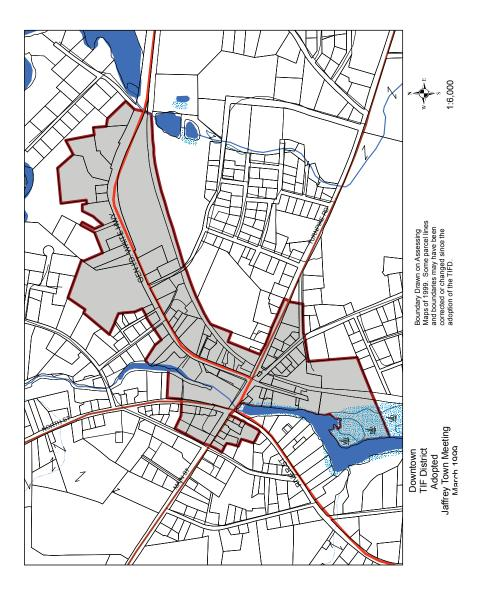
Bridge Bond	\$63,931	Bond payments for the intersection improvements at the Old
		Sharon Road and Route 202 intersection.
Cistern Work	\$16,000	Projects not complete: retaining wall for support of the cistern in
		place.
Water Main	\$60,000	Water Main alternatives analysis data collected in-house, peer
(Design)		review for cost estimates and engineering complete.
Administration	\$6000	Economic Development administration costs.
Expenses:	\$145,931	Note any unexpended funds or revenues not anticipated at the
		onset of the fiscal year are returned to the General Fund.

We look forward to the coming year and the opportunities it will present as we proceed with ongoing projects and begin new initiatives to help sustain Jaffrey's economic vitality.

Respectfully submitted,

Jim Dumont (Chair), Steve Walker, Steve Krause, Don MacIsaac, Kathy Batchelder, Jo Anne Carr (Staff)





- Energy Committee -

At its November 20, 2008 meeting, the Jaffrey Energy Committee adopted comprehensive By-Laws to govern its operations. The purposes to be served by the Committee are set forth in Article II of the By-Laws as follows:

"The Jaffrey Energy Committee, acting as advisor to town officials, the schools, businesses and residents on energy matters, will seek to encourage energy conservation and sustainability (and to save money wherever possible) through the wise use of energy, giving special attention to minimizing carbon dioxide emissions, fossil fuel dependency, and wasteful energy consumption while maximizing clean renewable energy use.

"Among numerous critical energy challenges and opportunities, the Committee shall advocate:

- Reduction of energy and environmental waste through smart recycling.
- Reduction of carbon and other harmful fuel emissions through technological innovations and through shifts to alternative energy sources that minimize fossil fuel dependency.
- Reduction of costs of residential, commercial and town lighting through elimination of unnecessary lighting, use of low energy lighting sources, and good lighting management practices.
- Reduction of heating and air conditioning costs in buildings by maximizing energy conservation and efficiency and other performance factors.
- Increase of energy efficiency through reformed building and property development codes.
- Collaboration with other local, state and national organizations, including other town energy committees, to advance the above-stated purposes."

Members of the Committee now include Richard Ames (Chair), Doug Clayton, Margaret Dillon, Ed Surprenant, Andy Jones, Bonnie Mitchell, Rob Stephenson, Douglas Starr and Harry Young (Vice-Chair). The Committee encourages all those interested in participating in the work of the Committee to contact its Chair for further information.

Waste and inefficiencies in the Town's street lighting system have been a principal focus of the Committee in 2008. The Town's ad hoc Street Lighting Committee, established by the Selectmen in late 2007 with a mandate to "study the town's lighting to save money and reduce global - Energy Committee -

warming" and chaired by Energy Committee Vice-Chair Harry Young, has adopted the following draft statement of the principles and criteria that it believes should guide the Town's consideration of its street lighting needs:

Draft Guiding Principles

Provide Needed Lighting: Impelled by critical public safety and community concerns, the Committee is seeking to ensure that the Town of Jaffrey has an aesthetically appropriate street lighting system sufficient to meet the needs of its residents.

Conserve Energy: Impelled by critical global warming and energy security concerns, the Committee is seeking to reduce, to the maximum extent feasible consistent with the Town's street lighting needs, the energy consumed by particular streetlights and by the Town's entire street lighting system.

Save Money: Impelled by critical Town budget and tax burden concerns, the Committee is seeking to reduce, to the maximum extent possible, the recurring and long-term costs of the Town's street lighting system.

Draft Guiding Criteria

Intersections: In general, there should be streetlights sufficient to signal the location of each intersection of major public roads where there is significant vehicular traffic.

Sidewalks: In general, there should be streetlights sufficient to illuminate sidewalks in densely populated areas where there is significant pedestrian movement.

No Wasted Light: The light provided by each street light should be no more than what is necessary to accomplish its purpose, should not illuminate the night sky, and should not shine into neighboring windows or yards.

Energy Efficient Lighting: The Town's new street lights should be state-of-the-art in terms of the light (lumens) provided per watt of energy consumed and in terms of their long-term durability and maintenance needs.

Consistent Lighting: In general, there should be one consistent type of street light, providing light of the same color (whether yellow-looking as in high pressure sodium lights or white-looking as in metal halide lights), used throughout Town."

- Energy Committee -

The ad hoc Street Lighting Committee has completed a comprehensive survey of all of the Town's streetlights. Preliminary recommendations for change have been formulated, providing for (1) removal of 88 of the Town's 228 streetlights, (2) replacement of all remaining lamps outside of the Historic District with energy efficient metal halide lamps (each rated at 50 watts and 4000 lumens), and (3) keeping for now the existing 13 specialized lights in the Historic District (pending further review). Significant monetary and energy savings are expected if this preliminary plan, after further review with Town officials and citizens, is accepted and implemented by the Town. The ad hoc Committee fully expects that some changes in its recommendations, both for keeping and for removing particular streetlights, will prove necessary as the review process proceeds.

Respectfully submitted for the Jaffrey Energy Committee by,

Richard Ames, Chair Harry Young, Vice-Chair



- Historic District Commission -

The Jaffrey Historic District Commission was established by the citizens in 1969 to safeguard the heritage of Jaffrey Center by a) preserving a district that reflects elements of its cultural, social, economic, political and architectural history, b) conserving property values in the district, c) fostering civic beauty, and d) promoting the use of an historic district for the education, pleasure and welfare of the citizens.

In the year 2008, the Historic District Commission met 8 times to discuss business relating to the Commission's ordinance to "regulate the construction, alteration, painting, moving, demolition, or use of the structures and places" within the district. During the year two formal applications were filed:

Application No. 91 – Hampsey & Grenier Associates LLC - 371 Main Street, within the Historic District with Town water – The Applicant proposes to operate a real estate office within a residential district – APPROVED

Application No. 92 – Robert B. Stephenson – 347 Main Street, within the Historic District with Town water – The applicant proposes to re-roof the main house with red cedar shingles (as present) or with yellow pine shingles, rebuild both chimneys from below the roof, and remove the dormer on the west roof and deck prior to re-roofing – APPROVED

The Commission has expanded its focus outside the Jaffrey Center Historic District to the town as a whole through Jaffrey's participation in the Certified Local Government (CLG) program, a nationwide effort of the National Park Service that is administered by the NH Division of Historical Resources in Concord. The project of the web-based historical and cultural resources interactive database for the Town of Jaffrey (funds granted by the 2007 CLG application) has been undertaken by Robert B. Stephenson and Sean Driscoll. The website address is www.jaffreyhistory. org. The 2008 CLG application was submitted and funds approved for the completion of a Survey Area Form of Squantum Village, the earliest settlement (1740s) in the Jaffrey Township, by a certified Preservation Planner.

Three members of the Commission attended the Heritage and Historic

- Historic District Commission -

District Commission Training held in Lawrence Barn, Hollis, NH, in March 2008, as well as one member attended the forum on cellar holes at the Harris Center for Conservation Education.

The Town of Jaffrey Street Light Committee has been in conversation with the Commission regarding the requirements for the Jaffrey Center Historic District.

The Commission cosponsored the annual event of a reading of the Declaration of Independence on July 4th at the Meetinghouse which was well attended by Jaffrey residents as well as many people from surrounding towns.

The Commission would like to extend its sincere thanks to the residents and neighbors of the District for cooperating and considering the impact any changes to their houses might have on the overall character of the Historic District.

The Commission would like to thank the Selectmen's Meetinghouse Committee for the continuing coordination and ongoing restoration of the Meetinghouse.

All residents are reminded that the Historic District Commission's regular monthly meetings are held on the first Thursday of the month at 7pm. Winter meetings are in the Town Office; summer meetings are in the Meetinghouse.

Respectfully submitted, Janet S. Grant, Chairman Rep. Karen Nadeau, Vice Chair Christine Pedott, Secretary Teresa Sargent Tom Rothermel

Robert Deschenes, Planning Bd. Franklin Sterling, Selectmen's Rep. Richard Ames, Alternate John Minteer, Alternate Neil Ritter, Alternate - Library Treasurer -

Checking Account Balance on hand January 1, 20	008	\$7,864.26
Income		
Wetherell Fund	\$15,000.00	
Town Trust Funds	\$ 6,905.85	
Gifts/Grants	\$ 751.93	
To Replacements Account	\$ 879.75	
From Other Library Funds		
Jean Bradford Page Fund	\$ 750.00	
Total Income Including Balance	\$32,151.79	
Expenditures		
Reimburse Town of Jaffrey	\$25,000.00	
From Replacements Account	\$ 750.21	
Library Programs & Materials	\$ 1,409.61	
Total Expenditures	\$27,159.82	
Balance on Hand December 3	1, 2008	\$4,892.04
Library Funds		
Joon Prodford Dago Fund	\$28,076.22	\$22,544.43
Jean Bradford Page Fund Bean Reading Room Fund	\$10,023.08	\$ 8,277.01
Wetherell Fund	\$664,086.28	\$539,340.09
Harrison Tweed Blaine	ψ00 4 ,000.20	ψ557,540.07
Mem. Fund	\$ 1,712.31	\$ 1,414.02
Marian Houghton Mem. Fund		\$ 2,687.51
Marian Houghton Meni. Pund	ψ 3,23τ.τ3	φ 2,007.31
Totals	\$707,152.34	\$574,263.06
Respectfully submitted by:		

Carolyn Jalbert Library Treasurer

- Library Trustees -

During 2008 the library saw usage increases in all areas of our collection resulting in an overall increase of 12% in our circulation. The use of the public access internet also showed a substantial increase of 44%. More and more of our patrons are using these computers to perform job searches and submit resumes. We also provide wireless access for those of you with laptop computers.

Encouraging reading in our younger users is a high priority at the library. Our staff visits area daycare and preschool facilities to offer our resources and services. We have extended an invitation for school classes to visits the library and we have met with success. The number of class visits from Jaffrey Grade School grew from 114 to 136 in 2008.

The annual Summer Reading Program encouraged kids to "Get a Clue @ your Library". 146 kids read and listened to books for a total of 2,638 hours! Mr. Phil returned as our kick-off event with magic and storytelling on the library lawn. Throughout the summer members enjoyed crafts, special presentation and our culminating event a mystery hunt on all three floors of the library.

Recorded books continued to be our most popular collection. We purchased new titles monthly and continue to be a member of the Downloadable Audio Program offered through the NH State Library. This program allows anyone with a Jaffrey library card the ability to download audio books to a computer, transfer them to an MP3 player or burn selected titles to CDs. There are thousands of titles and it's free with your library card. The web site is http://nh.lib.overdrive.com or you can click on the icon on the library website.

The Friends of the Library helped us by fund raising and by sponsoring various speakers, educational events, and the Summer Reading Program. This year they sponsored two performances funded with the help of the New Hampshire Humanities Council. In May we had an informative discussion by Allen Koop about the "White Mountain Huts: past and future". In September we filled the Cutler Memorial Building with "Songs of Old New Hampshire" performed by Jeff Warner. This program featured the songs of Lena Bourne Fish who lived in Jaffrey from 1917 until 1945. We plan to have Jeff back in 2009 so be on the look out for information later

- Library Trustees -

in the year. Both the Womans' Club and the Historical Society assisted in sponsoring these programs. Similar programs are planned for 2008. Our film series and our spring and fall book groups continue to draw crowds.

We have partnered with Team Jaffrey for several of their projects including the Winter Carnival and the Fairy House program. We continue to work with the Recreation Department by providing monthly craft programs to the AFTER program and by visiting camps during the summer to provide story hours. We have also increased our deposits of material to Good Shepherd Nursing and Rehabilitation Center to twice a month.

During the year, we receive many gifts and donations from community organizations and individuals. These gifts help us to add to our collection and expand our resources and we thank the community for their generosity.

In 2009, we look forward to providing you with service that meets your needs and we thank you all for your support.

Respectfully submitted, C. Tuesday Wright, Chair Carolyn Jalbert, Treasurer Elizabeth Shea

Richard Porter Mary Jo Marvin, Secretary

– Meetinghouse Committee –



THE MEETINGHOUSE COMMITTEE advises the Town on matters pertaining to the use and maintenance of Jaffrey's historic Meetinghouse.

The Meetinghouse served as a venue for many events between May and October: Amos Fortune Forum (seven free lectures), Monadnock Music (one free concert), Downtown Concerts (one relocation due to rain), Conant High School's 16th annual Shakespeare Festival, the 92nd annual First Church Fair, and nine weddings, the most ever in one season. Several Town boards and committees

met in the Meetinghouse one or more times, including the Board of Selectmen, Conservation Commission, Cemetery Committee, and the Historic District Commission. The Jaffrey Historical Society celebrated its 50th anniversary in the Meetinghouse and staged a well-received historical fashion show. A prayer meeting was held on September 11th, to our knowledge the first in the modern era. The Meetinghouse was the scene of numerous other meetings, school group visits, and gatherings throughout the year. The Committee along with the Jaffrey Historical Society, the Village Improvement Society and the Historic District Commission cosponsored the 8th annual reading of The Declaration of Independence on the 4th of July. The Meetinghouse was again full and the 38 volunteer readers did a marvelous job. All are invited to attend and participate.

The Committee made thorough inspections of the Meetinghouse on April 11th and November 10th. Between the two dates a variety of projects were undertaken, sometimes by members of the Committee and at other times by volunteers or contractors: Inspection and servicing of the Town clock (largely done by Charles Marvin); annual testing of the fire alarm system; and the usual touch-up interior painting, oiling of exterior stairs and ramps and minor plumbing and electrical repair.

For the third year a Christmas tree was installed on the Common and a lighting ceremony with caroling was held on December 7th.

– Meetinghouse Committee –

The major projects in 2009 will be the exterior painting of the east façade and continuing window work.

The calendar for next season is beginning to fill. Other than the usual events, four weddings have already been booked and Monadnock Music will introduce an extended Sunday afternoon series of ticketed concerts. These and other private gatherings benefit the Town through rental fees.

Respectfully submitted, Janet S. Grant G. Clay Hollister Robert B. Stephenson



- Monadnock Advisory Commission -

The Monadnock Advisory Commission was created by State Statute and is charged to advise and guide the Department of Resources and Economic Development on the management of State lands on Monadnock, Gap and Little Monadnock Mountains.

State law allows the Commission to accept donations. MAC is a primary funding source for search and rescue supplies and equipment.

Monadnock Manager Andrew Zboray (2000-2008) was promoted to a new position as the Assistant Regional Manager of the Great North Woods Management Area in August. Former Monadnock Assistant Manager Patrick Hummel was promoted to Park Manager in his place. A new Assistant Manager, Sue Tirrell began working in November. Since the resignation of Allison McLean, as Director of Parks, Ted Austin has been named to that position.

At the annual MAC meeting in November Manager Hummel reported on trail maintenance and major projects within Park headquarters and Gilson Pond. Much of this information was made irrelevant by the ice storm of December 11th. Monadnock State Park is now CLOSED to hikers and campers and will remain so indefinitely until areas can be cleaned up and trails made safe for hikers. Park staff is being assisted by personnel from the Division of Forests and Lands, SPNHF and officially trained volunteers. The Division of Parks website nhstateparks.org will have updates of progress made and note when areas are officially reopened.

Commission Members: Ann Royce, Chair- Jaffrey John Smith –Jaffrey Ernie Linders - Marlborough Polly Pattison – Marlborough Ed Germain – Dublin Betsey Harris – Dublin David Adams – Troy Donald Upton- Troy Robin Haynes - Fitzwilliam Official Representatives or Designees: Ted Austin – Director of Parks Ken Desmarais – Div. Forests & Lands Geoff Jones - SPNHF Patrick Hummel – State Park Manager George Bald – Commissioner of DRED

- Planning Board -

A total of 22 applications were submitted to the Planning Board during 2008:


- A. Site Plan
 - a. 11 site plan reviews were submitted (10 were approved, 1 was withdrawn).
- B. Subdivisions
 - a. 1 Open Space Development Plan, which is also known as an Innovative Land Use Plan was submitted (it was approved).
 - b. 2 minor subdivisions were submitted (both were approved).
 - c. 6 technical subdivisions were submitted (5 were approved, 1 is pending).
- C. Excavation
 - a. 1 Excavation plan (it was approved).

Looking forward to 2009, the Board will be completing the Downtown portion of the Master Plan update. For Town Meeting the Board has proposed amendments to Section V, 5.2, Areas and Setbacks for Buildings – All Districts and Section XIV, Signs.

Any resident with an interest in serving on the Planning Board should contact either the Planning Board or the Board of Selectmen.

Respectfully submitted,

Michael J. Shea, Chairman Edward Merrell, Vice Chairman Richard Grodin, Secretary G. Clay Hollister, Selectman's Representative Robert Deschenes Tom Doane John McCarthy Mark Kresge, Alternate James Moore, Alternate



TEAM Jaffrey is looking forward in 2009 to its tenth year as Jaffrey's Main Street program. The organization understands the importance of building on partnerships, continuing collaborations and appreciating the hard work of our volunteers. Jaffrey continues to be recognized as a National Certified Main Street Community, an honor we have had continually since our inception in 1999 and could not have done without the support of the town's population. To do this Jaffrey must meet the National Main Street

Center's 10 Standards of Performance.

In May 2008, Jaffrey was once again recognized and honored at the New Hampshire Downtown Excellence Awards ceremony in Concord. The Jaffrey Mills Project was recognized as the best "Building Rehabilitation Project over \$150,000" and Walter Batchelder was recognized as TEAM Jaffrey's "Outstanding Volunteer".

Partners in the community continue to work together with TEAM's volunteers to bring downtown alive with events such as Scarecrows on the Common, which in October broke the local record with 305 crows built by



families and friends and Riverfest, which this year, in-volved more groups, showcased an artisan fair and stopped traffic with the first Riverfest Bicycle Parade and Safety Clinic. We are looking forward to bringing you summer concerts, spring and summer flowering

- T.E.A.M. Jaffrey -

displays downtown, a community clean up and some new surprises to celebrate our ten years together with all of Main Street.

TEAM Jaffrey's four point approach to revitalization is demonstrated in our four committees: Design, Outreach, Promotions and Economic Restructuring. Each of these com-mittees has different focuses and expectations, but collectively they work to enhance the quality of life in Jaffrey. This is accomplished in various ways such as subsidizing sign and façade grants for downtown merchants, collaborating with the Chamber of Commerce and the Town Economic Development Committee on traffic issues as well as downtown infrastructure needs, promoting local businesses, reaching out to other community groups to celebrate our uniqueness and providing family oriented activities which bring young and old, friends and strangers together.

TEAM Jaffrey belongs to the people of the Town of Jaffrey and we would like to thank you, the citizens, the Jaffrey business community and the Town of Jaffrey for supporting our endeavors. Our organization is always looking for people with new ideas to help us promote the mission of TEAM Jaffrey: To enhance, revitalize and aesthetically improve the downtown area of Jaffrey, NH by supporting the existing commercial establishments, encouraging new business opportunities and promoting tourism.

Respectfully submitted on behalf of TEAM Jaffrey

Kathleen Batchelder Executive Director



- Jaffrey-Rindge Memorial Ambulance -

JAFFREY RINDGE MEMORIAL AMBULANCE PERSONNEL

BOARD OF DIRECTORS (5)

Jed Brummer Bill Harper Casey Leach Dr. Ross Ramey Bil ISchofield

PARAMEDICS (4)

Cindy Gidley Amy Morss Kelson Mulcahy Scott Shelley

EMT-INTERMEDIATES (8)

Albert Burtt Mary Call Michael Greenough Robert Hunt Dale Norby Debra Shelley Ken Whicker Lisa Wilkinson

EMT-BASICS (7)

Lurene Bell Ron Black Nancy Curran Richard Hamilton Kris Shelley Janet Smith Tiffany Smith

DRIVERS (5)

Scott Blanchard Bill Jubett Steve Lapinsky Chyrsten Starrett Jim Weimann

- Jaffrey-Rindge Memorial Ambulance -

	JAN	FEB	MAR	APR	MAY	JUNE	шцу	AUG	SEPT	ОСТ	NOV	DEC
FPC	1	4	3	7	6	3	1	0	5			4
Rindge	19	20	46	16	24	23	31	22	26			30
Jaffrey	42	82	46	35	53	41	56		61	58		59
Mutual Aid	1	3	2	2	0	2	4		0			3
initial initial	<u> </u>	5	2									
Abdominal pain	6	4	3	4	4	5	3	1	3	10	2	4
Allergic reaction	1	0	0	0	1	1	1	2	0	0	1	1
Assault	0	3	0	0	1	2	0	0	1	1	1	1
Behavioral	2	3	1	1	1	1	4	4	1	2	2	3
Breathing diff.	4	23	13	6	15	10	14	5	15	6	6	17
Cardiac arrest	0	2	1	0	1	0	2	2	2	0	2	1
Chest pain	5	6	7	4	10	0	6	4	7	12	7	3
CVA/TIA	1	2	4	1	1	2	1	1	1	3	1	1
Details	0	0	1	0	0	0	0	1	0	0	2	0
Diabetic Emerg.	0	5	2	1	3	0	0	1	3	0	0	1
Emerg. Trans.	0	0	0	0	0	0	0	0	1	0	0	0
Environ emergency	0	0	1	0	0	0		0	0	1	1	0
False call	1	0	0	0	1	2	0	4	6	0	1	4
First Response	0	0	0	0	0	0	0	0	0	0	0	0
Hemorrhage	1	0	3	1	3	1	2	1	0	0	1	1
Injury/pain	10	8	5	9	7	15	16	15	13	9	5	4
MVC entrapment	0	0	0	0	0	0	1	1	0	0		0
MVC no entrapment	6	10	11	5	4	4	7	14	5	6		4
No trans-refusal	16	32	20	16	16	11	22	14	11	13	16	21
No trans-DOA	0	2	2	0	0	0	0	0	1	1		1
No trans-pub assist	4	6	2	2	1	1	10	4	2	4	1	8
Non-emerg. Trans	0	0	1	0	1	0	0	0	0		0	1
Ob/gyn	0	2	1	0	0	0		0	1	0		0
Overdose	4	1	3	3	2	1	1	2	8			3
Req. Mutual Aid	0	0	0	0	0	0			0			0
Seizures	1	5	4	2	1	4			3			2
Sick/other	10	14	21	13	15	16	16	14	18		8	19
Standby by (fire)	3	4	3	3	1	1	3	2	0	1		4
Standby (other)	0	0	0	0	0	0			0			5
Trauma	5	4	3	5	6	4	2	9	5	3	2	9
Total 2008 calls	63	109	97	60	83	69	92	84	92	92	68	96
Total 2007 calls	69	90	83	85	71	52	100	73	75	74		76
Total 2008 hours	216	388	366	242	297	254	318	520	348	321	224	324
Total 2007 hours	286	385	312	366	330	237	407	278	287	262	262	292
Total number of hours for ambulance calls = 3818												
Estimated number of hours for training/cont. ed. = 346												
Total hours for 2008 = 4164												
Total amount to maintain an	nbulanc	e service	= \$ 360	,628.73								
L												

JAFFREY RINDGE MEMORIAL AMBULANCE REPORT 2008

- Zoning Board of Adjustment -

In 2008 the board of adjustment heard 21 requests resulting in the following actions

Gr	anted	Denied	Tabled	Postponed	Withdrawn	
Administrative Appeal	0	0	0	1	0	
Motion for Rehearing	0	1	0	0	0	
Special Exception	5	0	1	0	0	
Variance	12	0	0	0	1	

Respectfully submitted,

Lee A. Sawyer, Chairman Raymond Dodge, Vice Chair James DuMont Andrew Webber Ernie Belletete Kenneth Campbell, Alternate



Staff Reports



- Town Manager -

Two of this past year's primary challenges were carried over from the previous year. Construction work has continued on the new wastewater treatment facility. Progress on the project has been on time and within budget. The facility will undergo operational testing beginning in late February 2009 and will be up and operating by May of 2009. The Town's long term drinking water needs are continuing to be addressed, as pumping tests are currently under way at the proposed well site on Squantum Road. The tests are part of a lengthy permitting process required by the NHDES. If all goes as planned, the new well is expected to be operational by late 2010. The needs of the water system will continue to be addressed during 2009 when additional water main replacements are planned.

In August Jo Anne Carr joined the Town's staff as Director of Planning and Economic Development. In addition to acting as the Town's economic development co-coordinator and grants administrator, she will be providing technical assistance to various boards.

This year, my first as Jaffrey's Town Manager, has been a process of getting to know the community, its citizens, and the Town's employees and volunteers. It has been an illuminating and rewarding experience. I would like to thank the Board of Selectmen for the opportunity to serve the Town of Jaffrey, as well the Town's employees and citizens for so cordially welcoming me to the community.

Respectfully Submitted,

Michael Hartman Town Manager - Building Inspector -

Residential	1 st Qtr	2 nd Qtr	3 rd Qtr	4 th Qtr	Total
Additions	1		1	2	4
Barns			1		1
Decks/Porches	1	11	6	1	19
Demolition		2	1	2	5
Garages	1	3	1	1	6
Houses	2		1	1	4
Mobile Homes			1		1
Pools		1	1		2
Remodeling/Dormers	1	5	5	7	18
Sheds/Outbuilding	2	4	4	3	13
Electrical	1	5	3	5	14
Industrial/Commercial					
Apartments/Condominiums					
Additions		1			1
Accessory Buildings					
Buildings	1	1			2
Demolition		1	1	2	4
Remodeling		2	2	4	8
Structures		3		3	4
Electrical	1	3		3	7
Totals	11	39	30	33	113

Building permits issued during 2008 are categorized as follows:

The building department followed up on 9 complaints

Submitted by: David Baron, Building Inspector - Fire Department -

The Jaffrey Fire Department responded to 431 calls for service in 2008. 82 of the calls for service occurred during the December 11th thru December 22nd Ice Storm. Not including the Ice Storm calls there was an increase of 51 calls for service from the previous 2007 year.

Automatic Alarm Detector Activations topped the list followed by Motor Vehicle Accidents and then Investigations:

Classifications	Total Calls by	% of Calls
Assist Police or Other Agency	8	1.86%
Assist Ambulance / EMS Incident	27	6.26%
Automatic Alarm Detector Activation	94	21.81%
Brush Fire	5	1.16%
Carbon Monoxide Investigations	10	2.32%
Chimney Fire	10	2.32%
Investigation	43	9.98%
Landing Zone Set-ups	1	0.23%
Mutual Aid to Surrounding Communities	42	9.74%
Motor Vehicle Accidents	60	13.92%
Motor Vehicle Fire	1	0.23%
Structure Fires	4	0.93%
Non-Structure Fires	6	1.39%
Rescue	2	0.46%
Hazmat	11	2.55%
Ice Storm Dec 2008	82	19.03%
Service Call	25	5.80%
2008 Total Calls for Service	431	100.00%

The fire department received a FEMA Firefighter Assistance Grant that was used to purchase new firefighter protective clothing sets and a washer extractor to clean the gear. A second FEMA Firefighter Assistance Grant was awarded to purchase a new brush truck. Unfortunately the first manufacturer that was contracted to build the truck went out of business before the truck was built. With FEMA's corporation the grant funds have been extended and a new vendor has been selected and the truck should be completed and deliver in the early part of spring 2009. We will continue to apply for all grants that will assist the fire department and the town

- Fire Department -

The firefighter's continued to commit to attending monthly trainings, specialty trainings and a full day of practical training at the New Hampshire Fire Academy. Through the commitment and dedication of the firefighters the fire department was able to mitigate minor and major challenging incidents that occurred during the year. The fire department currently has 25 members including the Chief. The average response for calls in 2008 was 9 firefighters per call. Additional members will be added in 2009 and anyone that is interested in becoming a call firefighter should contact the Fire Chief at the fire station.

The accomplishments and the level of service provided by the fire department are made possible by the dedicated firefighters, their families, the retired firefighters, the Jaffrey Firefighters Co., the FAST Squad, local business, citizens, taxpayers and all of the fire departments in the area that helped us in a time of need. We thank you for your support and assistance.

A smoke detector is your first line of defense in the event of a fire, at a minimum one smoke detector should be installed on every level of your home. Additional smoke detectors should be installed in every bedroom and hallway outside of the bedrooms. A carbon monoxide detector should also be installed on every level of your home. Detectors need to be tested monthly and the batteries need to be change at a minimum of once per year. Please contact the fire department with any questions or if you need help in installing a smoke or carbon monoxide detector.

Respectfully submitted David Chamberlain Fire, Chief

Keith Dupuis, Assistant Fire Chief

EVERYONE GOES HOME.

- Fire Department -

FIRE DEPARTMENT

Name	Rank	Years of Service
David Chamberlain	Fire Chief FF II / EMT	19
Keith Dupuis	Asst. Chief FF II / EMT	16
Mark Bosse	Fire Captain FF II / EMT	23
Chris Bergeron	EMS Captain FF I / EMT	20
Peter Chamberlain	RETIRED 11/ 30/ 2008	21
Dave Kemp	2nd LT./ FF II	17
Wayne St.Laurent	3rd LT. / FF II EMT	8
James Devlin	Firefighter I	32
Bill Oswalt	Firefighter I	21
Andy Baranowski	Firefighter I	16
Art Snow	Resigned 8/7/08	15
Richard Trempe	Firefighter I	15
Mike Greenough	Firefighter II / EMT-I	12
Dean Deschenes	Firefighter II / EMT	8
Scott Kemp	Firefighter I	7
David Cloutier	Firefighter I	6
Kris Shelley	Firefighter II / EMT	6
Adam Dunning	Firefighter II / EMT	6
Mark Lambert	Firefighter II / EMT	5
Matthew Ellia	Firefighter II / EMT-I	5
Raymond Turilli	Firefighter II / EMT	4
John Sava	Firefighter I	4
Dale Desmarais	Resigned 9/8/08	3
Clayton Olin	Firefighter I / EMT	2
James Golisano	Firefighter SCBA	2
Tony White	Probationary FF	1
Kassandra Dupre	Probationary FF	1
Ken Whicker	Firefighter II / EMT I	1 CD-44-5 CHina
Sol	nority as of 2009 Anniversar	y of Date of Hire

- Health Officer -

The health officer responded to 46 calls in 2008. The breakdown is as follows:

Failed septic systems	3
Perc tests witnessed	12
Daycare inspections	3
Foster care inspections	0
Water tests at beaches	5
Health violations by landlord or tenant	2
Dog bites	1
Cat bite	0
Investigated report of unsanitary living	1
Conditions	
Food service complaints	1
Overflowing dumpster complaint	0
Investigate foul odor	0
Dead animals removed	0
Asbestos removal reports	1
Tenant complaint, lack of heat	0
Communicable diseases reported	0
Elderly in need of services	1
Mold	1
Idling diesel engines overnight	1
School facilities inspection	9
Sewer connected to storm drain	1
Toddlers without leak proof diapers at beach	1
High bacteria at beaches	1
Cockroach infestation	1
Hypodermic needle not properly disposed of	1

Respectfully submitted,

Rick Forcier Jaffrey Health Officer - Library Director -

Active bo Library I Books	rrowers as of Decem Ioldings	lber 31, 2	008	3,540	
Adult 17	816				
riddit 17	Large Print			1,187	
	Children			13,683	
	Reference			1,009	
Ne	wspaper Subscriptic	m		6	
	agazine Subscription			53	
	/D/Video Tapes	.0		775	
	idio Tapes/CD			1288	
	ppets			110	
1.0					
Circulatio	on			46,976	+12%
Ad	lult Books			16,264	
Ch	ildren's Books			21,748	
Int	erLibrary Loans			1067	
	idio Tapes/CD			2,637	
	agazines			1,178	
Pu	ppets			556	
DV	/D/Video Tapes			3,516	
M	iseum Passes			10	
Library S	Services and Progra	ms			
Re	ference Questions A	nswered		2,047	
Ma	aterials Borrowed fro	om Interli	ibrary Loan	1,067	
Ma	aterials Loaned to ot	her Libra	ries	962	
Int	ernet Use			5,415	+44%
Us	e of Meeting Room			270	
Su	mmer Reading Prog	ram: Me	mbers: 146		
	Total hours read	listened	2,638		
Ch	ildren's Programs	74	Attendance	1921	
Ad	lult Programs	16	Attendance	212	
	ms Programs	38	Attendance	950	
Cla	ass Visits	136	Students visiting	g 2785	

Respectfully submitted, Joan Knight Library Director

- Public Welfare Director -

Over the last twelve months the Town of Jaffrey saw several changes in our economy which played a significant role in the year 2008.

Many outside resources were utilized to keep housing and shelter costs to a minimum. The need for additional affordable housing still remains one of Jaffrey's largest obstacles to economic independence for the working force. This department spent \$10,963.00 for homeless shelter costs this year and the continued slump in the economy sent many more families to the foreclosure and eviction process. Oil companies have agreed to allow people to set up payment plans for fuel deliveries keeping oil costs to the town slightly lower than 2007. Continually, the number of people with long-term illnesses, new injuries, new diagnoses, terminal diseases, and permanent disabilities increases. There are a very limited number of affordable housing units for people on a fixed income or who are unable to work to support themselves, keeping assistance payments for these categories relatively high.

An ice storm on December 11, 2008 left thousands of people without power and many lost food. The Town of Jaffrey distributed \$100.00 food vouchers to replace lost or damaged food to almost 40 households, and provided storage to a woman whose trailer was no longer inhabitable.

There is hope for 2009, as other resources will be tapped into to help the people of Jaffrey maintain their standard of need and so everyone's basic needs are met.

2008 General Assistance payments: Food Shelter Medical / Emergency Dental Utilities Fuel Oil Gasoline Disaster Assistance: Ice Storm	\$ 2,555.33 \$ 99,979.47 \$ 12,033.82 \$ 11,814.47 \$ 10,642.14 \$ 597.48
Replacement Food Vouchers	3,600.00
Storage Unit	\$ 319.00
Gasoline	\$ 20.00
2008 TOTAL EXPENDED	\$141,561.71

Respectfully submitted, Mary M. Drew Director of Public Welfare Town of Jaffrey

- Police Department -

2008 proved to be a year of status quo and necessary adjustment. Our status quo was in the form of maintaining current staffing levels. Although we have not yet been able to fill our remaining full time patrol position, neither have we experienced the loss of any personnel through the year. Our recruiting efforts continue and I am confident that we will be able to find that person that is both suitable and a good fit for our department. When that has been accomplished we will once again be able to take a pro-active approach and better serve the law enforcement needs of this community.

We welcomed two new additions to our law enforcement family when Paul Dionne and Phil Labrie joined us as Crossing Guards.

A significant challenge during 2008 was to manage and absorb the impact of fuel costs that rose to levels completely unforeseen and, frankly, shocking to us all. As an agency we sought the balance of responsible adjustment to this unanticipated expense with our commitment to a regular patrol presence in all parts of our community. That presence became increasingly important during the course of the December ice storm when many homes in the town were without power and unoccupied. I am satisfied that we made the best use of our resources in accomplishing that task.

I have the good fortune to work with a staff, both sworn and unsworn, that is highly motivated and committed to providing the citizens of this community with a professional level of law enforcement services. I hope the citizens of Jaffrey share that view.

Your thoughts on how we do our job and how we might better serve the law enforcement needs of this community are always of interest to me. Feel free to email me at oswaltw@townofjaffrey.com.

William J. Oswalt Chief of Police

Cemeteries/Parks and Commons Division: In 2008, the Town performed 11 full-body and cremation burials. The staff assisted and participated with the Cemetery Committee by attending regular meetings, work sessions and the annual cleanup. Staff also assisted the Committee with continuing work on the Cutter Cemetery expansion and assisted with the rehabilitation of the Conant Cemetery fence. A portion of the water system which was not functioning at the end of 2007 was replaced at Conant Cemetery allowing one faucet to obtain water. Annual cemetery cleanup day was held on November 13th to remove materials from gravesites in preparation for winter and those that do not comply with the regulations to improve the general appearance of the facilities. The Town continued contracting out landscaping maintenance activities to a private contractor.

Highway Division: The Highway Department repayed Knight Street and Webster Street in 2008 and undertook a number of drainage maintenance projects. Heath Road which was an area of concern where the 6' culvert under the roadway had been unable to handle the flow and water during past flooding events and was very close to overtopping the roadway was addressed. The Town received a hazard mitigation grant from the New Hampshire Department of Homeland Security and Emergency Management to add a culvert capable of handling additional water during flooding and protecting the road. This project was completed in 2008. Sidewalk along Oak Street was reconstructed. In addition to the above projects, the Highway Crews performed winter and summer (seasonal) maintenance on over 64 miles of Town roads (including 20 miles of gravel road). The highway crew assisted other Departments throughout the year including the Water, Sewer, Recreation, Fire and Police. The Mechanic with assistance from Highway staff, maintained and kept operational the Town's vehicles and in addition to maintaining highway vehicles, over 226 hours of labor was expended maintaining Fire, Police, Water, Sewer, and Recreation Department vehicles and equipment. The Highway Division also took delivery of a new trackless tractor approved at the 2008 Town Meeting and was immediately put into service for roadside mowing and winter maintenance of sidewalks. In December, the entire department, as well as the entire town was challenged during the ice storm. Roadside cleanup of fallen branches will take months.

Wastewater Division: The wastewater treatment plant processed approximately 234,855,000 gallons (average 643,438 gallons per day) of wastewater in 2008. Aquarion Operating Company (United Water) of Auburn, NH is in the fourth year of contract operations of the sewer facilities including the wastewater treatment plant, Hadley Road head works, 5 pump stations and 15 miles of collection sewer. As part of their normal operations, Aquarion completed cleaning of approximately 18,480 linear feet (3.5 miles) of collection sewer completing the fourth year of a preventive maintenance program addressing the sanitary sewer collection system, manholes and pump stations. During 2008, there were 5 callouts for sewer related problems (blockages or overflows).

The Town continued working towards compliance with an Administrative Order originally issued by EPA in 2004 and amended in February, 2006 requiring the town to comply with stringent effluent standards and more restrictive NPDES permit limits by completing a significant upgrade to the existing wastewater treatment system. Penta Corporation (Moultonborough, NH) began work in June, 2007 and through December, 2008 construction was about 90% complete. It is expected that construction will be soon be substantially complete and the new treatment plant online in the spring of 2009. As you may recall, in 2007, the Town was extremely fortunate to receive a \$ 2,000,000 grant from the Economic Development Administration (EDA) through the efforts of Senator John Sununu and his staff. Senators Sununu, Gregg and Congressman Paul Hodes secured an additional \$ 295,000 in funds appropriated in the 2008 Federal budget. In 2008, with assistance again from our elected officials, received another grant in the amount of \$2,425,000 from USDA Rural Development. These grants together with the anticipated 30% State of New Hampshire State Aid Grant will greatly help defray the construction costs of the upgraded wastewater facility. During the December ice storm, the main generator for the facility failed and determined unrepairable. This resulted in holding back treated wastewater in the lagoons and not discharging to the river. This action insured that no untreated or partially treated wastewater was discharged to the Contoocook River.

Water Division: The Department produced approximately 146,761,000 gallons (average 400,986 gallons per day) from two groundwater wells and provided potable drinking water and fire protection to approximately

1,530 accounts in Jaffrey and Rindge. The Department responded to Five (5) water main breaks. Hydrant repair continued with the repair of 31 hydrants. Hydrants were flushed twice during the year (spring and fall). One hundred and twenty-seven (127) residential and commercial water meters were installed or replaced and an additional forty-six (46) radio read units were replaced or upgraded. This completed the meter replacement program and all meters are now radio read. The interior and exterior of both the Bullet Pond and Poole tanks were inspected and cleaned.

Since 2005, work has progressed on the optimization of the existing water supply. Well #2 (the second or redundant/back-up well) at the Turnpike Well House which was installed in 2007 was approved for operation by DES and put into service. Well #1 (the older well at Turnpike) was inspected, cleaned and the pump rehabilitated and placed back in service. As reported last year with DES approval, we began a program to incrementally increase the Contoocook Well pumping rate and in 2008, DES approved increasing the rate to 300,000 gallons per day. We rely on Contoocook Well to provide about 75% of the town's water. Work continued on the Squantum Road property to secure the necessary permits to develop this location as an additional water source. Preliminary permitting was completed and the final permitting for large groundwater withdrawal is in progress and will be completed in 2009. A long-term pumping test required for the final permit was completed in November.

In May, monthly utility billing commenced for the water & sewer bills. The goal was to make it easier for residents to budget for their utility bills and to also flag high water usage quicker. This allows residents to address leaks in their properties promptly, instead of receiving an enormous bill after 4 months for leakage. While the program is new, fine tuning is ongoing. Thanks to all who provided comments on this program. The input is important. During the December ice storm, all generators ran without issue, although there were minor operational issues with the facilities due to the loss of power.

Engineering Division: In 2008, the engineering division provided assistance to all Department of Public Works functions as well as other town departments and committees. A majority of 2008, was spent overseeing and/or coordinating construction of the upgraded wastewater

treatment plant, improvements at the Turnpike Well and increasing capacity at the Contoocook Well. Assistance was provided for the Water/ Sewer Rate Study, a Water Audit (supply and demand analysis) and calibrating the water model. Support was provided to the Planning Board as needed by reviewing site and subdivision plans, inspecting development projects, preparing bond recommendations for projects incorporating public improvements and approving as-built plans. Three (3) roads were approved for acceptance: Lord View, Fitch Road and Perry Road. The division also oversaw the drainage and flood control improvements on Heath Road under a Hazard Mitigation Grant from the New Hampshire Homeland Security and Emergency Management Agency. The division also coordinated permitting activities for the large groundwater withdrawal permit required from DES for development of the additional water source on Squantum Road. The division is also coordinating improvements to the Main Street Dam and performing a hazard analysis. Finally the division coordinated a facilities assessment of all town buildings which evaluated each building on structural, electrical and mechanical.

Solid Waste/Transfer/Recycling Division: Material received and processed at the Transfer Station in 2008 included the following approximate amounts: 897 tons compactor waste, 570 tons bulky waste including construction and demolition debris, 206 tons recycled material (plastics, paper, corrugated), and 63 tons light iron, 6 tons of aluminum, 223 televisions, 122 computer monitors and 48 microwaves, 2 trailer loads of tires, 27 propane tanks, 1.17 tons of batteries, and 111 Freon containing items.

The Department continues to address operational and environmental recommendations presented by the Board of Selectmen's citizen advisory committee in 2004. Plans to cover and improve the bulky waste drop off area and replace and insulate the transfer station roof are incorporated in the Town's Capital Improvement Plan. A 2007 report from DES indicated that Jaffrey's recycling rate of 27.15% was better than the state average of 20.35% and per capita cost of solid waste management of \$67.26 was less than the state average of \$86.22.

The staff continues to check for valid "dump" stickers and remind all that stickers be obtained at both the Town Clerk's office and at the Transfer

Station with a proof of residency. Seasonal stickers can be obtained at the DPW office. Speaking of staff, Transfer Station employee Bruce "Hammer" Hansen was recognized by the Board of Selectmen for 10 years of service to the town.


We continue to process commodities through the NRRA, which competitively bids commodities and insures the best prices for their members. These recycled goods conserved enough energy to run a television for 392,692 hours, saved 2,879 trees, conserved 21,814 gallons of gasoline and conserved 38,498 pounds of coal. Since the Fall, we have seen commodity prices drop precipitously. We are attempting to stockpile recyclables until the market improves. Revenue received from the sale of these commodities totaled \$43,101 in 2000. Following is a summary of the materials processed at the Transfer Station last year:

	Summary of Processed Materials					
Material	FY 2003	FY 2004	FY 2005	FY 2006	FY 2007	FY 2008
	Amount	Amount	Amount	Amount	Amount	Amount
Household waste (compactor) (tons)	997.0	1016.7	1007.6	998.1	911.7	897.5
Bulky waste (C&D) (tons)	733.0	662.6	606.4	660.5	552.19	570.4
Automobile tires (about 2,775 tires per trailer load)	2	2	1	2	3	2
Plastics - #2 Clear (lbs)	4,445	4,540	4,780	6,700	7,550	9,325
Plastics - #2 Mixed (lbs)	4,305	4,190	4,020	3,200	3,340	11,163
Plastics -#1 PET (lbs)	5,065	10,660	11,600	19,460	14,250	23,460
Mixed Paper (Newspaper, Magazines) (tons)	37.5	127.5	155.6	168.0	140.08	167.17
Corrugated Cardboard (tons)	58.6	49.5	49.6	31.5	34.48	16.84
Aluminum (tons)	4.13	4.67	3.24	6.0	4.75	5.99
Light Iron (tons)	231.93	265.2	185.8	206.9	112.77	63.31
Used Oil (gallons)	680	1050	950	1,580	1,500	800
Batteries (tons)		12.4	Not	2.4	2.78	1.17
			Available			
Freon Containing Items (units)		148	163	238	87	111
Propane Tanks (units)		153	52	49	16	27
Televisions, Monitors &		200	313	352	359	393
Microwaves (units)						

Respectfully submitted, Doug Starr/Town Engineer Randall Heglin/Director Department of Public Works

Every year I sit down to plan the department's goals and objectives for the coming year. One thing I have learned in over 30 years in the field of Recreation is that this "plan" is a guideline at best. Sometimes the deviation from the "plan" is a good thing and sometimes it is not. This past year included a little of both.

The formation of girl's softball and boy's baseball teams for Jaffrey / Rindge Middle School was accomplished thanks to Paul McCullough, Kerry Yaceshyn, and Bob DiTommaso. We're hoping the teams will be included as part of the JRMS sport's program in 2009. Along with this came the construction of a new batting cage at Humiston Field that can be used for softball or baseball. This was accomplished at no cost to the town. Thanks to a dedicated group of volunteers, new bleachers were purchased and a new concrete base built at Humiston Field again with no expense to the town thanks to Dave Griffin, Mark Kresge, and Bill Gordon. A new fund raising event helped pay for the project; the Conant Baseball Alumni Game began with the guidance of Sara Lyon. Work continued at the Community Field as the dugouts were completed and a new scoreboard was installed along with a flag pole. Thanks to the Department of Public Works, Brian Dupuis, Tim Boudrieau, and Clif Pelissier. Work continues with the foundation for the press box and concession with thanks to Keith Dupuis, Bill Gordon, Al Devlin, Bruce Armer, Dave Baron, and Peter Maki. Those mentioned above are but a few of our fellow citizens that make our town special and a huge "thank you" to everyone involved as a volunteer.



In January, the department assisted with the set up of the new voting location at the VFW. Our department set up for elections in March and November, also at the VFW.

On Saturday, February 16, our Saturday Morning Basketball Program held a food collection day to help replenish the local food bank at a time when

they were in need. This was a state-wide effort coordinated by the New Hampshire Recreation and Parks Association.

After trying to guess what Mother Nature had in store for us whenever we tried to hold an Easter Event, we decided to partner with the Jaffrey Public Library. On Friday, March 21 the Easter Bunny helped hide eggs in the library for a fun event!

In cooperation with the Jaffrey Civic Center, a Senior's Coffee Club was formed in March. The group meets each Wednesday at the Civic Center from 9:30 - 11:00 a.m. Senior's gather for coffee, doughnuts, refreshments, and conversation. The group takes a short break over the summer and holidays.

New trips this year included a no school day trip to the New England Aquarium, a trip to a Monster Truck Show, and an overnight holiday shopping trip to North Conway.

The Mini Triathlon returned on August 24 with 30 participants swimming Contoocook Lake, biking to the boat launch in Rindge, then running along Rails to Trails back to the Community Field.

In November, David Edscorn was recognized as he achieved his Eagle Scout status. David partnered with the department to develop a new trail in Children's Woods and Carey Park that connected Rails to Trails. The new trail was 11/2 miles in length. David also constructed four entrance signs and trail signs. Congratulations to David, he joins Robert Conroy in being our second Eagle Scout in two years!

Of course, our regular programs and activities went on throughout the year and as the following description and attendance figures show, it was a successful year.

Challenges this year included the Spring renovation of the Recreation Department offices due to flooding that occurred during a storm in February. It was quite interesting with the entire staff working out of the garage for two weeks!

Other challenges occurred during the summer, as we experienced attempted break ins and vandalism at our facilities. I would encourage anyone that sees suspicious activity at any of our facilities to please notify the proper authorities and help keep our facilities attractive and safe.

The biggest challenge occurred during December when the department was called on to coordinate the emergency shelter at the Jaffrey Bible Church. In cooperation with Pastor Brent Charles and Associate Pastor Rick Needham as well as countless volunteers, the shelter was open from Friday, December 12 through Saturday, December 20. Over 1600 meals were served and those staying overnight at the shelter numbered over 300 during the time it was open. Our sincere thanks to those that assisted by volunteering to clean, cook meals, serve, donate food, and provide comfort.

Unfortunately, the 29th Annual Holiday Craft Fair was a casualty of the Ice Storm, but we will be back next year!

So as the year drew to a close, many of us were able to take stock of what is truly important and realize that once again, we have much to be thankful for.

Thank you for the opportunity to be a part of Jaffrey.

Respectfully submitted,

Walt Pryor, CPRP (Certified Parks and Recreation Professional)

2008 Recreation Programs and Participation

Activity / Program	Participants	Participant Hours
Adventure Camp	24	1680
After School Karate	25	1000
AIM Summer Program	211	8440
AIM Summer Program Extended C	are 46	460
Big "E" Trip 1	7	170
Boy's Babe Ruth Baseball	60	1500
Boy's Babe Ruth Baseball Tournam	ents 800	2400
Christmas Shopping Trip / Bright N	lights 14	168
Christmas Shopping Trip / Overnight	ht 7	196
Christmas Tree Lighting	285	285
Contoocook Beach Attendance	5750	8625
Disney on Ice Princess Classics	10	60
Disney on Ice Finding Nemo	15	90
Easter Event	80	80
Fall Soccer	119	1250
Foster's Downeast Clambake Trip	15	115
Halloween Haunted Hay Ride	650	900
Halloween Window Painting	22	44
Halloween Party (elementary schoo	l) 155	175
Ice Skating Rink	1200	2400
Jaffrey/Rindge Marlins Swim Team	(1) 39	1370
Ketchum's Kicker's Soccer Camp	14	280
Magic Wings / Yankee Candle Trip	12	72
Mini's Summer Program	31	620
Mini Triathlon	30	90
Monadnock Senior's Club	25	600
Monster Truck Show	12	48
No School Day Trip – Montshire M	useum 7	42
No School Day Trip - N.E. Aquariu	ım 48	336
No School Day Trip – Pat's Peak Sl	ki 20	120
Open Volleyball (2)	20	1120
Pat's Peak Ski Prog. (JGS, JRMS, C	HS) 39	1170
Pitch, Hit & Throw Baseball Camp	19	570
Pitch, Hit & Throw Softball Camp	16	480

Pure Shot Basketball Camp	92	2392
Rape, Aggression, Defense Program	3	24
Santa's Letters & e-mail	44	n/a
Saturday Morning Basketball	99	1043
Senior Coffee Group	652	978
Senior Trips (Thirteen)	115	925
Spring Break Trips	98	645
Spring Swim Lessons	28	196
Sunday Morning Basketball (3)	25	750
Sunday Afternoon Volleyball (4)	30	1680
Summer Swim Lessons at Contoocoo	k L. 58	493
Thorndike Pond Attendance	2450	3675
Winter Break Activities	60	360

TOTALS: 13,591	
----------------	--

50,117

- Special Thanks to these hard working volunteers:(1) Marge Clarke-Kevan coordinates Jaffrey/Rindge Marlins Swim Team
- (2) Nancy Stone coordinates Adult Evening Volleyball
- (3) Nick Hill coordinates Sunday Adult Basketball
- (4) Richard Wagner coordinates Sunday Adult Volleyball



Our partnership with the Town of Peterborough with regard to the Regional Prosecutor's Office continues to be a successful and effective operation and 2008 proved to be another active year. Actual statistics have shown a notable increase in activity over 2007, with each department contributing commensurate with their respective appropriations.

In addition to our prosecutorial function, our office participated in the Con-Val High School Student Intern Program which was a rewarding experience for us and hopefully for the students as well.

As a result of the international economic climate, our communities have seen increases in fraudulent activities such as the issuance of bad checks, thefts by deception and embezzlement. In all areas of offenses we have had over \$ 34,000.00 in restitution ordered to be paid to victims through the Court, Department of Corrections or through our office. Additionally, in most cases where a defendant fails to appear and officers appear at court, witness fees are generally assessed and paid to the respective town's general fund.

Our office also receives a limited amount of income through the collection of discovery fees. In 2008 our total income was \$ 1,270.00

The statistical breakdown is as follows and includes cases open, pending, or closed out in 2008:

JAFFREY	2005	2006	2007	2008
	728	735	775	887

[Of the 887 cases, 119 were minor traffic cases, 698* were criminal and 70 were juvenile.] * 13 cases also required administrative hearings at DMV in Concord

Discovery Income = \$ 600.00

PETERBOROUGH 2005	2006	2007	2008
529	565	535	606

- Regional Prosecutor -

[Of the 606 cases, 107 were minor traffic cases, 453** were criminal and 46 were juvenile.] ** 10 cases also required administrative hearings at DMV in Concord.

Discovery Income = \$ 670.00

Respectfully submitted, Richard Carpenter, Jr. Lieutenant / Police Prosecutor Jaffrey - Peterborough



VITAL STATISTICS



- Vital Statistics -

Jaffrey Resident — Marriage Report 2008

The following information is provided by the NH Department of Vital Records

Date Feb 14	Names Breana L. Faircloth	Place of Residence Jaffrey
	Luis D. Gonzalez	Jaffrey
Feb 15	Kristina E. Misiaszek	Jaffrey
	Nicholas L. Loughlin	Jaffrey
Feb 16	Stacy M. Ravellette	Jaffrey
	Shawn L. Fournier	Jaffrey
Mar 22	Amy M. Chicoine	Jaffrey
	Andrew S. Grant	Jaffrey
Apr 22	Brigitte A. Leger	Jaffrey
	Christopher A. Leger	Jaffrey
May 10	Tracey L. Grimes	Jaffrey
	Jonathan M. Burt	Jaffrey
May 23	Nicole A. Donaldson	Jaffrey
	Jacob J. Landry	Jaffrey
Jun 07	AnnMarie Pine	North Chelmsford, Ma
	Christopher Del Rossi	Jaffrey
Jun 07	Amanda M. Lambert	Jaffrey
	Robert M. Carignan	Jaffrey
Jun 07	Stephanie E. Connor	Jaffrey
	Daniel J. Wrona	Jaffrey

Date	Names	Place of Residence
Jun 27	Laura K. Kim Nicholas S. Hill	Jaffrey Jaffrey
Jun 28	Katherine E. Olson Richard H. Olson	Jaffrey Jaffrey
Jul 19	Tauna R. Calise Kenneth M. Roderick	Jaffrey Jaffrey
Jul 19	Erin M. Getty Matthew D. Patterson	Jaffrey New Ipswich
Aug 09	Jamie Mackey Aaron R. Kaplan	Jaffrey Milford
Aug 16	Jessica J. Bergeron Nathan A. Taylor	Jaffrey Jaffrey
Aug 17	Jessica E. Mattscheck Joel M. Rousseau	Jaffrey Jaffrey
Aug 24	Anne M. Caissie James K. VanCampen	Jaffrey Jaffrey
Aug 29	Jennifer A. McCarthy Timothy J. Hopper	Jaffrey Strongsville, OH
Aug 30	Tiffany A. Black Joel P. Smith	Jaffrey Jaffrey
Sept 27	Riley S. Patterson Christopher C. Burdett	Jaffrey Jaffrey
Oct 04	Charmaine D. Lambert Matthew J. Peard	Jaffrey Jaffrey

Date	Names	Place of Residence
Oct 11	Jacqueline M. Perkins James K. Coll	Jaffrey Jaffrey
Oct 25	Deidre M. Kantz Jesse J. Nero	Jaffrey Jaffrey
Oct 31	Sara E. Drew Ryan M. Monteverde	Jaffrey Fitzwilliam
Nov 01	Linda J. Russ Raymond H. Orben	Winchester Jaffrey
Nov 22	Felicia A. Best Chance P. Johndro	Jaffrey Jaffrey

- Vital Statistics -

Jaffrey Resident – Birth Report 2008

The following information is provided by the NH Department of Vital Records

Date Jan 03	Name Andries Petrus Booysen	Parents Ashley Jones Andries Booysen	Place Peterborough
Jan 15	Lily Rose Amber Green	Jaime Liley Jordan Green	Peterborough
Jan 30	Riley Grace Vitello	Sarah Vitello Jonathan Vitello	Keene
Feb 01	Angel Nicole Runnals	Leah Stickney Adam Runnals	Peterborough
Feb 04	Phoenix John Crowe-O'Neil	Johna O'Neil Joseph Crowe	Peterborough
Feb 08	Emma Lacy Norris	Heather Norris Edward Norris	Peterborough
Feb 12	Owen Clark Doremus	Susanne Doremus Nathan Doremus	Peterborough
Feb 13	Presleigh Meredith Peard	Charmaine Lambert Matthew Peard	Peterborough
Feb 22	Carlee Judith Flinkstrom	Jami Coll Mark Flinkstrom	Peterborough
Feb 29	Hayden Robert Louis Fontaine	Felicia Caisse Gregory Fontaine	Peterborough
Mar 02	Luke Walker Hartnett	Katherine Hartnett Daniel Hartnett	Keene
Mar 05	Emily Lindsey Lewis	Samantha Lewis Brendan Lewis	Peterborough
Mar 10	Chance Richard Derosier	Abigail Derosier Joseph Derosier	Peterborough

- Vital Statistics-

Date Mar 17	Name Aubree Marie Blanchard	Parents Jocelyn Shelley-Blanchard Scott Blanchard	Place Peterborough
Mar 18	Isabella Grant Demmons	Andrea Demmons Grant Demmons	Peterborough
Mar 22	Christina Navi Roeun	Jennifer Soeur Tommy Roeun	Peterborough
Apr 03	Samuel Henry Kot	Linda Kot Roger Kot	Keene
Apr 17	Dante Matthew Nevers	Melaine Barthel Matthew Nevers	Peterborough
Apr 29	Veronika Nazely Geloran	Elizabeth Geloran Richard Geloran	Peterborough
May 08	Isabella Rosalyn Joliah Dicastro	Indira Smart Brian Dicastro	Peterborough
May 12	John Parker Devens	Elysia Devens David Devens	Peterborough
May 14	Mylah Marie Breen	Jandi Wilkins Daniel Breen	Peterborough
Jun 20	Solace Greta Gauthier	Serra Gauthier Eric Gauthier	Nashua
Jun 30	Ayden Joseph Greene	Candace Marshall	Peterborough
Jul 07	Ella Faith Normandin	Kathleen Normandin Zachary Normandin	Nashua
Jul 16	Isaac Dylan Allen	Feleisha Dumas	Keene
Aug 01	Allies Anna Sisombath	Phoukham Sisombath Richie Sisombath	Peterborough

- Vital Statistics -

Date Aug 05	Name Brielle Sofia Krook	Parents Emma Krook Gabriel Krook	Place Peterborough
Aug 12	Jenna Faith Theriault	Terri Theriault Jason Theriault	Keene
Aug 14	Zoe Marie Sullivan	Autumn Sullivan David Sullivan	Nashua
Aug 30	Madison Ann Kemp	Elzabeth Kemp Scott Kemp	Peterborough
Sept 08	Hector Eusebe Bedard	Mary Bedard Hector Bedard	Peterborough
Sept 20	Kaelyn Kathleen Cunningham	Amy Cunningham Richard Cunningham	Keene
Sept 23	Samantha Grace Lemoine	Sarah Heath Timothy Lemoine	Peterborough
Sept 26	Madison Ann Niemi	Lisa Niemi John Niemi	Nashua
Oct 15	Brianne Alli Dupuis	Leah Dupuis Brian Dupuis	Peterborough
Nov 04	Abigail Ruth Gutierrez	Leah Donovan David Gutierrez	Peterborough
Nov 05	Isabella Grace Rowland	Erika Rowland Michael Rowland	Nashua
Nov 17	Kylie Alvia Nunes	Jennifer Spoon Brian Nunes	Peterborough
Nov 27	Kamryn Daniel Castricone	Amanda Castricone James Castricone	Keene
Dec 01	James Lucas Ellia	Allison Ellia Matthew Elllia	Keene

- Vital Statistics-

Date Dec 08	Name Caoline Elvi Karlsen	Parents Rebecca Karlsen Brian Karlsen	Place Nashua
Dec 10	Taylor Madison Kolb	Gayle Kolb	Peterborough
Dec 12	Charlotte Rose-Marie O'Brien	Erin Falkins Rory O'Brien	Peterborough
Dec 17	Cheyenne Antoinette Sisk	Michelle Sisk Rodney Sisk	Peterborough
Dec 21	Patrick Michael ONeil	Crystle ONeil Patrick ONeil	Keene
Dec 21	Khloe Rose ONeil	Crystle ONeil	Keene Patrick ONeil
Dec 31	Liam Michael Dunning	Sarah Dunning Adam Dunning	Peterborough

- Vital Statistics -

Jaffrey Resident — Death Report 2008

The following information is provided by the NH Department of Vital Records

Date	Name	Place
Jan 19	Elinor Moore	Peterborough
Feb 11	Rita (Lessard) Courchene	Jaffrey
Feb 12	Robert Mansfield	Peterborough
Feb 20	Polly (Lewis) Eichin	Jaffrey
Feb 21	Lee Baer	Jaffrey
Feb 25	James Lawn	Jaffrey
Feb 27	Lillian (MacDonald) Washburn	Jaffrey
Feb 28	Philip Dechert	Manchester
Mar 03	Minnie (Hackler) Mattson	Jaffrey
Mar 08	Gladys (Hansen) Myers	Peterborough
Mar 08	Alice (Beyette) Lowell	Jaffrey
Mar 13	William Nason	Peterborough
Apr 05	Antoinette (Duval) Bourdon	Jaffrey
Apr 19	Carolyn (McNeil) Merrill	Peterborough
Apr 24	Donald Draper	Peterborough
May 07	Carmella (Vanni) DeBell	Jaffrey
May 20	Lorraine (Bennett) Marro	Jaffrey
Jun 01	Marcia (Jordan) Boutwell	Jaffrey
Jun 03	Helen Ford	Peterborough
Jun 11	Paul Weber	Peterborough
Jun 12	Theodore Magoun	Keene
Jun 24	Sally (Farrar) Dunn	Concord
Jul 01	Marie (Daly)Robinson	Jaffrey
Jul 13	Stanley Dombroski	Manchester
Aug 01	Gwendolyn (Sumlin) Cameron	Jaffrey
Aug 23	Melville Fernald	Jaffrey
Aug 25	Barbara (Kitteredge) Shepherd	Jaffrey
Aug 27	Fred Bent, Sr	Peterborough
Aug 30	Arthur Coll	Jaffrey
Sept 03	Gerald Ricard	Jaffrey
Sept 26	Louise (Primmer) Beam	Jaffrey
Sept 30	Gladys Harris	Jaffrey
Date	Name	Place
Sept 30	Martha (Nehring) Caron	Peterborough

- Oct 13 Florence (Slattery) Monnat
- Oct 13 Joan (Campbell) Kelly

- Vital Statistics-

Oct 25	Linda Sheriff
Oct 25	Rachel (Jackson) Desrosiers
Oct 25	Lawrence Donovan, Jr
Nov 03	, -
	Beverly (Wyman) Bugler
Nov 06	Judith (Raymond) Tieger
Nov 06	Kerry Johnson
Nov 18	Hubert Dumais
Nov 26	Vivian (Thomas) Stedman
Nov 30	Sidney Carlton II
Dec 01	Wilma (Hale) Jewell
Dec 20	John Sanderson
Dec 20	Ronald Taylor
Dec 21	Doris (Lieber) Stiles
Dec 23	Jesselyn (Innes) Bartlett

Jaffrey Peterborough Manchester Jaffrey Jaffrey Jaffrey Jaffrey Peterborough Jaffrey Jaffrey Peterborough Jaffrey

JAFFREY COMMUNITY PROFILES



- Jaffrey Profiles -



Jaffrey, NH

Community Contact

Telephone Fax E-mail Web Site

Municipal Office Hours

County Labor Market Area Tourism Region Planning Commission Regional Development

Election Districts US Congress Executive Council State Senate State Representative Jaffrey Board of Selectmen Michael J. Hartman, Town Manager 10 Goodnow Street Jaffrey, NH 03452

(603) 532-7880 (603) 532-7862 townmanager@town.jaffrey.nh.us http://town.jaffrey.nh.us

Monday through Friday, 8:30 am - 5 pm; Town Clerk/Tax Collector: Monday, Tuesday, Wednesday, 8:30 am - 5 pm, Thursday, 8:30 am - 5 pm and 6 pm - 8 pm, Friday, 8:30 am -12 noon

Cheshire Peterborough NH LMA Monadnock Southwest Region Monadnock Economic Development Corp.

District 2 District 5 District 11 **Cheshire County District 7**

Incorporated: 1773

Origin: In 1749 this territory was chartered as Monadnock Number 2, sometimes called Middle Monadnock or Middletown. It was one of the first towns established under the New Hampshire proprietors' purchase of undivided lands under the Masonian claim. The grant was renewed in 1767, and the town incorporated in 1773 as Jaffrey, in honor of George Jaffrey, member of a prominent Portsmouth family. Both his father and son were named George, and all three served as treasurer of the province. George Senior held the position when the state was still under Massachusetts rule. George III also served as proprietors' clerk, and was a life trustee of Dartmouth College, providing the design for the official college seal.

Villages and Place Names: Hadley, Jaffrey Center, Squantum

Population, Year of the First Census Taken: 1,235 residents in 1790

2,911	3,154	3,353	4,349	5,378	5,487	5,678
' 1950	' 1960	' 1970	' 1980	' 1990	2000	2007

Population Trends: Population change for Jaffrey totaled 2,576 over

Cheshire County 50 years, from 2,911 in 1950 to 5,487 in 2000. The largest decennial percent change was a 30 percent increase between 1970 and 1980, followed by a 24 percent increase over the next decade. The 2007 Census estimate for Jaffrey was 5.678 residents.

which ranked 58th among New Hampshire's incorporated cities and towns.

Population Density and Land Area (NH Office of Energy & Planning): 149.0 persons per square mile of land area. Jaffrey contains 38.4 square miles of land area and 1.8 square miles of inland water area.

Economic & Labor Market Information Bureau, NH Employment Security, 2008. Community Response Received 08/06/08 All information regarding the communities is from sources deemed reliable and is submitted subject to errors, omissions, modifications, and withdrawals without notice. No warranty or representation is made as to the accuracy of the information contained herein. Specific questions regarding individual cities and towns should be directed to the community contact.



- Jaffrey Profiles

MUNICIPAL SERVICES	
MUNICIPAL SERVICES Type of Government Budget: Municipal Appropriations, 200 Budget: School Appropriations, Zoning Ordinance Master Plan Capital Improvement Plan Industrial Plans Reviewed By	Town Manager 18 \$7,504,841 not available 1960/07 2007 Yes Building Inspector
Boards and Commissions Elected: Selectmen; Town Cle Appointed: Planning; Zoning; Lik Economic Developme	orary; Conservation;
Public Library Jaffrey Public	
EMERGENCY SERVICES	
Police Department	Full-time Full-time Chief & on call crew 6/9 Volunteer
Nearest Hospital(s) Monadnock Community, Peterboro	Distance Staffed Beds ugh 8 miles 25
UTILITIES	
Electric Supplier Natural Gas Supplier Water Supplier	PSNH None Jaffrey Water Works
Sanitation Municipal Wastewater Treatment Plan Solid Waste Disposal Curbside Trash Pickup Pay-As-You-Throw Program Recycling Program	Municipal tt Yes none No Mandatory
Telephone Company Cellular Telephone Access Cable Television Access Public Access Television Station High Speed Internet Service: Busin Resid	
PROPERTY TAXES (NH D 2007 Total Tax Rate (per \$1000 of va 2007 Equalization Ratio 2007 Full Value Tax Rate (per \$1000	93.3
2007 Percent of Local Assessed Valu Residential Land and Buildings Commercial Land and Buildings Public Utilities, Current Use, and O	89.6% 9.4%
HOUSING SUPPLY (NH 2007 Total Housing Units	Office of Energy and Planning) 2,547
on the second of the sec	
2007 Single-Family Units Residential Permits, Net Change of 2007 Multi-Family Units Residential Permits, Net Change o 2007 Manufactured Housing Units	1,716 Units 13 663

_			
DEMOGRAPHICS		US Cens	sus Bureau)
Total Population 2007	Community 5.678		County 77,725
2007	5,487		73,993
1990	5.378		70,223
1980	4,349		62,116
1970	3,353		52,364
Census 2000 Demographics			
Population by Gender			
Male 2,627	Female		2,849
Population by Age Group			
Under age 5		333	
Age 5 to 19		1,197	
Age 20 to 34		947	
Age 35 to 54		1,649	
Age 55 to 64		491 859	
Age 65 and over Median Age		38.1 ye	
•			ais
Educational Attainment, popular		over	02 70/
High school graduate or high Bachelor's degree or higher	er		83.7% 24.0%
Dachelor 3 degree of higher			24.070
ANNUAL INCOME, 1999	(US Cens	sus Bureau)
Per capita income			\$21,412
Median 4-person family income			\$48,703
Median household income			\$45,033
Median Earnings, full-time, year	r-round workers		
Male			\$35,349
Female			\$26,773
Families below the poverty leve	1		3.8%
LABOR FORCE		(NH	ES – ELMI)
Annual Average	199		2007
Civilian labor force	2,77	7	2,763
Employed	2,67		2,647
Unemployed	9		116
Unemployment rate	3.5	/o	4.2%
EMPLOYMENT & WAGES		(NH	ES – ELMI)
Annual Average Covered Emplo	oyment	1997	2007
Goods Producing Industries			
Average Employment		,132	1,137
Average Weekly Wage	:	\$641	\$888
Service Providing Industries			
Average Employment		912	1,021
Average Weekly Wage	:	\$348	\$546
Total Private Industry			
Average Employment		,044	2,158
Average Weekly Wage	:	\$510	\$726
Government (Federal, State,	and Local)		
Average Employment		313	366
Average Weekly Wage	:	\$538	\$760
Total, Private Industry plus G	overnment		
Average Employment		,357	2,524
Average Weekly Wage	:	\$514	\$731
n = indicates that data does not	meet disclosure sta	ndards	

Economic & Labor Market Information Bureau, NH Employment Security, 2008. Community Response Received 08/06/08

- Jaffrey Profiles -

EDUCATION AND CHILD CARE

		f Jaffrey-Rindge Cooperati hnology Center, Peterboro		District: SAU 47 Region: 14
Educational Facilities Number of Schools Grade Levels Total Enrollment	Elementary 1 K 1-5 371	Middle/Junior High 1 6-8 413	High School 1 9-12 489	Private/Parochial 2 K 1-12 137
NH Licensed Child Care Facilities	s, 2008: Total F	Facilities: 7	Total Capacity: 146	

Nearest Community College: Manchester; Nashua

Nearest Colleges or Universities: Franklin Pierce University; Keene State; New England; Antioch New England

LARGEST BUSINESSES	PRODUCT/SERVICE	EMPLOYEES	ESTABLISHED
Millpore Corporation	Industrial filter	315	1974
Jaffrey-Ringe School District	Education	300	
TFX Medical, Inc.	Medical tubing	252	1980
DD Bean & Sons	Paperbook matches	125	1938
Good Shepherd Nursing Home	Elder care services	115	1977
Printegra	Graphic design services	89	2003
Belletetes	Hardware store	89	1898
Medefab	Medical devices	50	1990
Johnson Abrasives	Coated abrasives	40	1979
New England Wood Pellet	Wood pellets	40	1998
TRANSPORTATION (distances estimated	from city/town hall) RECREATIO	ON, ATTRACTIONS, AND EVENTS	
Road Access LIS Routes	202 ¥ Mur	nicinal Parks	

I RANSPORTATION (distances estimated from	city/town hall)
Road Access US Routes	202
State Routes	124, 137
Nearest Interstate, Exit I-91 (VT), Exit 3; E Distance	verett Tpk., Exits 7 - 8 32 miles; 33 miles
Railroad Public Transportation	No No
Nearest Public Use Airport, General Aviation Jaffrey - Silver Ranch Runway Lighted? Yes Navigat Nearest Airport with Scheduled Service Manchester-Boston Regional Number of Passenger Airlines Serving Airport	ion Aids? Yes Distance 44 miles
Driving distance to select cities: Manchester, NH Portland, Maine Boston, Mass. New York City, NY Montreal, Quebec	42 miles 138 miles 75 miles 234 miles 274 miles
COMMUTING TO WORK	(US Census Bureau)
Workers 16 years and over	. ,
Drove alone, car/truck/van	77.6%
Carpooled, car/truck/van Public transportation	12.2% 0.7%
Walked	4.1%
Other means	0.0%
Worked at home	5.5%
Mean Travel Time to Work	22.7 minutes
Percent of Working Residents:	
Working in community of residence	43%
Commuting to another NH community	47%
Commuting out-of-state	10%

RECRE	EATION, ATTRACTIONS, AND EVENTS
Х	Municipal Parks
	YMCA/YWCA
	Boys Club/Girls Club
Х	Golf Courses
	Swimming: Indoor Facility
	Swimming: Outdoor Facility
	Tennis Courts: Indoor Facility
Х	Tennis Courts: Outdoor Facility
	Ice Skating Rink: Indoor Facility
	Bowling Facilities
Х	Museums
	Cinemas
	Performing Arts Facilities
Х	Tourist Attractions
X	Youth Organizations (i.e., Scouts, 4-H)
X	Youth Sports: Baseball
Х	Youth Sports: Soccer
	Youth Sports: Football
Х	Youth Sports: Basketball
	Youth Sports: Hockey
X	Campgrounds
X X	Fishing/Hunting
X	Boating/Marinas Snowmobile Trails
x	Bicycle Trails
Ŷ	Cross Country Skiing
Ŷ	Beach or Waterfront Recreation Area
^	Overnight or Day Camps
	Overhight of Day Camps
	Nearest Ski Area(s): Pat's Peak
	Other: Historic District; Monadnock State Park

Economic & Labor Market Information Bureau, NH Employment Security, 2008. Community Response Received 08/06/08

Directory of Taxable Property



	r operty in		Total Assessed	Total Assessed	Total Assessed
Owner's Name	Co_grantee's Name	Location	Land Value	Improvements	Parcel Value
		25 CHARLONNE ST #MAIN	0	0	0
		1-125 FOREST PARK	0	0	0
3 DIONNE ST LLC		3 DIONNE ST	40666	1017	41683
347 MAIN STREET REVOCABLE TRUS		347 MAIN ST	65436	228796	294232
52 FITZGERALD DR LLC		52 FITZGERALD DR	132846	754691	887537
56 PETERBOROUGH ST JAFFREY NH 03452 LLC		56 PETERBOROUGH ST	72033	134994	207027
71 NORTH LLC		71 NORTH ST	34707	43800	78507
81 FITZGERALD DR CONDO ASSOC	% HIGH STANDARD	81 FITZGERALD DR	587586	0	587586
81 FITZGERALD DRIVE, UNIT 2 REALTY TRUST	/official characteristics	81 FITZGERALD DR	0	926726	926726
ABERNETHY, ROBERT G	ABERNETHY, MARIE C	38 FOX RUN LN	297505	302058	599563
ADAMS, DAVID G	ADEINE IIII, MARIE C	FITZWILLIAM RD	2475	0	2475
ADAMS, DAVID G		MILLIKEN RD	2475	0	2473
ADAMS, JAME R		17 MEMORY LN	42370	98993	141363
AHO, DAVID A	AHO, WANDA	FORCIER WAY	2070	0	2070
AHO, MARCUS J	AHO, MICHAEL J	86 PERRY RD	57046	218361	275407
AHO, REID	KROOK, ASHLEY	145 NUTTING RD	52100	77244	129344
ALBEE 2000 FAMILY TRUST, TONYA		180 SQUANTUM RD	88260	244543	332803
ALBIN REALTY LLC		48 NORTH ST	47478	132198	179676
ALBRIGHT, ROSALYN PATRICE		34 HIGHLAND AVE	49580	96132	145712
ALCINDOR, WENDY A		12 AETNA ST	54600	115615	170215
ALDERMAN, HOLLY COMPTON		703 MOUNTAIN RD	77378	170451	247829
ALDRICH, GEOFFREY M		13 STRATTON RD #C	0	162341	162341
ALEX, SHARON A		350 WOODBOUND RD	56339	85261	141600
ALIX, KEVIN L	ALIX, BARBARA	144 MOUNTAIN RD	62073	160887	222960
ALLEN, BRUCE F		RED GATE RD	33829	0	33829
ALLEN, ROBYN L		27 GILMORE POND RD	44221	98470	142691
ALLIANCE ENERGY LLC		50 PETERBOROUGH ST	83858	694546	778404
ALVAREZ, LAURENCE	ALVAREZ, KERRY L	76 WITT HILL RD	72656	169475	242131
AMERICAN LEGION	% US CELLULAR TAX DEPT	20 WEBSTER ST	0	108000	108000
AMES, FORREST	AMES, HESTER A	202 FITZWILLIAM RD	89831	237333	327164
AMES, HEATHER W		SANDERS RD	1692	0	1692
AMES, RICHARD	AMES, HEATHER	12 BLACKBERRY LN	152024	375901	527925
ANDERSON, DONALD	ANDERSON, SARAH E	MOUNTAIN RD	4980	0	4980
ANDERSON, DONALD T	ANDERSON, SARAH E	6 MELISSA CR	0	159492	159492
ANDERSON, DONALD T	ANDERSON SARAH E	944 MOUNTAIN RD	63179	150930	214109
ANDERSON, HOLLY L	ANDERGON ON WATE	21 LORNAS LN	79798	119069	198867
ANDERSON, JASON N	ANDERSON, AMANDA I	47 PROSPECT ST	48613	110242	158855
ANDERSON, KARL E		9 CROSS ST	41399	45432	86831
ANDERSON, LAWRENCE D		SQUANTUM RD	6959	-0-102	6959
ANDREWS, HAROLD	ANDREWS, DONNA	5 KEVIN LN	48980	152638	201618
ANDREWS, MARJORIE C	ANDREWS, DEANNA C	49 FOREST PARK	40300	31370	31370
ANTONUCCIO, LISA M	ANDREWS, DEANNA C	3 NELSON CIR	48300	101685	149985
		8 BIRCH ST	39913	91438	131351
ANTTILA, DAVID					
APK REAL ESTATE LLC		AMOS FORTUNE RD	0	0	0
			49114	0	49114
	ARCECI, VICTORIA S	98 NORTH ST	49400	117944	167344
ARCHAMBAULT REV TRUST, GLORIA		462 SQUANTUM RD	48248	116968	165216
ARCHAMBAULT REV TRUST, RITA M		8 CROSS ST	41172	119472	160644
ARCHAMBAULT REVOC TRUST, RITA M		14 NUTTING RD	39661	105118	144779
ARCHAMBAULT TRUST, RITA M		NUTTING RD	3964	0	3964
ARK INC, THE	%CHARLES W BACON III	DUBLIN RD	542	0	542
ARK INC, THE	%CHARLES W BACON III	DUBLIN RD	135	0	135
ARK INC, THE	%CHARLES W. BACON III	DUBLIN RD	488	0	488
ARK INC, THE		DUBLIN RD	35	0	35
ARK INC, THE	%CHARLES W BACON III	DUBLIN RD	709	0	709
ARK INC, THE					
		DUBLIN RD	67	0	67
ARK INC, THE	%CHARLES W BACON III	DUBLIN RD DUBLIN RD	67 135	0 0	67 135

	Property Inventory	- Year 2008			
Owner's Name	Co_grantee's Name	Location		Total Assessed Improvements	Total Assessed Parcel Value
ARRUDA, PAUL J	ARRUDA, MARY-ELLEN	307 MAIN ST	50420	170109	220529
ARSENEAULT, TREY	ARSENEAULT, DENISE L	12 HUNT RD	39074	122495	161569
ARTHUR FAMILY LTD PARTNERSHIP	% WILLIAM ARTHUR	36 FOX RUN LN	298676	125354	424030
ASCANI, JAMES E	ASCANI, THERESA A	120 SAWTELLE RD	59435	79398	138833
ASCANI, JOSEPH	ASCANI, SHELLY	150 SHERWOOD LN	82189	194520	276709
ASCANI, RUTH E	CARLETON, DAVID ROBERT	41 RIVER ST	41295	84913	126208
ASCANI, STEVEN D	, -	39 RIVER ST	42096	131897	173993
ATKINS, VALERIE A	LICHTER, MICHAEL	396 GILMORE POND RD	294735	450594	745329
AUCOIN, BRENT	AUCOIN, PAULA	78-80 HUNT RD	77739	243714	321453
AUCOIN, BRENT	AUCOIN, PAULA	SQUANTUM RD	32418	150	32568
AUSTERMANN, DONALD J	AUSTERMANN, SALLY C	GILSON RD	335899	44542	38044
AUSTIN, LAURENCE C	AUSTIN, LINDA L	79 NUTTING RD	47616	79841	12745
AUSTIN, ROBERT M	AUSTIN, JO-ANN HARVEY	61 HIGHLAND AVE	51560	121631	17319
AVERY, ELLEN A		12 LABAN AINSWORTH WAY	55899	114795	170694
AYERS, KENNETH M	AYERS KAREN B	99 LACY RD	60155	162091	222246
AYRES, ROBERT G	AYRES SALLY W	GILSON RD	14910	0	14910
AYRES, ROBERT G	AYRES, SALLY W	74 GILSON RD	83853	231355	315208
BABINEAU, MICHAEL A	CROWLEY, SHAUNA J	89 FOREST PARK	0	36341	3634
BABSON, DEBORAH E		116 OLD COUNTY RD	61601	341966	403567
BACON JOINT TRUST, PAUL & JOAN		8 DUSTIN LN	0	152896	152896
BACON REV TRUST, KENDALL F	BACON REV TRUST, DOROTHY	855 MOUNTAIN RD	54275	191981	246256
BACON REV TST, CHARLIE AND JEAN	%CHARLES WALDO BACON III	DUBLIN RD	1073	0	1073
BACON, JAMES H	BACON, SARA L	179 DUBLIN RD	79402	174205	253607
BADGER, DOROTHY	HOYT, JOSEPH N	340 MOUNTAIN RD	82419	220058	302477
BAER INTER VIVOS TST, LEE	BAER INTER VIVOS TST, VIVIENNE F	278 GREAT RD	87161	201563	288724
BAILEY, BRAD A	MISNER, TRACI E	112 FOREST PARK	0/101	33930	33930
BAILEY, CLARKE S	BAILEY, SHELBY	31 TURNPIKE RD	41281	176822	218103
BAILEY, RUTHANNE	DAILET, ONLEDT	OLD COUNTY RD	29882	0	29882
BAILEY, RUTHANNE		64 OLD COUNTY RD	72679	134319	206998
BAILEY, WENDY L		9 DUVAL COOP MH PARK	0	32293	32293
BAILLARGEON, KEVIN A		14 HOWARD HILL RD	49220	92010	141230
BAIRD PAVING & CONTRACTING INC		18 BROOK ST	36866	37051	73917
BAIRD REV TRUST, HARLAN AND JOYCE		9 JUNIPER ST	41260	88051	129311
BAIRD REV TRUST, HARLAN AND JOYCE		22 OAK ST	39799	40102	79901
BAIRD REV TRUST, HARLAN AND JOYCE		RED GATE RD	30829	40102	30829
BAIRD, HARLAN AND JOYCE REV TRUST		16 BROOK ST	37676	98870	136546
BAIRD, JOHN I	BAIRD, LYNDA G	70 RIVER ST	39204	84927	124131
BAKER, JOANNE W	DAIRD, ETNDA O	THORNDIKE POND RD	140000	270	140270
BAKER, JOANNE W		324 THORNDIKE POND RD	130874	91271	222145
BAKER, JUDITH A		25 CHARLONNE ST #5	0	139114	139114
BAKER, TIMOTHY G	BAKER, CAROLINE	5 GROVE ST	40774	77754	118528
BALDWIN IRREVOCABLE TRUST	DAREN, CANCEINE	16 ERIN LN	49400	111794	161194
BALENTINE, JAMES W	BALENTINE, BETTY J	CHADWICK RD	1488	0	1488
BALENTINE, JAMES W	BALENTINE, BETTY JANE	53 CHADWICK RD	56597	296836	353433
BALL, KAREN L	BEAUREGARD, ANTHONY O	27 CHARLONNE ST	46838	132740	179578
BALL, WILLIAM J	BALL, NORMA D	65 DEAN FARM RD	57160	115030	172190
BALLING, KARL W	BALLING, JENNIFER B	154 NUTTING RD	48613	151016	199629
BANGHART FAM REVOC TRUST	DALLING, JENNII EK D	365 THORNDIKE POND RD	331835	266155	597990
BANGHARTTAIN REVOCTROST BANISH, CARL A					
BANK OF NEW HAMPSHIRE	%BOULOS PROP MNGT SVCS	18 ROWLEY CIR GOODNOW ST	57570 15921	145778 4810	203348 20731
	%BOULOS PROP MINGT SVCS %BOULOS PROP MINGT SVCS				
BANK OF NEW HAMPSHIRE BANK OF NEW HAMPSHIRE		GOODNOW ST	5619	58882	64501
	%BOULOS PROP MNGMT SVCS		59002	760094	819096
BANK OF NEW YORK	% FORECLOSURE MANAGEMENT COMPANY % COUNTRYWIDE HOME LOANS, INC	17 CARRIAGE HILL DR	57240	101510	158750
BANK ON NEW YORK		61 HILLCREST RD	57227	109465	166692
	· · · · · · · · · · · · · · · · · · ·		60005	4 400 4 0	004007
BARANOWSKI, ANDREW V	BARANOWSKI, MAGDALENA	15 LEHTINEN RD	62295	142010	204305
BARDSLEY, DONALD S	· · · · · · · · · · · · · · · · · · ·	15 LEHTINEN RD 72 FOREST PARK	0	23200	23200
	BARANOWSKI, MAGDALENA	15 LEHTINEN RD			

	Property Inve	ntory - Year 2008			
Owner's Name	Co_grantee's Name	Location	Total Assessed Land Value	Total Assessed Improvements	Total Assessed Parcel Value
BARLICK, LINDA M	BARLICK, MICHAEL W	31 RIDGECREST RD	47488	123665	171153
BARLOW, DAVID H	BARLOW, KATHLEEN M	92 LORD VIEW DR	62835	224732	287567
BARON, DAVID		696 GILMORE POND RD	74854	127040	201894
BARTLETT, CHRIS N	BARTLETT, JULIA R	66 PRESCOTT RD	64313	270352	334665
BARTLETT, RONALD L	BARTLET, JESSELYN B	103 LACY RD	60305	136367	196672
BARTON, WAYNE D	BARTON, REBECCA L	444 MOUNTAIN RD	70303	166702	237005
BASTOS, ANTONIO	BASTOS, MARIA	13 LAKEWOOD DR	57965	130111	188076
BATCHELDER, WALTER S	BATCHELDER, KATHLEEN	212 NUTTING RD	68533	214674	283207
BAU, PACHA		142 RIVER ST	40928	109474	150402
BAUDLER, ERNEST J	BAUDLER, MARIANNE W	49 SOUTH SHORE DR	58806	115603	174409
BAUS, TARA L	- ,	35 ROWLEY CIR	54651	121922	176573
BEAM, LOUISE F		85 FOREST PARK	0	37876	37876
BEAN AND SONS CO, D D		CHESHIRE ST	3232	0	3232
BEAN AND SONS CO, D D		15 CHESHIRE ST	39923	72778	112701
BEAN AND SONS CO, D D		PETERBOROUGH ST	62277	0	62277
BEAN AND SONS CO, D D		207 PETERBOROUGH ST	240099	511730	751829
BEAN AND SONS CO, D D		13 WHITE RD	0	94172	94172
BEAN ET AL, VERNON JAMES		MATCHPOINT	15369	9000	24369
BEAN JR, HEIRS OF DELCIE D		HARKNESS RD	165	0	165
BEAN JR, HEIRS OF DELCIE D		HARKNESS RD	1815	0	1815
BEAN JR, HEIRS OF DELCIE D		HARKNESS RD (REAR)	4857	ů 0	4857
BEAN JR, HEIRS OF DELCIE D		MAIN ST	2827	0	2827
BEAN JR, HEIRS OF DELCIE D		MAIN ST	879	ů 0	879
BEAN TRUSTEE, MARGARET C	TRUST AGREEMENT	46 MATCHPOINT	106730	348620	455350
BEAN, CLAIRE	THOUT HOREEMENT	343 MAIN ST	79420	345780	425200
BEAN, CLAIRE R		99 HARKNESS RD	82067	142989	225056
BEAN, HEIRS OF DELCIE D		MAIN ST	575	0	575
BEARCE, JAMES R		9 MOWER RD	77600	19150	96750
BEARCE, JAMES R		PEABODY HILL RD	6750	0	6750
BEARCE, JAMES R		149 PEABODY HILL RD	72500	206272	278772
BEAULIEU, JAMES D	MARTIN, JANICE C	8 FELCH RD	48429	124149	172578
BEAUREGARD SR, RICHARD V	BEAUREGARD, EMILY E	50 SQUANTUM RD	47791	122425	170216
BEAUSOLEIL, CECILE A	DEMOREONICO, EMIET E	7 FOREST PARK	0	16843	16843
BEAUSOLEIL, DALE C	BEAUSOLEIL, KELLY A	37 LAKEWOOD DR	58715	103290	162005
BEAVEN II, ROBERT H	DEMOCOLEIE, RELET R	10 TURNPIKE RD	70763	144008	214771
BECKER, JANE B	SCHLICHER ET AL, RICHARD B	GILSON RD	78500	0	78500
BECKETT, THOMAS A	BECKETT, ANGELA R	2 PINE ST	39913	71874	111787
BECKMANN, FREDDIE	BECKMANN, HELMI A	125 PARKER RD	112500	199211	311711
BECKWITH, MARK M	OLSON, MARILYN C	719 MOUNTAIN RD	59794	176682	236476
BEECHAM, ERIC B	BEECHAM, ANGELA C	13 STRATTON RD #B	00104	162341	162341
BEEM, MILTON J	BEEM, JUDITH M	31 SARA DR	82764	131389	214153
BELANGER, PAUL J	QUINN, WENDY J	260 SQUANTUM RD	5628	178085	183713
BELANGER, RITA M	QUINT, WEITET U	98 FOREST PARK	0020	42461	42461
BELFSKY, FRANK	BELFSKY, ADELE M	72 HUNT RD	77167	172023	249190
BELFSKY, FRANK	BELFSKY, ADELE M	SQUANTUM RD	28265	466	249190
BELKIN, RONALD B	SAWTELLE, KELLY A	11 SHERWOOD LN	83809	169371	253180
BELL, DAVID	BELL, LURENE	32 CHARLONNE ST	45779	88043	133822
BELL, JULIET E		36 PEABODY HILL RD	62726	123387	186113
BELL, MICHAEL J	BELL, KAREN G	4 CUTTER HILL RD	86998	370357	457355
BELLEMARE, JAMES		23 WINDY FIELDS LN	48860	136875	185735
BELLETETE & SHEA LLC		432 SQUANTUM RD	48512	85108	133620
BELLETETE & SHEA LLC		440 SQUANTUM RD	63084	313282	376366
BELLETETE & SHEALLC BELLETETE REV TRUST, CHARLOTTE M		284 MAIN ST	54620	285040	339660
BELLETETE REV TRUST, CHARLOTTE M BELLETETE REV TRUST, REYNOLD A		11 NORTH ST	54620 41406	285040 25711	67117
BELLETETE REV TRUST, REYNOLD A		15 NORTH ST	47791	172493	220284
BELLETETE REVOC TRUST, JOHN E		19 OLD MILL RD	62519	156909	219428
DELLETETE DEVICE TOUET NAMEY N		CILSON PD	00=40	∧	00510
BELLETETE REVOC TRUST, NANCY N BELLETETE REVOC TRUST, NANCY N		GILSON RD 88-90 MCCOY RD	88548 87078	0 247904	88548 334982

	Property line		Total Assessed	sessed Total Assessed Total Asse		
Owner's Name	Co_grantee's Name	Location	Land Value		Parcel Value	
BELLETETE'S INC		18 BOURGEOIS ST	27380	56	27436	
BELLETETE'S INC		11 DIONNE ST	22216	1950	24166	
BELLETETE'S INC		51 PETERBOROUGH ST	515685	1639094	2154779	
BELLETETE'S INC		80-82 PETERBOROUGH ST	449285	1703531	2152816	
BELLETETE, CANDICE E		33 HIGHLAND AVE	50120	124413	174533	
BELLETETE, DAVID R	BELLETETE, NANCY N	GILSON RD	60000	3996	63996	
BELLETETE, ERNEST J	BELLETETE, PAULA A	24 DAVIDSON RD	49005	160246	209251	
BELLETETE, MICHELE A	% SUZANNE MERRILL	150 GILSON RD	335635	209820	545455	
BELLETETE, NORMAN E	BELLETETE, JOYCE A	65 HILLCREST RD	49423	115333	164756	
BELLETETE, SARA C	ABITZ, AARON J	151 CRESTVIEW DR	64423	234910	299333	
BELLETETES INC		16 BOURGEOIS ST	37282	364	37646	
BELLETETES INC		65 PETERBOROUGH ST	18296	1300	19596	
BELLETETES INC		69 PETERBOROUGH ST	88530	19500	108030	
BELLETETES INC		77 PETERBOROUGH ST	35553	103102	138655	
BELLIVEAU, NORMAN J		26 FOREST PARK	00000	20975	20975	
BENEDEK REALTY TRUST		GILSON RD	72000	390	72390	
BENEDEK REALTY TRUST		87 GILSON RD	92579	113310	205889	
BENJAMIN PRESCOTT INN JAFFREY		433 TURNPIKE RD	57878	418254	476132	
			57151		208549	
BENNETT, APRIL L		4 DAVIDSON RD		151398		
BENNETT, BARBARA A BENNETT, BONNIE B			0 108582	31149 284630	31149 393212	
		35 CUTTER HILL RD				
BENNETT, EVERETT G	BENNETT, ELEANOR M	75 FOREST PARK	0	37043	37043	
BENNETT, JAMES R	BENNETT, MARIE T	47 SOUTH SHORE DR	58954	231383	290337	
BENNETT, KEVIN D	NAGLE, MICHAEL J	177 BRYANT RD	91811	349327	441138	
BENNETT, WAYNE D	BENNETT, ROBERTA L	87 HEATH RD	69615	191600	261215	
BENTO, ROBERT		42 FOREST PARK	0		28810	
BERARD, JOANNE		6 MONADNOCK VIEW DR	67954	131849	199803	
BERGERON ET AL, SHEILA	SPEENEY ET AL, EUGENE M	531 NORTH ST	58370	135031	193401	
BERGERON JR, LIONEL R	BERGERON, KELLY A	112 MICHIGAN RD	57995	116270	174265	
BERGERON SR, LIONEL R	BERGERON, SHEILA	50 EMERY RD	49136	127825	176961	
BERGERON, ALISON L	BERGERON, CHRISTOPHER R	30 EMERY RD	62117	150365	212482	
BERGERON, JUDITH A		27 COBURN WAY	0		164709	
BERGERON, MATTHEW T	BERGERON, CHRISTINE A	15 KEVIN LN	48980	131928	180908	
BERGERON, SARAH C	BERGERON, JULIAN J	300 NUTTING RD	96052	237874	333926	
BERGERON, THEODORE J	BERGERON, JONI M	21 HARRIET LN	67954	134391	202345	
BERNARD, GERARD P		41 FOREST PARK	0	26725	26725	
BERNARD, VINCENT L	BERNARD, TERI J	30 OLD MILL RD	0	78443	78443	
BERNIER, DALE M	BERNIER, JENNIFER D	35 DARCIE DR	57935	135667	193602	
BERNIER, GEORGE	KENNEY, DOREEN	64 NUTTING RD	48025	92163	140188	
BERNIER, JUDITH M		107 FOREST PARK	0	40472	40472	
BERNIER, RICHARD R		354 SQUANTUM RD	59495	126494	185989	
BERRY, JOHN W	BERRY, LAURA L	29 SOUTH SHORE DR	58235	128477	186712	
BERTRAM, KERRI L		10 COLTON DR	0	152306	152306	
BEST, GARY A	BEST, DAYLE A	29 MONADNOCK VIEW DR	67979		218630	
BEST, SANDRA		44 MCCOY RD	58575	83873	142448	
BEST, SANDRA		THORNDIKE POND RD	39733	0	39733	
BEST, SANDRA A		GILSON RD	34000	2340	36340	
BEST, SANDRA A		54 MCCOY RD	64423	155065	219488	
BETHESDA PROPERTIES LLC		15 FITCH RD #5	54336	260737	315073	
BETHESDA PROPERTIES LLC		27 FITCH RD	105654	0	105654	
BETHESDA PROPERTIES LLC		18-20 HADLEY RD	78519	179178	257697	
BETOURNEY, SUSAN M		47 FOREST PARK	0	33606	33606	
BHATTI, SUHAIL A	BHATTI, BRENDA L	121 OVERVIEW DR	68119	212157	280276	
BIBEAU REALTY TRUST		59 HOWARD HILL RD	50060	145534	195594	
BIDDER, AMY L		30 OAK ST	40577	70492	111069	
BIRCH, JAMES D			12276	0	12276	
BIRCH, SAMES D	BIRCH, LINDA E	BRIGHAM RD	12270	0	12210	
BISHOP, THOMAS F	BIRCH, LINDA E BISHOP, BARBARA C	341 SQUANTUM RD	57995	133320	191315	

owner's Name Co. grantee's Name Location Land Value Improvement Parce BIXLER, SIDNEY R BLOCK, STEPHNER MATTIN BLOCK, STEPHNER ADDR, STEPHNER BLOCK, STEPHNER B		Floperty live		Total Assessed	Total Assessed	Total Assessed
BLORK STEPHANE MARTIN SQUANTUM RO 67080 0 BLACK RONALD A BLACK RAME. GUINATUM RO 6708 11083 BLACK RONALD A BLACK RAME. GUINATUM RO 4038 11083 BLACK RONALD A SCREEN GUINATUM RO 4038 11083 BLACK BERRY LANE LLC % GREEN 380 MAN ST 6442 14946 BLACK BERRY LANE LLC % GREEN 380 MAN ST 4440 0 BLAR RUCK R BLAN, SAUNACO 11 PROSPECTS ST 4808 11334 BLAR RUCK R BLAN, SAUNACO 11 PROSPECTS ST 4808 11352 BLAR RUCK R BLAN, SAUNACO 11 PROSPECTS ST 4808 11652 BLAR RUCK R BLAN, SAUNACO 11 PROSPECTS ST 4808 11652 BLAR RUCK R BLAN, SAUNACO 11 PROSPECTS ST 4808 14507 BLAR RUCK R BLAN, SAUNACO 11 PROSPECTS ST 4808 11652 BLAR RUCK R BLAN RUCK R 31 MUNTAIN RD 5803 14652 BLAN RUCK R 11 RUCK	Owner's Name	Co_grantee's Name	Location			Parcel Value
BLORK, STEPHANE MARTIN SQUARTUM RD 67080 0 BLACK STEPHANE MARTIN SACK ARE NET SQUARTUM RD 4038 110833 BLACK STEPHANE MARTIN SACK ARE NET 6 TYLER HUR RD N 4038 110833 BLACK STEPHANE MARTIN SACK ARE NET 4038 110833 110833 BLACK STEPHANE MARTIN SACK ARE NET 3002 0 184000E 1900 110803 <td< td=""><td>BIXLER, SIDNEY R</td><td></td><td>769 GILMORE POND RD</td><td>113025</td><td>151968</td><td>264993</td></td<>	BIXLER, SIDNEY R		769 GILMORE POND RD	113025	151968	264993
BLACK BLACK DALINE S BTVER HILE D 40385 116863 BLACKERRY LANE LLC % GREEN GILMORERY LANE LLC % GREEN						67806
BLACK BLACK DAALENE S BTYLER HIL RD 40385 116853 BLACKEERRY LANE LLC % GREEN GILACKEERRY LANE LLC % GREEN					0	8075
BLACKERRY LAVE LLC % GREEN GREAN 10 BLACKERY LN 8650 59170 BLACKERRY LAVE LLC % GREEN GRLANKON 0100000000000000000000000000000000000		BLACK DARLENE S			116653	157038
BLACKBERRY LAVE LLC % GREEN GILMORE PORD RD REAR (W/S) 332 0 BLACKBERRY LAVE LLC % GREEN 300 MAN ST 64820 144466 BLACKBERRY LAVE LLC % GREEN MOURTAN RD (REAR) 4440 0 BLAR, BRUCE R BLAR, SLORA E 15 NELSON GR 4856 118.48 BLAR, BRUCE R BLAR, SLORA E 15 NELSON GR 3322 14920 BLAR, MURCH R BLAR, SLORA E 16 GLAPTREY NUN 34326 116572 BLAS, MURAEL J BLAR, SLORA E 31 MOURTAIN RD 68363 24256 BLAS, MURAEL J 31 MOURTAIN RD 68050 24256 116562 BLAS, MURAER W 31 MOURTAIN RD 68050 24256 116562 BLANG HETE, INDA A 16 PLATARTON DRPO 15256 116562 BLANG HETE, INDA A 16 PLATARTON DRPO 15256 116562 BLANG HETE, INDA A 15 NURTING RD 15362 116562 BLANG HETE, INDA A 15 NURTING RD 15362 116562 BLOLD, KEWN 15 NURTING RD 20182		% GREEN		66580	58170	124750
BLACKERRY LAKE LLC % GREEN 380 AMR ST 64.80 144966 BLANE RRAW, J BLANE, SHANKOK 11 PROSERCT ST 48.66 113848 BLANE, RRAW, J BLANE, SCOLEEN C 100 JATAN RD (REAR) 48.67 12027 BLAR, BRAW, J BLAR, SCOLEEN C 100 JATAN RD (REAR) 50.77 12027 BLAS, MICHAEL J BLAS, SCOLEEN C 100 JATAN RD (REAR) 50.63.6 24.25.6 BLAS, MICHAEL J BLAS, SCOLEEN C 100 JATAN RD (REAR) 60.63.6 24.25.6 BLAS, MALTER W 31 MOUNTAIN RD (S0.50.63.6 24.25.6 110.66.1 10.16.1 BLAS, SCOLEEN C 51 NORTH ST 47.50.0 665.0 110.71.1 110.70.1						3032
BLACKERNY LANE LLC % GREEN MCM MCM MCM MCM MCM BLAN, BRUCE R BLAN, SHANNO K 11 PROSPECTST 46569 17112 BLAR, GAL 12 WIMOY FELDS LN 48269 17112 BLAR, GAL 27 WIMOY FELDS LN 48269 17112 BLAR, GAL 27 WIMOY FELDS LN 48269 17112 BLAR, GAL 27 WIMOY FELDS LN 48269 17112 BLAR, MCMEL 108, MCMTEL M 82576 14567 BLAR, MCMETE 107, MCMETA 6015 101801 BLAR, MCHETE, ELZABETH N 111 FELATATION DR 132640 11662 BLANCHETE, LINDAA BLOG, DRARET 111 FELATATION DR 132640 11662 BLANC, MCHETE, MCM 500 CORRET 111 FELATATION DR 132640 11662 BLOG, DRARET BLOG, DRARET 111 FELATATION DR 132640 11662 BLANC, MCHETE, MCM 500 CORRET 111 FELATATION DR 13264 11662 BLANC, MCHETE, MCM 500 CORRET 552 DUBLIN 53202 5643 <td></td> <td></td> <td></td> <td></td> <td>148496</td> <td>213316</td>					148496	213316
BLAN, BRJUCE R BLAN, SHANNON C 11 PRAGE 11 PRAGE 45506 BLAR, FRAN, J BLAR, CORNA E 27 WINDY FIELDS LN 48289 117136 BLAR, CALL 27 WINDY FIELDS LN 84767 85167 BLAR, CALL 31 MOLITAN RD 8476 85161 BLAR, MCHAEL J BLAS, COLLEEN C 31 MOLITAN RD 85676 25650 BLAR, MCHAEL J SANDRITA RD 56776 25650 25650 BLAN, CHETTE LUNDA A 51 NORTH ST 61016 101861 11642 BLANCHETTE LEJART IN N 51 NORTH ST 61016 115266 116542 BLANCHETTE LEJART IN N 11 NATATION DR 83563 114823 BLOD, MICHAEL G BLODD, BRIDET TH 152 NUTING RD 8010 133936 BLOD, MICHAEL G BLODD, BRIDET TH 152 NUTING RD 8010 133936 BOULLA, KEVIN BOOLS, BRENDA 19 RIVER ST 3240 54562 BOULLA KEVIN BOOLS, BRENDA 19 RIVER ST 3240 15518 BOULLA KEVIN BOOLS, BRENDA						440
BLAR, RANKJ BLAR, GLORIA E 15.00 CR 66777 120207 BLAR, GAL 27 WINDY FILDS IN 4368 17178 BLAS, MICHAEL J BLAS, COLLEEN C 136 MOUNTAIN RD 53426 144672 BLAS, MALTER W 33 MOUNTAIN RD 56368 242528 BLACHETTE, LIZABETH N 22 NORTH ST 61015 10166 BLACHETTE, LIZABETH N 22 NORTH ST 61015 10166 BLACHETTE, LIZABETH N 22 NORTH ST 61015 10166 BLACHETTE, LIZABETH N 52 NORTH ST 61015 10166 BLACHETTE, LIZABET N 1000TAR NOR 60105 10166 BLACHETTE, LIZABETH N 12 NUTRIN RD 53508 114823 BLACHETTE, LINDA A BLODO, BRIDGET H 12 NUTRIN RD 59169 13908 BOODEXEWC, JOHN BOWARD BOORLA, KATHRYN LTONA 19 RIVER ST 3362 56462 BOLLA, CERARD TONA BONILLA, KATHRYN LTONA 19 SOUTH SKORD 5835 504 BOLDR, KEYN S 19 SOUTH SKORD 5835 50462 203305					118348	166934
BLAR, GAL 2700, MDY FIELDS LN 42826 117126 BLAS, MCHER J BLAS, COLLEEN C 31 MOUNTAIR RD 58776 85161 BLAS, MCHER W 33 MOUNTAIR RD 58776 85161 BLAS, MCHER W 33 MOUNTAIR RD 58776 85161 BLAS, MCHETT, ELZABETH N 33 MOUNTAIR RD 58766 85161 BLAS, MCHETT, ELZABETH N 12750 47540 66550 BLANCHETT, ELZABETH N 10 FECTORE R 47400 71165 BLANCHETT, ELZABETH N 10 FECTORE DR 47400 71165 BLANCHETT, ELZABETH N 10 FECTORE R 132568 11652 BLAS, SCRIBHER R BUSS, SCRIBHER R BUSS, SCRIBHER R 318000 50180 BLOOD, MCHAEL G BOOLEX, JOHN 502 DUE, IN RD RAR RD 50180 138988 BOOLE, SCHIN, CONN BOOLES, JOHN EDWARD 502 DUE, IN RD RAR RD 66452 12018 BOULLS, JOHN EDWARD BOULLS, JOHN EDWARD 502 DUE, IN RD 94561 12018 BOULLS, JOHN EDWARD BOULLS, JOHN EDWARD 502 DUE, IN RD 50210						176984
BLAIS, MUCHAREL J BLAIS, COLLEEN C 136 (AJAFTREY KD 53428 146572 BLAIS, MULTER W 31 MOUNTAIN RD 5976 65161 BLAS, MULTER W 32 MOUNTAIN RD 58038 242528 BLANCHETTE, LUZABETH N 51 MOUNTAIN RD 58038 242528 BLANCHETTE, LUZABETH N 51 MOUNTAIN RD 61015 10181 BLANCHETTE, LUDA A 10 FLETCHER DR 61017 10181 BLANCHETTE, LUNDA A 10 FLETCHER DR 61017 11082 BLANCHETTE, LUNDA A 10 FLETCHER DR 11082 11082 BLOOD, MCHAEL G BLOOD, BRIDGET H 110 RUTIN RD 50180 1139308 BOOD, MCHAEL G BLOOD, MCHAEL G 50011.4, KATHRYN L TONA 19 RUER ST 53623 50462 BOLLL, CARABD TONA BONILLA, KATHRYN L TONA 19 SOUTH SHORE DR 51662 203030 BONLLA, CARABD TONA BONSE, MARN ST 37430 70648 200764 BOLOD, MCHAEL J, MART BOSSE, RARN C BOSSE, RARN S 14 BURST CT 217087 BOLLS, CERABD TONA BOSSE, CARI						219415
BLAIS, WALTER W SH MOUNTAIN RD S976 B6161 BLAIS, WALTER W 33 MOUNTAIN RD S9036 242526 BLANCHETTE, BLZABETH N 93 MOUNTAIN RD 58036 242526 BLANCHETTE, UNDA A 91 NORTH ST 47540 66550 BLANCHETTE, PETER R 11 PLANTAITON DR 132546 10156 BLG LIC 11 PLANTAITON DR 132546 116542 BLOOD, MCARAEL G BLOOD, BRIDGET H 12 RUNTAIN RD 8563 114823 BLOOD, MCARAEL G BLOOD, BRIDGET H 12 RUNTAIN RD 9315 00180 BOULES, JOHN MRN DOGDZEWIC, PATRICIA 52 DUBLEM NRD 93315 0 BOILES, JOHN MRN BONILLA, KATHRYN L TONA 79 PERKY RD 54182 209305 BOILES, JOHN MRD T BOOSSE, DANIELLE U 19 BUBY CT 42267 122316 BOSSE, RAY C BOSSE, RAYN S 14 BUAN ST 37430 70546 BOSSE, NORMAN C BOUGHER, RCOCABLE TRUSTS (RAE) 19877 202617 122827 122361 BOSSE, RAYN S 14 BUAN ST <		BLAIS, COLLEEN C				239098
BLARS, WALTER W \$30 MOUNTAIN RDD \$50,30 242626 BLANCHETTE, LIZABETH N \$20 NORTH ST \$176 6105 101681 BLANCHETTE, LINDA A 10 FLETCHER DR \$11 NORTH ST 6105 101681 BLANCHETTE, LINDA A 10 FLETCHER DR \$12564 115622 BLGD, MICHAEL G BLODD, BRIDGET H 12 RUTINO RD 50180 133908 BGOZEWIC, OATNICA BGOZEWIC, PATRICIA 520 MOUNTAIN RD 50180 133908 BODLES, JOHN EDWARD BOOKS, BRENDA 12 RVER ST 520 MOUNTAIN RD 5815 0 BOLLES, JOHN EDWARD BONILLA, KATHRYN L TONA 13 SOUTH SHORE DR 58415 136403 BOLLES, JOHN EDWARD BONILLA, KATHRYN L TONA 13 SOUTH SHORE DR 58415 136403 BOLLES, JOHN EDWARD BONICLE, KATHYN L TONA 13 SOUTH SHORE DR 5845 138403 BOLLES, JOHN EDWARD BONICLA, KATHRYN L TONA 19 EBYN CT 37363 13646 BOLLES, GORGENCO, CORA BOSSE, RORMAN THONA BOSSE, NORMAN THONA 5845 138404 BOUGRER, ROCORABE TRUSS (143937
BLANCHETTE, ELIZABETTH N 47540 66500 BLANCHETTE, PETER R 511 NORTH ST 61015 101661 BLANCHETTE, PETER R 11 PLANTATION DR 1322546 116542 BLISS, SCRIBNER BLUSS, SUSAN K 17 HONTING PARK RD 85563 114823 BLOOD, MICHAEL G BLOOD, BRIDGET H 152 MUINTAIN RD 90170 98561 BOCIN, KEVIN 52 DUBLIN RD 98315 0 BONILLA, KATHRYN L TONA 19 SIVER ST 35202 56462 BONILLA, GERRO TONA BONILLA, KATHRYN L TONA 19 SUDT HSHORE D 5882 209305 BONILLA, KATHRYN L TONA 19 SUDT HSHORE D 5882 209305 BONILLA, KATHRYN L TONA 19 SUDT HSHORE D 18 SUDT HSHORE D<						300562
BLANCHETTE, LINDA A 511 NORTH ST 61015 101861 BLANCHETTE, LINDA A 17 FLANTATION DR 132546 116542 BLANCHETTE, LINDA A 17 FLANTATION DR 132546 116542 BLSS, G SCRINER BLISS, SUSAN K 71 TROTING PARK RD 85563 114823 BLOOD, MICHAEL G BLOOD, BRIDGET H 52 NUTTING RAR RD 90170 98661 BOOLK, CJOHN BOGDZEWIC, PATRICIA 52 NUTING PARK RD 98135 0 BOULLA, GERARDO TONA BONILLA, KATHRYN L TONA 19 SUCTIN SPARK PR 88415 13403 BORLIL TRUSTEE, LINDA L 52 OLDINR NDY 0 152189 19804 BOREL TRUSTEE, LINDA L 50 SEE, ANY S 10 ALBY ST 100187 19804 BOREL TRUSTER, LINDA L 50 SEE, ANY S 10 ALBY ST 100187 19804 BOSES, ROMAN M TRACEY, JANE 10 ALBY ST 100187 19804 BOUCHER, ROCCABLE TRUSTS (R&E) 00 DUREAL MORT MARD 60201 19804 BOUCHER, ROCCABLE TRUSTS (R&E) 00 DUREAL MORT MARD 60305 119877						114090
BLANCHETTE, PETER R 10 FLETCHER DR 41400 71165 BUGLIC 11 FLANTATION DR 132646 116542 BLOSD, GS GRIBNER BLUSS, SUSAN K 71 TROTTING PARK RD 85683 114823 BLOOD, MICHAEL G BLOOD, BRIDGET H 152 NUTTING RD 5010 33908 BOOLD, KEYN 19 RUFER ST 3520 DUILTS, IRD 38315 0 BOILLS, SERARD TONA BONILLA, KATHRYN L TONA 19 SUTH SHORE DR 88415 136403 BONILLS, ERRARD TONA BONILLA, KATHRYN L TONA 19 SUTH SHORE DR 88415 136403 BOKEL TRUSTEE, LINDA L 28 OGENR WAY 0 152198 BORSE, RARD TONA BOSE, ANY S 148 MAIN ST 37430 70648 BOSSE, NORMAN C BOSSE, NORMAN RD 56393 119997 BOSSE, NORMAN G BOUCHER, ROCARLE TRUSTS (R&E) 313 MOUNTAIN RD 63021 119247 BOUCHER, ROCARLE TRUSTS (R&E) 313 MOUNTAIN RD 63035 119972 BOUCHER, ROCARLE TRUSTS (R&E) 314004111100 RD 63035 127050 BOUDREAU, MECARD A						162876
BLG LLC11 PLANTATION DR122546116542BLISS, G SCRIPRERBLISS, SUSAN K11 TROTTING PARK RD650180133008BLOOD, RRIDGET H152 NUTTING RD50180133008BOCIZEWIC, JOHN500EZWIC, PATRICIA500UNITAIN RD5520256462BOLLES, JOHN EDWARD19 RIVER ST3520256462BONLLA, GERARDO TONABONILLA, KTHRYN L TONA19 SOUTH SHORE DR58415138403BOCKS, EDWARD TBOSSE, RANY S148 MIN ST5743070548BOSSE, JR, GRAY CBOSSE, AMY S19 BUBY CT49267122361BOSSE, JR, GRAY CBOSSE, AMY S19 BUBY CT49267122361BOSSE, JR, GRAY CBOSSE, JR, ADNELLE U19 LIBSY CT49267122361BOSSE, JR, GRAY CBOSSE, JR, ADNELLE U19 LIBSY CT49267122361BOSSE, JR, GRAY CBOSSE, JR, ADNELLE U19 LIBSY CT49267122361BOUCHER, REVOCABLE TRUSTS (R&E)31 MOUNTAIN RD69393139906BOUCHER, REVOCABLE TRUSTS (R&E)31 MOUNTAIN RD693512767BOUCHER, REVOCABLE TRUSTS (RAE)BOUREAU, JODI L(EVEVIN LIN50646117267BOUREAU, EDWARD JMILES, CAROL A423 NUTTING RD4857975150BOUREAU, CHARADBOUREAU, CLAIRE M344 SOUNTAIN RD60935117064BOUREAU, CLAIRE M344 SOUNTAIN RD60969119729BOUREAU, CLAIRE MSANDERS RD REAR154500BOUREAU, CLAIRE M57 HILLCREST RD56096 </td <td></td> <td></td> <td></td> <td></td> <td></td> <td>112565</td>						112565
BLISS, SCRINNER BLISS, SUSAN K 71 TROTTING PARK RD 5563 114823 BLOOD, MICHAEL G BLOOD, MICHAEL G 520 MOUNTAIN RD 90170 38561 BORDALZEWIC, JOHN BORDALZEWIC, JOHN 520 MOUNTAIN RD 90170 38561 BOLLAS, SUMAN S20 MOUNTAIN RD 520 JUBLIN RD 5820 JUBLIN RD 5820 JUBLIN RD 5862 203035 BOLLAS, SUMARD T BONILLA, KATHRYN L TONA 130 JUHS HORE DR 58315 0 BONKS, EDWARD T BOOKS, BRENDA 78 PERRY RD 51862 203935 BORELT, TRUSTEF, LINDA L 20 SSE, OREMAN G BOSSE, ADRELLE U 148 MAIN ST 37430 70648 BOSSE, NORMAN G BOSSE, ADRELLE U 148 MAIN ST 37430 122478 BOSSE, NORMAN G BOSSE, ADRELLE U 148 MOUNTAIN RD 48520 119877 BOUCHER, ROCGER R TRACEY, JANE 77 SOUANTUM RD 48520 122481 BOUGHER, MCGER R BOUCHER, ROCGER R 148 MAIN ST 30300 57555 BOULERA, MCRARD J BOUDREAU, MICHAEL J 57 HILLOREST RD 66386<						249088
BLOOD, MICHAEL G BLOOD, BIRDGET H 152 NUTTING RD 50180 133008 BOGDZEWIC, JOHN BOGDZEWIC, PATRICIA 520 MOUNTAIN RD 99170 989561 BOLLB, JOHN EDWARD BONILLA, KATHRYN L TONA 19 RIVER ST 35202 56462 BONILLA, GERARDO TONA BONILLA, KATHRYN L TONA 19 SOUTH SHORE DR 59415 134403 BOOKS, EDWARD T BOSSE J, KORMARD T 28 COBURN WAY 0 152198 BOSSE J, RARY C BOSSE, JANY S 144 MAIN ST 75430 70548 BOSSE J, RARY C BOSSE, JANNELLE U 19 LIBY CT 49267 122361 BOSSE, NORMAN C BOSSE, ALMY S 314 MOUNTAIN RD 5993 139906 BOUCHER, REVOCABLE TRUSTS (R&E) 311 MOUNTAIN RD 5993 139906 BOUCHER, REVOCABLE TRUSTS (R&E) 311 MOUNTAIN RD 5993 139906 BOUREAU, LOWRAN J MILES, CAROL A 423 NUTTING RD 4212 210068 BOUREAU, LOWRAN J MULES, CAROL A 423 NUTTING RD 4545 7550 BOUREAU, LOWRAN J BOUREAU, LORRAN SAND		BLISS SUSANK				200386
BOGDZEWIC, JOHN BOGDZEWIC, PATRICIA 520 MOUNTAIN RD 90170 98561 BOLIN, KEVN 552 DUBLIN RD 98315 0 BOLLS, SJOHN EDWARD 552 DUBLIN RD 98315 0 BOULLS, KARPD TONA BONKS, BEWNARD T 98014 138403 BOOKS, EDWARD T BOOKS, BERNDA 78 PERRY RD 51862 209305 BORSE, INTREEL, INDAL 28 COBURN WAY 0 152198 BOSSE, DORMAN C BOSSE, ADMILLE U 19 IBBY CT 49267 122361 BOSSE, NORMAN C BOSSE, CORMAN C 6532 LOBURN RD 57 HITZWILLIAM RD 69939 139906 BOUCHER, ROGER R BOUCHER, ROGER R BOUCHER, ROGER R 6320 HUTING RD 62021 12412 BOUDERALI, MICHAEL J BOUDREAU, JODI L 16 KEVIN IN 50648 127667 BOUDERALI, MICHAEL J BOUDREAU, JODI L 16 KEVIN IN 50648 127667 BOUDERAU, MICHAEL J BOUDREAU, MICHAEL J 50408 127950 12906 BOUDREAU, MICHAEL J BOUDREAU, MICHAEL J 50408 127950 1						184088
BOLLES, JOHN EDWARD 19 RIVER ST 35202 56462 BOILLES, GERARDO TONA BONILLA, KATHRYN L TONA 19 SOUTH SHORE DR 58415 136403 BONK, EDWARD T BOSKS, BRENDA 19 RPERRY RD 51882 20305 BORSE, LINDA L 20 COBURN WAY 0 152198 BOSSE, RORMAN C BOSSE, ANNELLE U 19 LIBBY CT 49267 122361 BOSSE, NORMAN C BOSSE, JANIELLE U 19 LIBBY CT 49267 122361 BOSSE, NORMAN C BOSSE, JANIELLE U 19 LIBBY CT 49267 122361 BOUCHER, ROER R BOUCHER, LORRAINE 31 MOUNTAIN RD 59393 139906 BOUDREAU, MICHAEL J BOUDREAU, COLA 42126 2100068 BOUDREAU, MICHAEL J BOUDREAU, JODI L 16 KEVIN LIN RD 42126 210066 BOUDREAU, TIMORTH W BOUDREAU, CLAIRE M 34 420UANTUM RD 60395 127050 BOUDREAU, TIMORTH W BOUDREAU, CLAIRE M 34 420UANTUM RD 6939 0 BOUDREAU, SCRARD A 54662 0 17750 17750 17750<						188731
BOLLES, JOHN EDWARD 552 DUBLIN RD 98315 0 BONILLA, KATHRYN L TONA 19 SOUTH SLORE OR 58415 136403 BOOKS, EDWARD T BOOKS, BRENDA 79 PERRY RD 58415 136403 BORSE JR, GARY C BOSSE JR, MY S 148 MAIN ST 37430 70548 BOSSE JR, GARY C BOSSE, DANIELLE U 19 LIBBY CT 49267 122361 BOSSE, NORMAM K TRACEY, JANE 311 MOUNTAIN RD 69039 139906 BOUCHER, ROGGE R BOUCHER, ROGGE R, GGE R BOUCHER, ROGGE R 423 MUTING RD 62021 182412 BOUDERAU, EDWARD J MILES, CAROL A 423 MUTING RD 48529 75150 BOUDERAU, HECTOR A 992 RUTTING RD 48579 75150 BOUDERAU, HECTOR A 540 DUREAU, CLAIRE M 540 CONTOCCOCK AVE 48579 75150 BOULEY, GERARD A 541 CRAITIN RD 6993 0 0 19729 BOUDERAU, HECTOR A 540 CONTOCCOCK AVE 48501 MUTING RD 6933 127050 BOULEY, GERARD A 540 CONTOCCOCK AVE 48501 <t< td=""><td></td><td>BOODZEWIC, FATRICIA</td><td></td><td></td><td></td><td>91664</td></t<>		BOODZEWIC, FATRICIA				91664
BONILLA, GERARDO TONA BONILLA, KATHRYN LTONA 19 SOLTH SHORE DR 58415 136403 BOOKS, EDWARD T BOOKS, BERNDA 78 PERRY RD 51862 20305 BOSSE JR, GAY C BOSSE, ANY S 148 MAIN ST 73740 70548 BOSSE JR, GAY C BOSSE, JANIELLE U 19 LBBY CT 49287 122361 BOSSE, RIG, GAY C BOSSE, JANIELLE U 19 LBBY CT 49287 122361 BOSSE, RIG, GAY C BOSSE, JANIELLE U 19 LBBY CT 49287 122361 BOUCHER, ROGER R BOUCHER, LORRAINE 31 MOUNTAIN RD 59339 139906 BOUDERAU, MICHAEL J BOUDREAU, JODI L 16 KEVIN ING RD 42128 210068 BOUDREAU, MICHAEL J BOUDREAU, JODI L 16 KEVIN ING RD 60935 127050 BOUDREAU, TIMOTHY W BOUDREAU, CLAIRE M 344 SQUANTUM RD 60935 127050 BOULEY, GERARD A 57 HILCREST RD 66096 119729 0 BOULERU, TIMOTHY W BOUDREAU, TIMOTHY W SANDERS RD REAR 1545 0 BOULEY, GERARD A 57 HILCR						
BOOKS, EDWARD T BOCKS, BRENDA 74 PERRY RD 51862 209305 BORELL FUNDA L 26 OBURN WAY 0 152198 BOSSE, IAR, GARY C BOSSE, MAY S 148 MAIN ST 37430 70548 BOSSE, NORMAN C BOSSE, ANJ S 148 MAIN ST 49267 122361 BOSSE, NORMAN M TRACEY, JANE 77 SQUANTUM RD 46520 119877 BOULCHER, REVOCABLE TRUSTS (R&E) 331 MOUNTAIN RD 59939 139906 BOUCHER, ROGER R BOUCHER, LORRAINE 574 FITZWILLIAM RD 6221 122841 BOUDREAU, EDWARD J MLES, CAROL A 423 NUTTING RD 42126 210068 BOUDREAU, HECTOR A BOUDREAU, UNCHAR D 60935 127080 BOUDREAU, HECTOR A BOUDREAU, CLAIRE M 344 SQUANTUM RD 60935 127080 BOULEY, GERARD A SANDERS RD (REAR) 56096 119729 BOULEY, GERARD A SANDERS RD (REAR) 56096 119729 BOULEY, GERARD A SANDERS RD (REAR) 56096 127080 BOULEY, GERARD A SANDERS RD (REAR)		DONIULA KATURYNU TONA				98315
BORELL TRUSTEE, LINDA L 28 COBURN WAY 0 152188 BOSSE R, GARY C BOSSE, AMY S 148 MAIN ST 37430 70548 BOSSE, RORMAN C BOSSE, MAY S 148 MAIN ST 37430 70548 BOSSE, NORMAN M TRACEY, JANE 375040 46520 119877 BOSSE, NORMAN M TRACEY, JANE 331 MOUNTAIN RD 5939 139906 BOUCHER, ROCCABLE TRUSTS (R&F) MUES, CAROL A 423 NUTTING RD 62021 182412 BOUDREAU, MICHAEL J BOUDREAU, JODI L 16 KEVIN LN 50648 127867 BOUDREAU, INCHAEL J, EDWARD J BOUDREAU, CLAIRE M 344 SOLIANTUM RD 60335 127050 BOUDREAU, INCHAEL J, ECTOR A 992 RUTTING RD 4857 75150 BOUDREAU, INCOTARD A 57 HILCREST RD 60935 127050 BOULEY, GERARD A 57 HILCREST RD 6036 11929 BOULEY, GERARD A 57 HILCREST RD 5605 120360 BOULEY, GERARD A 50 CONTOCOCOK AVE 4879 12036 BOULEY, GERARD A 56057 123030						194818
BOSSE JR, GARY C BOSSE, AMY S 148 MAIN ST 37430 70548 BOSSE, NORMAN C BOSSE, DINIELLE U 19 LIBBY CT 42670 122361 BOSSE, NORMAN M TRACEY, JANE 77 SQUANTUM RD 46520 119877 BOUCHER REVOCABLE TRUSTS (R&E) 331 MOUNTAIN RD 59393 133906 BOUCHER, ROCGER R BOUCHER, LORRAINE 74124 210068 BOUDREAU, EDWARD J MILES, CAROL A 423 NUTTING RD 42126 210068 BOUDREAU, HEOYGR A BOUDREAU, JODI L 16 KEVIN LM 50648 127867 BOUDREAU, HEOYGR A 90-92 NUTTING RD 48579 75150 BOUDREAU, HEOTOR A 90-92 NUTTING RD 48579 123336 BOULEY, GERARD A 544 SQUANTUM RD 60935 127050 BOULEY, GERARD A 545 0 0 BOULEY, GERARD A 59 STRATTON RD 48701 15756 BOURGUE RUST, LEO J AND BERTHA B 59 STRATTON RD 48701 15756 BOURQUE RUST, LO J AND BERTHA B BOUTWELL, JEAN M SAWTELLE RD 150333		BOOKS, BRENDA				261167
BOSSE, NORMAN C BOSSE, DANIELLE U 19 LIBBY CT 49267 122361 BOSSE, NORMAN M TRACEY, JANE 331 MOUNTAIN RD 46520 119877 BOUCHER, REVOCABLE TRUSTS (R&E) 331 MOUNTAIN RD 59939 139906 BOULGHER, ROGER R BOUCHER, LORRAINE 574 FITZWILLIAM RD 62021 182412 BOUDREAU, MICHAEL J BOUDREAU, JODI L 16 KEVIN IN 50648 127867 BOUDREAU, HECTOR A 9022 NUTTING RD 48579 75150 BOUDREAU, TIMOTHY W BOUDREAU, CLAIRE M 344 SQUANTUM RD 60393 127050 BOULEY, GERARD A 57 HILCREST RD 500 BOULEY, GERARD A 54NDERS RD (REAR) 959 0 BOULEY, GERARD A 54NDERS RD (REAR) 959 0 0 BOURGEOIS, HEIDI 500 NOCCOOK AVE 48579 123036 75785 BOURVELL, JEAN ANDE 79 STRATON RD 48701 157050 0 BOURGEOIS, HEIDI 500 ANDERS RD (REAR) 50333 33169955 0 BOURVELL, GONALD J BOUTWELL, JEAN M SAMDERS RD (REAR)						152198
BOSSE, NORMAN M TRACEY, JANE 77 SQUANTUM RD 46520 119877 BOUCHER, ROGER R BOUCHER, LORRAINE 574 FITZWILLIAM RD 62021 182412 BOUDREAU, EDWARD J MLES, CAROL A 423 NUTTING RD 42126 210068 BOUDREAU, MICHAEL J BOUREAU, JODI L 166 KEVIN LN 566495 75150 BOUDREAU, HECTOR A 99.29 NUTTING RD 46579 75150 BOUDREAU, TIMOTHY W BOUDRIEAU, CLAIRE M 344 SQUANTUM RD 60935 127050 BOULEY, GERARD A SANDERS RD (REAR) 56995 119729 BOULEY, GERARD A SANDERS RD REAR 4545 0 BOURGEOIS, HEIDI SANDERS RD REAR 545 0 BOURQUE, OLIVE M 00TWELL, SO JAND BERTHA B 194 MAIN ST 33600 57585 BOURWEL, RONALD J BOUTWELL, JEAN M SAWTELLE RD 11932 0 BOUTWELL, RONALD J BOUTWELL, JEAN M SAWTELLE RD 11932 0 BOYCE (HARLES ANNE BOYCE, CHARLOTTE 9 SAWTELLE RD 11932 0 BOYTWELL, RO						107978
BOUCHER REVOCABLE TRUSTS (R&E) 31 MOUNTAIN RD 59939 139906 BOUCHER, ROGER R BOURER, LORRAINE 574 FITZWILLIAM RD 62021 182412 BOUDREAU, EDWARD J MILES, CAROL A 423 NUTTING RD 42126 210068 BOUDREAU, MICHAEL J BOUDREAU, JODI L 16 KEVIN LN 50648 127867 BOUDREAU, HECTOR A 9992 NUTTING RD 48579 75150 BOUDREAU, HECTOR A BOUDREAU, CLAIRE M 344 SQUANTUM RD 60935 127050 BOULEY, GERARD A SANDERS RD REAR 56096 119729 BOULEY, GERARD A SANDERS RD REAR 1545 0 BOURGEOIS, HEIDI 30 CONTOOCOCOK AVE 48701 157050 BOURQUE, OLIVE M 79 STRATTON RD 48701 157055 BOUTWELL, RANRE 194 MAIN ST 70033 169955 BOUTWELL, RONALD J BOUTWELL, JEAN M SAWTELE RD 15333 BOUTWELL, RONALD J BOUTWELL, JEAN M SAWTELLE RD 15935 BOYCE II, WALLEY COUNCIL DUBLIN RD 246985 0 BO						171628
BOUCHER, ROGER R BOUCHER, LORRAINE 574 FTZWILLIAM RD 62021 182412 BOUDREAU, EDWARD J MILES, CAROL A 423 NUTTING RD 4216 21008 BOUDREAU, HECTOR A 90-92 NUTTING RD 46579 75150 BOUDREAU, HECTOR A 90-92 NUTTING RD 46579 75150 BOUDREAU, TIMOTHY W BOUDREAU, CLAIRE M 344 SQUANTUM RD 60535 127050 BOULEY, GERARD A SANDERS RD (REAR) 56096 119729 BOULEY, GERARD A SANDERS RD REAR 1545 0 BOURGEOIS, HEIDI SANDERS RD REAR 1545 0 BOURQUE, OLIVE M 30 CONTOOCOOK AVE 48579 123036 BOURQUE, OLIVE M 109 MAIN ST 33600 57585 BOURWELL, RONALD J BOUTWELL, JEAN M SAWTELLE RD 16333 BOUTWELL, RONALD J BOUTWELL, JEAN M SAWTELLE RD 16323 BOYCE, CHARLES BOUTWELL, JEAN M SAWTELE RD 16333 BOUTWELL, RONALD J BOUTWELL, JEAN M SAWTELE RD 1632 BOYCE, CHARLES BOYCE,		TRACEY, JANE				166397
BOUDREAU, EDWARD J MILES, CAROL A 423 NUTTING RD 42126 210068 BOUDREAU, MICHAEL J BOUDREAU, JODI L 16 KEVIN LN 5048 127867 BOUDRIEAU, HECTOR A 99.92 NUTTING RD 48579 75150 BOUDRIEAU, TIMOTHY W BOUDRIEAU, CLAIRE M 344 SQUANTUM RD 60395 127050 BOULEY, GERARD A 57 HILLCREST RD 56096 11729 BOULEY, GERARD A SANDERS RD (REAR) 59 0 BOURGEOLS, HEIDI SANDERS RD REAR 1545 0 BOURQUE RUST, LEO J AND BERTHA B 30 CONTOOCCOK AVE 48579 123036 BOURQUE, OLIVE M 109 MAIN ST 30030 169955 BOUTWELL, RONALD J BOUTWELL, JEAN M SAWTELLE RD 169934 169955 BOUTWELL, RONALD J BOUTWELL, JEAN M SAWTELLE RD 1132 0 BOYO F, MARRICA NSHUA VALLEY COUNCIL TWHE RD 40139 56697 BOYTWELL, RONALD J BOUTWELL, JEAN M SAWTELLE RD 1639 56637 173421 BOYO F, GNARERICA NSHUA VA						199845
BOUDREAU, MICHAEL J BOUDREAU, JODI L 16 KEVIN LN 50648 127867 BOUDRIEAU, TIMOTHY W BOUDRIEAU, CLAIRE M 344 SQUANTUM RD 60935 127050 BOULEY, GERARD A 57 HILLCREST RD 6093 119729 BOULEY, GERARD A SANDERS RD (REAR) 959 0 BOURGEOIS, HEIDI SANDERS RD REAR 1545 0 BOURQUE, OLIVE M 30 CONTOOCOCK AVE 48579 123036 BOURQUE, OLIVE M 199 MAIN ST 33600 57585 BOUTWELL, RONALD J BOUTWELL, JEAN M SAWTELLE RD 132 0 BOUTWELL, RONALD J BOUTWELL, JEAN M S4WTELLE RD 1132 0 BOUTWELL, RONALD J BOUTWELL, JEAN M S4WTELLE RD 1132 0 BOYCE, CHARLOS ABUTWELL, VOLNCIL DUBLIN RD 246985 0 BOYCE, CHARLOS BOYCE, CHARLOTTE 18 MOWARD HILL RDN 0 117094 BOYCE, CHARLES BOYCE, CHARLOTTE 18 ULARD RD 0 117094 BOYO, ROBIN SOYO, ROBIN 740170 <t< td=""><td></td><td></td><td></td><td></td><td></td><td>244433</td></t<>						244433
BOUDRIEAU, HECTOR A 90-92 NUTTING RD 48579 7510 BOUDRIEAU, TIMOTHY W BOUDRIEAU, CLAIRE M 344 SQUANTUM RD 60935 127050 BOULEY, GERARD A 57 HILLCREST RD 56096 119729 BOULEY, GERARD A 57 NHLCREST RD 959 0 BOULEY, GERARD A 58 NDERS RD (REAR) 959 0 BOURGEOIS, HEIDI SANDERS RD REAR 48579 123036 BOURQUE TRUST, LEO J AND BERTHA B 79 STRATTON RD 48701 15705 BOURQUE, CLIVE M 199 MAIN ST 30600 57585 BOUTWELL, RONALD J BOUTWELL, JEAN M 59 SAWTELLE RD 169353 BOUTWELL, RONALD J BOUTWELL, JEAN M 59 SAWTELLE RD 160334 BOYCE (H, RONALD J BOUTWELL, JEAN M 59 SAWTELLE RD 160334 BOYCE (H, RONALD J BOUTWELL, JEAN M 59 SAWTELLE RD 160334 BOYCE (H, RONALD J BOUTWELL, JEAN M 59 SAWTELLE RD 160334 BOYCE (H, RONALD J BOUTWELL Y COUNCIL 104 MAIN ST 106 MIN ST BOYCE (H, RONALD J BOUTWELL						252194
BOUDRIEAU, TIMOTHY W BOUDRIEAU, CLAIRE M 344 SOUANTUM RD 60935 127050 BOULEY, GERARD A 57 HILLCREST RD 56096 117729 BOULEY, GERARD A SANDERS RD (REAR) 959 0 BOULEY, GERARD A SANDERS RD (REAR) 959 0 BOULEY, GERARD A SANDERS RD (REAR) 1545 0 BOURGEOIS, HEIDI 30 CONTOOCOOK AVE 48579 123036 BOURQUE TRUST, LEO J AND BERTHA B 70033 169955 BOURQUE, OLIVE M 194 MAIN ST 30600 57585 BOUTWELL, RONALD J BOUTWELL, JEAN M SAWTELLE RD 1132 0 BOUTWELL, RONALD J BOUTWELL, JEAN M SAWTELLE RD 1132 0 BOY SCOUTS OF AMERICA NASHUA VALLEY COUNCIL DUBLIN RD 246995 0 BOYCE III, WILLIAM J BOYCE, CHARLOTTE 9 COLTON DR 0 159176 BOYOD, COLINO NASHUA VALLEY COUNCIL DUBLIN RD 446995 0 BOYCE, CHARLOS BOYCE, CHARLOTTE 9 COLTON DR 0 159176		BOUDREAU, JODI L				178515
BOULEY, GERARD A 57 HILLCREST RD 56096 119729 BOULEY, GERARD A SANDERS RD (REAR) 959 0 BOULEY, GERARD A SANDERS RD REAR 1545 0 BOURGEOIS, HEIDI SANDERS RD REAR 1545 0 BOURQUE TRUST, LEO J AND BERTHA B 79 STRATTON RD 48701 15705 BOURQUE, OLIVE M 109 MAIN ST 33600 57585 BOUTWELL, MAUREEN ANNE 194 MAIN ST 70033 169955 BOUTWELL, RONALD J BOUTWELL, JEAN M SAWTELLE RD 63394 150333 BOUTWELL, RONALD J BOUTWELL, JEAN M SAWTELLE RD 1132 0 BOYS COUTS OF AMERICA NASHUA VALLEY COUNCIL DUBLIN RD 246985 0 BOYC CHIL, ISAN SOYCE, CHARLES BOYCE, CHARLOTTE 18 BULLARD RD 0 117094 BOYC CHIL, NULLIAN J BOYC CHARLES BOYCE, CHARLES F 38 HOWARD HILL RD 13630 240850 BOYD, ROBIN T 18 BULLARD RD 0 117094 BOYD, SHAWN W BOYD, HEATHER E 38 HOW						123729
BOULEY, GERARD A SANDERS RD (REAR) 959 0 BOULEY, GERARD A SANDERS RD REAR 1545 0 BOURGEOIS, HEIDI 30 CONTOOCOOK AVE 48579 123036 BOURQUE TRUST, LEO J AND BERTHA B 79 STRATTON RD 48701 157505 BOURQUE, OLIVE M 199 MAIN ST 33600 57585 BOUTWELL, RONALD J BOUTWELL, LONALD J 194 MAIN ST 60394 150333 BOUTWELL, RONALD J BOUTWELL, JEAN M SAWTELLE RD 1132 0 BOYCE, CHARLOS J BOUTWELL, JEAN M S9 SAWTELLE RD 173421 BOY SCOUTS OF AMERICA NASHUA VALLEY COUNCIL DUBLIN RD 246985 0 BOYCE, CHARLES BOYCE, CHARLOTTE 9 COLTON DR 0 159176 BOYD, ROBIN T 18 BULLARD RD 0 117094 BOYD, SHAWN W BOYD, HEATHER E 38 HOWARD HILL RD 49490 213535 BOHL C 4 STRATTON RD 68109 280850 BH LLC 4 STRATTON RD 69345 33790 BAADCO NINE LLC 4 STRATTON RD 88109 280850 BRADLEY 20		BOUDRIEAU, CLAIRE M				187985
BOULEY, GERARD A SANDERS RD REAR 1545 0 BOURGEOIS, HEIDI 30 CONTOOCOOK AVE 48579 123036 BOURQUE RUST, LEO J AND BERTHA B 79 STRATTON RD 48701 157505 BOURQUE, OLIVE M 199 MAIN ST 33600 57585 BOUTWELL, MAUREEN ANNE 194 MAIN ST 70033 169955 BOUTWELL, RONALD J BOUTWELL, JEAN M SAWTELLE RD 1132 0 BOUTWELL, RONALD J BOUTWELL, JEAN M S9 SAWTELLE RD 56637 173421 BOY SCOUTS OF AMERICA NASHUA VALLEY COUNCIL DUBLIN RD 246985 0 BOYCE, CHARLES BOYCE, CHARLOTTE 9 COLTON DR 0 159176 BOYD, ROBIN 7 WHITE RD 0 159176 18 BULLARD RD 0 117094 BOYD, SHAWN W BOYD, HEATHER E 38 HOWARD HILL RD 949490 21353 5 BH LLC 4 STRATTON RD 149170 125316 37390 37390 37390 BRADLEY 2005 QPR TRUST % TIMOTHY N DUYS TRUSTEE 239 GILMORE POND RD 86249						175825
BOURGEOIS, HEIDI 30 CONTOOCOOK AVE 48579 123036 BOURQUE TRUST, LEO J AND BERTHA B 79 STRATTON RD 48701 157505 BOURQUE, OLIVE M 109 MAIN ST 33600 57585 BOUTWELL, MAUREEN ANNE 194 MAIN ST 70033 169955 BOUTWELL, RONALD J BOUTWELL, JEAN M SAWTELLE RD 1132 0 BOUTWELL, RONALD J BOUTWELL, JEAN M S9 SAWTELLE RD 137421 BOY SCOUTS OF AMERICA NASHUA VALLEY COUNCIL DUBLIN RD 246985 0 BOYCE, CHARLES BOYCE, CHARLOTTE 9 COLTON DR 0 159176 BOYD, ROBIN 18 BULLARD RD 0 159176 BOYD, SHAWN W BOYD, HEATHER E 38 HOWARD HILL RD 49490 213535 BPH LLC 4 STRATTON RD 70037 74170 BRACKETT, CHARLES F 54 THORNDIRD RD 88109 280850 BRADLEY 2005 QPR TRUST, STEPHEN P % TIMOTHY N DUYS TRUSTEE 239 GILMORE POND RD 88649 33790 BRADLEY 2005 QPR TRUST, STEPHEN P % TIMOTHY N DUYS TRUSTEE 240 GILMORE POND						959
BOURQUE TRUST, LEO J AND BERTHA B 79 STRATTON RD 48701 157505 BOURQUE, OLIVE M 109 MAIN ST 33600 57585 BOUTWELL, MAUREEN ANNE 194 MAIN ST 30800 57585 BOUTWELL, RONALD J 60394 150333 BOUTWELL, RONALD J BOUTWELL, JEAN M SAWTELLE RD 1132 0 BOY SCOUTS OF AMERICA NASHUA VALLEY COUNCIL DUBLIN RD 246985 0 BOYCE, CHARLES BOYCE, CHARLOTTE 9 COLTON DR 0 159176 BOYD, ROBIN TWHITE RD 0 159176 0 BOYD, SHAWN W BOYD, HEATHER E 9 COLTON DR 0 159176 BOYD, ROBIN 80YD, HEATHER E 38 HOWARD HILL RD 0 117094 BOYD, SHAWN W BOYD, HEATHER E 38 HOWARD HILL RD 0 15935 BH LLC 4STRATTON RD 70037 74170 BRADCO NINE LLC 54 THORNDIKE POND RD 88109 280850 BRADLEY 2005 QPR TRUST, STEPHEN P % TIMOTHY N DUYS TRUSTEE 239 GILMORE POND RD 86249 33790 </td <td></td> <td></td> <td></td> <td></td> <td></td> <td>1545</td>						1545
BOURQUE, OLIVE M 109 MAIN ST 33600 57585 BOUTWELL, MAUREEN ANNE 194 MAIN ST 70033 169955 BOUTWELL, RONALD J BOUTWELL, JEAN M SAWTELLE RD 1132 0 BOUTWELL, RONALD J BOUTWELL, JEAN M SAWTELLE RD 169657 173421 BOY SCOUTS OF AMERICA NASHUA VALLEY COUNCIL DUBLIN RD 246985 0 BOYCE III, WILLIAM J 50YCE, CHARLOST 9 COLTON DR 0 117044 BOYD, SCAURE S BOYD, HEATHER E 38 HOWARD HILL RD 0 117044 BOYD, SCAURE S BOYD, HEATHER E 38 HOWARD HILL RD 0 117044 BOYD, SHAWN W BOYD, HEATHER E 38 HOWARD HILL RD 0 117044 BOYD, SHAWN W BOYD, HEATHER E 38 HOWARD HILL RD 2406850 2406850 BRADCO NINE LLC 4 STRATTON RD 70037 74170 BRADCO NINE LLC 54 THORNIKE POND RD 88019 280860 BRADLEY 2005 QPR TRUST % TIMOTHY N DUYS TRUSTEE 239 GILMORE POND RD 86249 33790 BRAD						171615
BOUTWELL, MAUREEN ANNE 194 MAIN ST 70033 169955 BOUTWELL, RONALD J 196 MAIN ST 60394 150333 BOUTWELL, RONALD J BOUTWELL, JEAN M SAWTELLE RD 1132 0 BOUTWELL, RONALD J BOUTWELL, JEAN M S9 SAWTELLE RD 16934 173421 BOY SCOUTS OF AMERICA NASHUA VALLEY COUNCIL DUBLIN RD 26637 173421 BOY SCOUTS OF AMERICA NASHUA VALLEY COUNCIL DUBLIN RD 246985 0 BOYCE, CHARLES BOYCE, CHARLOTTE 9 COLTON DR 0 159176 BOYD, ROBIN T0037 74170 17094 17094 BOYD, SHAWN W BOYD, HEATHER E 38 HOWARD HILL RD 49490 213535 BPH LLC 4 STRATTON RD 70037 74170 BRACKETT, CHARLES F 54 THORNDIKE POND RD 88109 280850 BRADLEY 2005 QPR TRUST % TIMOTHY N DUYS TRUSTEE 239 GILMORE POND RD 86249 379355 BRADLEY 2005 QPR TRUST, STEPHEN P % TIMOTHY N DUYS TRUSTEE 240 GILMORE POND RD 280609 361180 <td></td> <td></td> <td></td> <td></td> <td></td> <td>206206</td>						206206
BOUTWELL, RONALD J 196 MAIN ST 60394 150333 BOUTWELL, RONALD J BOUTWELL, JEAN M SAWTELLE RD 1132 0 BOUTWELL, RONALD J BOUTWELL, JEAN M 59 SAWTELLE RD 56637 173421 BOY SCOUTS OF AMERICA NASHUA VALLEY COUNCIL DUBLIN RD 246985 0 BOY CE, III, WILLIAM J TWD 9 COLTON DR 0 159176 BOYD, ROBIN BOYD, HEATHER E 9 COLTON DR 0 117094 BOYD, SHAWN W BOYD, HEATHER E 38 HOWARD HILL RD 49490 213535 BPH LLC 4 STRATTON RD 70037 74170 BRACKETT, CHARLES F S4 THORNDIKE POND RD 88109 280850 BRADCO NINE LLC 82 FITZGERALD DR 125916 379355 BRADLEY 2005 QPR TRUST, STEPHEN P % TIMOTHY N DUYS TRUSTEE 239 GILMORE POND RD 882409 33790 BRADLEY 2005 QPR TRUST, STEPHEN P % TIMOTHY N DUYS TRUSTEE 240 GILMORE POND RD 280609 361180						91185
BOUTWELL, RONALD JBOUTWELL, JEAN MSAWTELLE RD11320BOUTWELL, RONALD JBOUTWELL, JEAN M59 SAWTELLE RD56637173421BOY SCOUTS OF AMERICANASHUA VALLEY COUNCILDUBLIN RD2469850BOYCE III, WILLIAM JTWHITE RD4013950690BOYCE, CHARLESBOYCE, CHARLOTTE9 COLTON DR0159176BOYD, ROBIN18 BULLARD RD0117094BOYD, SHAWN WBOYD, HEATHER E38 HOWARD HILL RD49490213535BPH LLC4 STRATTON RD7003774170BRACKETT, CHARLES F54 THORNDIKE POND RD88109280850BRADCO NINE LLC82 FITZGERALD DR125916379355BRADLEY 2005 QPR TRUST% TIMOTHY N DUYS TRUSTEE240 GILMORE POND RD8624933790BRADLEY 2005 QPR TRUST, STEPHEN P% TIMOTHY N DUYS TRUSTEE240 GILMORE POND RD280609361180						239988
BOUTWELL, RONALD JBOUTWELL, JEAN M59 SAWTELLE RD56637173421BOY SCOUTS OF AMERICANASHUA VALLEY COUNCILDUBLIN RD2469850BOYCE III, WILLIAM J7 WHITE RD4013950690BOYCE, CHARLESBOYCE, CHARLOTTE9 COLTON DR0159176BOYD, ROBIN18 BULLARD RD0117094BOYD, SHAWN WBOYD, HEATHER E38 HOWARD HILL RD49490213535BPH LLC4 STRATTON RD7003774170BRADCO NINE LLC54 THORNDIKE POND RD88109280850BRADLEY 2005 QPR TRUST, STEPHEN P% TIMOTHY N DUYS TRUSTEE239 GILMORE POND RD8624933790BRADLEY 2005 QPR TRUST, STEPHEN P% TIMOTHY N DUYS TRUSTEE240 GILMORE POND RD280609361180						210727
BOY SCOUTS OF AMERICANASHUA VALLEY COUNCILDUBLIN RD2469850BOYCE III, WILLIAM J7 WHITE RD4013950690BOYCE, CHARLESBOYCE, CHARLOTTE9 COLTON DR0159176BOYD, ROBIN18 BULLARD RD0117094BOYD, SHAWN WBOYD, HEATHER E38 HOWARD HILL RD49490213535BPH LLC4 STRATTON RD7003774170BRACKETT, CHARLES F54 THORNDIKE POND RD88109280850BRADLEY 2005 QPR TRUST% TIMOTHY N DUYS TRUSTEE239 GILMORE POND RD8624933790BRADLEY 2005 QPR TRUST, STEPHEN P% TIMOTHY N DUYS TRUSTEE240 GILMORE POND RD280609361180	BOUTWELL, RONALD J	BOUTWELL, JEAN M	SAWTELLE RD	1132	0	1132
BOYCE III, WILLIAM J 7 WHITE RD 40139 50690 BOYCE, CHARLES BOYCE, CHARLOTTE 9 COLTON DR 0 159176 BOYD, ROBIN 18 BULLARD RD 0 117094 BOYD, SHAWN W BOYD, HEATHER E 38 HOWARD HILL RD 49490 213535 BPH LLC 4 STRATTON RD 70037 74170 BRACKETT, CHARLES F 54 THORNDIKE POND RD 88109 280850 BRADLEY 2005 QPR TRUST % TIMOTHY N DUYS TRUSTEE 239 GILMORE POND RD 86249 33790 BRADLEY 2005 QPR TRUST, STEPHEN P % TIMOTHY N DUYS TRUSTEE 240 GILMORE POND RD 280609 361180	BOUTWELL, RONALD J				173421	230058
BOYCE, CHARLES BOYCE, CHARLOTTE 9 COLTON DR 0 159176 BOYD, ROBIN 18 BULLARD RD 0 117094 BOYD, SHAWN W BOYD, HEATHER E 38 HOWARD HILL RD 49490 213535 BPH LLC 4 STRATTON RD 70037 74170 BRACKETT, CHARLES F 54 THORNDIKE POND RD 88109 280850 BRADLEY 2005 QPR TRUST % TIMOTHY N DUYS TRUSTEE 239 GILMORE POND RD 86249 33790 BRADLEY 2005 QPR TRUST, STEPHEN P % TIMOTHY N DUYS TRUSTEE 240 GILMORE POND RD 280609 361180	BOY SCOUTS OF AMERICA	NASHUA VALLEY COUNCIL	DUBLIN RD	246985	0	246985
BOYD, ROBIN 18 BULLARD RD 0 117094 BOYD, SHAWN W BOYD, HEATHER E 38 HOWARD HILL RD 49490 213535 BPH LLC 4 STRATTON RD 70037 74170 BRACKETT, CHARLES F 54 THORNDIKE POND RD 88109 280850 BRADCO NINE LLC 82 FITZGERALD DR 125916 379355 BRADLEY 2005 QPR TRUST % TIMOTHY N DUYS TRUSTEE 239 GILMORE POND RD 86249 33790 BRADLEY 2005 QPR TRUST, STEPHEN P % TIMOTHY N DUYS TRUSTEE 240 GILMORE POND RD 280609 361180	BOYCE III, WILLIAM J		7 WHITE RD	40139	50690	90829
BOYD, SHAWN W BOYD, HEATHER E 38 HOWARD HILL RD 49490 213535 BPH LLC 4 STRATTON RD 70037 74170 BRACKETT, CHARLES F 54 THORNDIKE POND RD 88109 280850 BRADCO NINE LLC 82 FITZGERALD DR 125916 379355 BRADLEY 2005 QPR TRUST % TIMOTHY N DUYS TRUSTEE 239 GILMORE POND RD 86249 33790 BRADLEY 2005 QPR TRUST, STEPHEN P % TIMOTHY N DUYS TRUSTEE 240 GILMORE POND RD 280609 361180		BOYCE, CHARLOTTE		0		159176
BPH LLC 4 STRATTON RD 70037 74170 BRACKETT, CHARLES F 54 THORNDIKE POND RD 88109 280850 BRADCO NINE LLC 82 FITZGERALD DR 125916 379355 BRADLEY 2005 QPR TRUST % TIMOTHY N DUYS TRUSTEE 239 GILMORE POND RD 86249 33790 BRADLEY 2005 QPR TRUST, STEPHEN P % TIMOTHY N DUYS TRUSTEE 240 GILMORE POND RD 280609 361180	BOYD, ROBIN		18 BULLARD RD	0	117094	117094
BRACKETT, CHARLES F 54 THORNDIKE POND RD 88109 280850 BRADCO NINE LLC 82 FITZGERALD DR 125916 379355 BRADLEY 2005 QPR TRUST % TIMOTHY N DUYS TRUSTEE 239 GILMORE POND RD 86249 33790 BRADLEY 2005 QPR TRUST, STEPHEN P % TIMOTHY N DUYS TRUSTEE 240 GILMORE POND RD 280609 361180	BOYD, SHAWN W	BOYD, HEATHER E	38 HOWARD HILL RD	49490	213535	263025
BRADCO NINE LLC 82 FITZGERALD DR 125916 379355 BRADLEY 2005 QPR TRUST % TIMOTHY N DUYS TRUSTEE 239 GILMORE POND RD 86249 33790 BRADLEY 2005 QPR TRUST, STEPHEN P % TIMOTHY N DUYS TRUSTEE 240 GILMORE POND RD 280609 361180	BPH LLC		4 STRATTON RD	70037	74170	144207
BRADLEY 2005 QPR TRUST % TIMOTHY N DUYS TRUSTEE 239 GILMORE POND RD 86249 33790 BRADLEY 2005 QPR TRUST, STEPHEN P % TIMOTHY N DUYS TRUSTEE 240 GILMORE POND RD 280609 361180	BRACKETT, CHARLES F		54 THORNDIKE POND RD	88109	280850	368959
BRADLEY 2005 QPR TRUST % TIMOTHY N DUYS TRUSTEE 239 GILMORE POND RD 86249 33790 BRADLEY 2005 QPR TRUST, STEPHEN P % TIMOTHY N DUYS TRUSTEE 240 GILMORE POND RD 280609 361180	BRADCO NINE LLC		82 FITZGERALD DR	125916	379355	505271
	BRADLEY 2005 QPR TRUST	% TIMOTHY N DUYS TRUSTEE	239 GILMORE POND RD	86249	33790	120039
	BRADLEY 2005 QPR TRUST, STEPHEN P	% TIMOTHY N DUYS TRUSTEE	240 GILMORE POND RD	280609	361180	641789
	BRADLEY ET AL, STEPHEN P		SANDY LN	4202	0	4202
BRADLEY ET AL, STEPHEN P % GERRIT G BRADLEY 27 SANDY LN 209157 222707		% GERRIT G BRADLEY				431864
BRADLEY ET AL, STEPHEN PAYNE PRESSER, SARAH BRADLEY GILMORE POND RD 6344 0		PRESSER, SARAH BRADLEY				6344

	Property Inve	ntory - Year 2008			
Owner's Name	Co_grantee's Name	Location		Total Assessed Improvements	Total Assessed Parcel Value
BRADLEY, PAUL H	BRADLEY, KARLA MARIE	12 SANDY LN	68113	450521	518634
BRADLEY, STEPHEN P	BRADLEY, EDELTRAUD D	SANDY LN	207035	0	207035
BRATCHER, CHARLES S	210.0221,2222110.0022	73 HOWARD HILL RD	49820	157902	207722
BRAUNWARTH, ROBERT E	BRAUNWARTH, KIMBERLY DP	97 STRATTON RD	47393	135723	183116
BREAU JR, WARREN	BREAU, MELISSA	126 SQUANTUM RD	49280	108869	158149
			43200	34849	34849
BREDA, JUSTIN D	BREDA, MELISSA ANN	87 FOREST PARK	59194	127559	
BREEN, MICHAEL	NAGLIE, MELINDA	61 PROCTOR RD			186753
BREEN, RAYMOND	BREEN, BRENDA J	32 POOLE RD	103686	131229	234915
BREMNER, JOSEPH P	BREMNER, LINDA C	GILMORE POND RD	119440	0	119440
BREMNER, JOSEPH P	BREMNER, LINDA C	471 GILMORE POND RD	129984	234908	364892
BREMS, PATRICK		71 RIVER ST	39375	62467	101842
BREWER, JESSE R	BREWER, BARBARA L	398 DUBLIN RD	74541	39331	113872
BROCHU, JOSEPH	BROCHU, BETSY J	16 PINECREST RD	47090	83863	130953
BRODERICK, ANDREW		50 FOREST PARK	0	17880	17880
BRODMERKLE, EARL E	% CAROLYN HOWARD	120 PROCTOR RD	88541	166484	255025
BROOKS, WAINO		26 PINE ST	40290	64122	104412
BROSS, PETER		HADLEY RD	14865	0	14865
BROSS, PETER F		OLD SHARON RD (REAR)	9611	0	9611
BROWN, CRAIG L	BROWN, JANET M	49 AMOS FORTUNE RD	56192	154828	211020
BROWN, JONATHAN F	BROWN, ALYSSA MCCABE	70 DEAN FARM RD	64333	251622	315955
BROWN, SONATHAN T	BROWN, ALTSSA MOCABL	244 INGALLS RD	65923	135676	201599
			40577		
BROWN, NANCY L		10 BOURGEOIS ST		51429	92006
BROWN, RUTH			13810	1424	15234
BROWN, RUTH T		354 FITZWILLIAM RD	69263	167756	237019
BRUCE, CHARLES L	BRUCE, KATHLEEN L	97 CRESTVIEW DR	66375	258380	324755
BRUDER, CHARLES F	LYNCH, RITA	31 POINT RD	386285	237865	624150
BRUM, JOHN	BRUM, MARIANNE	159 INGALLS RD	64033	137273	201306
BRUNEAU, WENDY L	BRUNEAU, JONATHAN P	BRYANT RD	78859	0	78859
BRUNEAU, WENDY L	BRUNEAU, JONATHAN P	BRYANT RD	6243	0	6243
BRUNEAU, WENDY L	BRUNEAU, JONATHAN P	BRYANT RD	2419	0	2419
BRUSH TRUST, JOAN		721 NORTH ST	69253	194791	264044
BRYAND, DESTINY A	ARSENAULT, DENISE M	28 GILMORE POND RD	42341	88204	130545
BRYANT, JASON M	BRYANT, TINA M	14 CONTOOCOOK AVE	49005	105252	154257
BRYANT, NORA B	2	58 PROCTOR RD	67359	227370	294729
BUCK TRUST, BRUCE C & JOANNE A		122 PROCTOR RD	91661	282486	374147
BULLOCK, PATRICIA M		48 PRESCOTT RD	70273	116558	186831
BULMER, DAVID			59405	148065	207470
		26 SOUTH SHORE DR			
BUNCH, LESLIE B		36 KNIGHT ST	90759	349809	440568
BURBEE, FORREST	BURBEE, MARCELLE C	14 FOREST PARK	0	21209	21209
BUREAU OF COURT FACILITIES		84 PETERBOROUGH ST	92790	1706746	1799536
BURGESS, DONALD W	BURGESS, CYNTHIA P	GILSON RD	12455	0	12455
BURGESS, DONALD W	BURGESS, CYNTHIA P	GILSON RD	14910	0	14910
BURGESS, DONALD W	BURGESS, CYNTHIA P	76 GILSON RD	82764	141770	224534
BURGESS, DONALD W	BURGESS, CYNTHIA P	35 OAK ST	59510	85677	145187
BURGOYNE SR, RAYMOND F	BURGOYNE, ELIZABETH	251 FITZWILLIAM RD	73420	138370	211790
BURGOYNE, RAYMOND R	BURGOYNE, ELIZABETH A	FITZWILLIAM RD	10062	0	10062
BURK, HERBERT W	BURK, PATRICIA	47 LAKEWOOD DR	98600	123488	222088
BURNHAM, DOROTHY		67 NUTTING RD	77074	125917	202991
BURNHAM, FRANKLIN L	BURNHAM, DEBORAH D	PROCTOR RD	69094	0	69094
BURNS, KIMBERLY	CLOUTIER, HERBERT T	25 SOUTH SHORE DR	58235	122334	180569
BURPEE BLOCK TRUST	% BIRGIT JOHANSON	3 SCHOOL ST	59368	128744	188112
BURROWS, DAVID C	BURROWS, JACQUELINE	33 NUTTING RD	48809	97440	146249
	BURROWS, JACQUELINE BURROWS, NANCY M	57 NORTH ST			
BURROWS, JAMES L	,		48684	113620	162304
BURROWS, THOMAS E	BURROWS, RACHEL E	75 MICHIGAN RD	58205	105010	163215
BURT ET AL TRUSTEE, PATRICK J		9 TAFT RD	110331	68027	178358
				20075	20675
BURT, MICHAEL W	BURT, HEATHER K	3 DUVAL COOP MH PARK	0	30675	30675
BURT, MICHAEL W BURT, RANDOLPH P BURT, RANDOLPH P	BURT, HEATHER K	3 DUVAL COOP MH PARK PRESCOTT RD PRESCOTT RD	638 368	30675 0 0	638 368

Owner's NameCo_grantee's NameLocationBURT, RANDOLPH PPRESCOTT RDBURT, RANDOLPH PPRESCOTT RDBURT, RANDOLPH P103 PRESCOTT RDBURT, WILLIAMBURT, CARLABURWARD-HOY, KENNETHBURWARD-HOY, VIRGINIABUSHER III, OTTO A20 BRADLEY CTBUSSIERE, BETTY ABUSSIERE, STEVEN JBUSSIERE, KENNETH RRIVARD-BUSSIERE, ROBINBUSSIERE, KOBERT EBUSSIERE, STELLA MBUTLER REVOC TRUST, DONALD J AND PAULINE22 KEVIN LNBUTLER, RICHARD A13 WHEELER STBUTLER, RICHARD A13 WHEELER STBUTLER, RICHARD A9 EMERY RDBUTLER, VICTORIA LRIVZR JBUTLER, RICHARD ABUTZE, JULIE HBUTZE, JULIE H100 TOWN FARM RD	5317 80 73097 48025 953 60420 45769 56481 50180 48980 48300 0 47791 58640 1740	0 0 229020 97072 0 244994 77703 132678 122588 104851 164076 28606 22406	Parcel Value 5317 80 302117 145097 953 305414 123472 189159 172768 153831 212376 28606 72167
BURT, RANDOLPH PPRESCOTT RDBURT, RANDOLPH P103 PRESCOTT RDBURT, WILLIAMBURT, CARLABURWARD-HOY, KENNETHBURWARD-HOY, VIRGINIABUSWARD-HOY, KENNETHBURWARD-HOY, VIRGINIABUSSIERE, BETTY ABUSSIERE, STEVEN JBUSSIERE, KENNETH RRIVARD-BUSSIERE, ROBINBUSSIERE, ROBERT EBUSSIERE, STELLA MBUTLER REVOC TRUST, DONALD J AND PAULINE22 KEVIN LNBUTLER, RICHARD A32 WHEELER STBUTLER, RICHARDA13 WHEELER STBUTLER, RICHARDA9 EMERY RDBUTLER, RODA J9 EMERY RDBUTLER, VICTORIA L147 RIVER ST	80 73097 48025 953 60420 45769 56481 50180 48980 48300 0 47791 58640 1740	0 229020 97072 0 244994 77703 132678 122588 104851 104851 104851 28606 22606 22406	80 302117 145097 953 305414 123472 189159 172768 153831 212376 28606
BURT, RANDOLPH PPRESCOTT RDBURT, RANDOLPH P103 PRESCOTT RDBURT, WILLIAMBURT, CARLA23 WHEELER STBURT, WILLIAMBURT, CARLA23 WHEELER STBURT, WILLIAMBURT, CARLA20 BRADLEY CTBUSHER III, OTTO A20 BRADLEY CTBUSSIERE, BETTY ABUSSIERE, STEVEN J46 WEBSTER STBUSSIERE, KENNETH RRIVARD-BUSSIERE, ROBIN8 LIBBY CTBUSSIERE, ROBERT EBUSSIERE, STELLA M75 HIGHLAND AVEBUTLER REVOC TRUST, DONALD J AND PAULINE22 KEVIN LNBUTLER, CATHERINE52 CHARLONNE STBUTLER, RICHARD A13 WHEELER STBUTLER, RODA J9 EMERY RDBUTLER, VICTORIA LRIVER STBUTLER, VICTORIA L147 RIVER ST	80 73097 48025 953 60420 45769 56481 50180 48980 48300 0 47791 58640 1740	0 229020 97072 0 244994 77703 132678 122588 104851 104851 104851 28606 22606 22406	80 302117 145097 953 305414 123472 189159 172768 153831 212376 28606
BURT, RANDOLPH P103 PRESCOTT RDBURT, WILLIAMBURT, CARLA23 WHEELER STBURWARD-HOY, KENNETHBURWARD-HOY, VIRGINIAMOUNTAIN RD REARBUSHER III, OTTO A20 BRADLEY CTBUSSIERE, BETTY ABUSSIERE, STEVEN J46 WEBSTER STBUSSIERE, KENNETH RRIVARD-BUSSIERE, ROBIN8 LIBBY CTBUSSIERE, ROBERT EBUSSIERE, STELLA M75 HIGHLAND AVEBUTLER REVOC TRUST, DONALD J AND PAULINE22 KEVIN LNBUTLER, CATHERINE52 CHARLONNE STBUTLER, RICHARD A13 WHEELER STBUTLER, RICHARD A13 WHEELER STBUTLER, RODA J9 EMERY RDBUTLER, VICTORIA LRIVER STBUTLER, VICTORIA L147 RIVER ST	73097 48025 953 60420 45769 56481 50180 48980 48300 0 47791 58640 1740	229020 97072 0 244994 77703 132678 122588 104851 164076 28606 22406	302117 145097 953 305414 123472 189159 172768 153831 212376 28606
BURT, WILLIAMBURT, CARLA23 WHEELER STBURWARD-HOY, KENNETHBURWARD-HOY, VIRGINIAMOUNTAIN RD REARBUSHER III, OTTO A20 BRADLEY CTBUSSIERE, BETTY ABUSSIERE, STEVEN J46 WEBSTER STBUSSIERE, ROBERT EBUSSIERE, ROBIN8 LIBBY CTBUTLER REVOC TRUST, DONALD J AND PAULINE22 KEVIN LN22 KEVIN LNBUTLER, CATHERINE52 CHARLONNE ST84 FOREST PARKBUTLER, RICHARD A13 WHEELER ST84 FOREST PARKBUTLER, RICHARD A9 EMERY RD81 WHEELER STBUTLER, VICTORIA L17 WHER ST147 RIVER ST	48025 953 60420 45769 56481 50180 48980 48300 0 47791 58640 1740	97072 0 244994 77703 132678 122588 104851 164076 28606 22406	145097 953 305414 123472 189159 172768 153831 212376 28606
BURWARD-HOY, KENNETHBURWARD-HOY, VIRGINIAMOUNTAIN RD REARBUSHER III, OTTO A20 BRADLEY CTBUSSIERE, BETTY ABUSSIERE, STEVEN J46 WEBSTER STBUSSIERE, KENNETH RRIVARD-BUSSIERE, ROBIN8 LIBBY CTBUSSIERE, ROBERT EBUSSIERE, STELLA M75 HIGHLAND AVEBUTLER REVOC TRUST, DONALD J AND PAULINE22 KEVIN LNBUTLER, REVOC TRUST, MARY52 CHARLONNE STBUTLER, RICHARD A84 FOREST PARKBUTLER, RICHARD A13 WHEELER STBUTLER, RODA J9 EMERY RDBUTLER, VICTORIA LRIVER STBUTLER, VICTORIA L147 RIVER ST	953 60420 45769 56481 50180 48980 0 48300 0 47791 58640 1740	0 244994 77703 132678 122588 104851 164076 28606 22406	953 305414 123472 189159 172768 153831 212376 28606
BUSHER III, OTTO A20 BRADLEY CTBUSSIERE, BETTY ABUSSIERE, STEVEN J46 WEBSTER STBUSSIERE, KENNETH RRIVARD-BUSSIERE, ROBIN8 LIBBY CTBUSSIERE, ROBERT EBUSSIERE, STELLA M75 HIGHLAND AVEBUTLER REVOC TRUST, DONALD J AND PAULINE22 KEVIN LNBUTLER, REVOC TRUST, MARY52 CHARLONNE STBUTLER, RICHARD A84 FOREST PARKBUTLER, RICHARD A13 WHEELER STBUTLER, RODA J9 EMERY RDBUTLER, VICTORIA LRIVER STBUTLER, VICTORIA L147 RIVER ST	60420 45769 56481 50180 48980 0 47791 58640 1740	244994 77703 132678 122588 104851 164076 28606 22406	305414 123472 189159 172768 153831 212376 28606
BUSSIERE, BETTY A BUSSIERE, STEVEN J 46 WEBSTER ST BUSSIERE, KENNETH R RIVARD-BUSSIERE, ROBIN 8 LIBBY CT BUSSIERE, ROBERT E BUSSIERE, STELLA M 75 HIGHLAND AVE BUTLER REVOC TRUST, DONALD J AND PAULINE 22 KEVIN LN BUTLER, REVOC TRUST, MARY 52 CHARLONNE ST BUTLER, RICHARD A 84 FOREST PARK BUTLER, RICHARD A 13 WHEELER ST BUTLER, RODA J 9 EMERY RD BUTLER, VICTORIA L RIVER ST BUTLER, VICTORIA L 147 RIVER ST	45769 56481 50180 48980 48300 0 47791 58640 1740	77703 132678 122588 104851 164076 28606 22406	123472 189159 172768 153831 212376 28606
BUSSIERE, KENNETH R RIVARD-BUSSIERE, ROBIN 8 LIBBY CT BUSSIERE, ROBERT E BUSSIERE, STELLA M 75 HIGHLAND AVE BUTLER REVOC TRUST, DONALD J AND PAULINE 22 KEVIN LN BUTLER REVOC TRUST, MARY 52 CHARLONNE ST BUTLER, RCATHERINE 84 FOREST PARK BUTLER, RICHARD A 13 WHEELER ST BUTLER, RODA J 9 EMERY RD BUTLER, VICTORIA L RIVER ST BUTLER, VICTORIA L 147 RIVER ST	56481 50180 48980 48300 0 47791 58640 1740	132678 122588 104851 164076 28606 22406	189159 172768 153831 212376 28606
BUSSIERE, ROBERT E BUSSIERE, STELLA M 75 HIGHLAND AVE BUTLER REVOC TRUST, DONALD J AND PAULINE 22 KEVIN LN BUTLER REVOC TRUST, MARY 52 CHARLONNE ST BUTLER, CATHERINE 84 FOREST PARK BUTLER, RICHARD A 13 WHEELER ST BUTLER, RODA J 9 EMERY RD BUTLER, VICTORIA L RIVER ST BUTLER, VICTORIA L 147 RIVER ST	50180 48980 48300 0 47791 58640 1740	122588 104851 164076 28606 22406	172768 153831 212376 28606
BUTLER REVOC TRUST, DONALD J AND PAULINE22 KEVIN LNBUTLER REVOC TRUST, MARY52 CHARLONNE STBUTLER, CATHERINE84 FOREST PARKBUTLER, RICHARD A13 WHEELER STBUTLER, RODA J9 EMERY RDBUTLER, VICTORIA LRIVER STBUTLER, VICTORIA L147 RIVER ST	48980 48300 0 47791 58640 1740	104851 164076 28606 22406	153831 212376 28606
BUTLER REVOC TRUST, MARY52 CHARLONNE STBUTLER, CATHERINE84 FOREST PARKBUTLER, RICHARD A13 WHEELER STBUTLER, RODA J9 EMERY RDBUTLER, VICTORIA LRIVER STBUTLER, VICTORIA L147 RIVER ST	48300 0 47791 58640 1740	164076 28606 22406	212376 28606
BUTLER, CATHERINE84 FOREST PARKBUTLER, RICHARD A13 WHEELER STBUTLER, RODA J9 EMERY RDBUTLER, VICTORIA LRIVER STBUTLER, VICTORIA L147 RIVER ST	0 47791 58640 1740	28606 22406	28606
BUTLER, RICHARD A13 WHEELER STBUTLER, RODA J9 EMERY RDBUTLER, VICTORIA LRIVER STBUTLER, VICTORIA L147 RIVER ST	47791 58640 1740	22406	
BUTLER, RODA J9 EMERY RDBUTLER, VICTORIA LRIVER STBUTLER, VICTORIA L147 RIVER ST	58640 1740		/0107
BUTLER, VICTORIA LRIVER STBUTLER, VICTORIA L147 RIVER ST	1740		70197 151219
BUTLER, VICTORIA L 147 RIVER ST		92579	
	44000	0	1740
	41396	22003	63399
	60984	152238	213222
CABANA, ERIC P MCINTYRE, JANICE M 225 CRESTVIEW DR	82545	150820	233365
CAISSIE, ANNE MARIE B VAN CAMPEN III, JAMES K 5 ELLISON ST	48613	187927	236540
CALDWELL, DOROTHY JUNE CALDWELL, HAZEL ANNE MOUNTAIN RD	20370	0	20370
CALDWELL, DOROTHY JUNE CALDWELL, HAZEL A MOUNTAIN RD	935	0	935
CALDWELL, DOROTHY JUNE CALDWELL, HAZEL ANN 378 MOUNTAIN RD	83497	199609	283106
CALISE, TAUNA R 21 OAK ST	39307	71291	110598
CALLAHAN, M LYNN 11 COOLIDGE ST	47879	107440	155319
CALVARY ASSEMBLY OF GOD 48 STRATTON RD	61660	359655	421315
CAMIRE, ROBERT L CAMIRE, LINDA R 308 WOODBOUND RD	68044	159383	227427
CAMP, JONATHAN A CAMP, KRISTIN S 199 INGALLS RD	56742	171980	228722
CAMPBELL OBRIEN REV TRUST, SALLY 566 GILMORE POND RD	250756	258879	509635
CAMPBELL, DENNIS P CAMPBELL, PATRICIA M 45 FOREST PARK	0	27260	27260
CAMPBELL, KENNETH D CAMPBELL, SUSAN T 435 MOUNTAIN RD	155043	302816	457859
CAMPBELL, KEVIN CAMPBELL, MAUREEN J 27 LEHTINEN RD	62570	130493	193063
CARDILLO, MYRNA J 94 FOREST PARK	0	34560	34560
CAREY, WENDY SUE AVERY, SETH A 43 HILLCREST RD	58776	178692	237468
CARLAND, ASTRO M 6 FOREST PARK	0	17942	17942
CARLTON, MICHAEL KUNSTEL-CARLTON, STACY 24 BRYANT RD	67768	108654	176422
CARON FAMILY REVOC TRUST THORNDIKE POND RD	80717	24480	105197
CARON II, DANIEL T CARON, AMY E 148 SHERWOOD LN	76290	165520	241810
CARON JR, EMILE L CARON, ELLEN L 38 GILMORE POND RD	51710	93190	144900
CARON, CYNTHIA A 8 SPRUCE ST	41730	97187	138917
CARON, ERNEST G CARON, MARTHA W 58 NUTTING RD	56120	68619	124739
CARON, JOSEPH A KOLO-CARON, LUCINDA M 378 THORNDIKE POND RD	82328	124499	206827
CARON, PETER J 19 CONTOOCOOK AVE	49763	109629	159392
CARON, RONALD J CARON, EVA P 796 NORTH ST	66553	114339	180892
CARPENTER, DAVID L 13 STRATTON RD #A	0	169574	169574
CARR, EMILY C THORNDIKE POND RD	30500	360	30860
CARR, HELEN B CARR, IAN R BRYANT RD	807	0	807
CARR, HELEN B CARR, IAN R 156 BRYANT RD	80998	173572	254570
CARR, ROBERT H CARR, EMILY C 354 THORNDIKE POND RD	86549	111606	198155
CARSON-MARTIN COMPANY INC 23 MAIN ST	55199	120835	176034
CARTY, CHAUNTELLE CARTY, DOUGLAS 368 RIVER ST	68346	159526	227872
CASAGRANDE FAMILY REVOCABLE TRUST 215 BRYANT RD	69608	231198	300806
CASAGRANDE, LOUIS CASAGRANDE, JULIE BRYANT RD	790	0	790
CASEY PRISCILLA M 10 FOREST PARK	0	10845	10845
CASET PRISCILLA MI ID FOREST PARK CASEY, DEBRA A 24 PROSPECT ST	49130	99472	148602
CASSIDY, DAVID CASSIDY, LEILA S 10 CROSS ST	39913	62558	102471
CASWELL, DAVID CASWELL, NANCY 36 FITCH RD CEDARWOOD DEVELOPMENT CORP DUBLIN RD	94289	194724	289013
	86841	8448	95289
CERVENKA REVOC TRUST, KAREN MARLENE 200 GILSON RD	432357	267862	700219

	Property Inve	entory - Year 2008			
Owner's Name	Co_grantee's Name	Location		Total Assessed Improvements	Total Assessed Parcel Value
CESOLINI, GARY S	CESOLINI, DEBRA A	22 FOREST PARK	0	20003	20003
CFC INVESTORS LTD	% PRINTEGRA CORP	45 KNIGHT ST	75672	824179	899851
CHADBOURNE, DAVID	CHADBOURNE, MICHELE M	26 SAWTELLE RD	59135	119323	178458
CHALKE, CAROL R	HYATT, PAUL J	27 SQUANTUM RD	48512	44093	92605
CHALKE, HEATHER ANNE		434 NORTH ST	49423	126440	175863
CHALKE, NORMAN R	CHALKE, JANET	2 BROOK ST	41460	66850	108310
CHAMBERLAIN JR, EARL R	CHAMBERLAIN, CAROL A	8 PEACE DR	105358	113699	219057
CHAMBERLAIN, DAVID M	CHAMBERLAIN, ERIN L	17 DARCIE DR	57935	105296	163231
CHAMBERLAIN, FRANCIS R	CHAMBERLAIN, ANN E	49 NUTTING RD	51170	149503	200673
CHAMBERLAIN, GEORGE	CHAMBERLAIN, RITA M	37 PROSPECT ST	48586	85658	134244
	CHAMBERLAIN, THERESA P		57935	138889	196824
CHAMBERLAIN, KEVIN F	,	18 DARCIE DR			
CHAMBERLAIN, MICHAEL H	CHAMBERLAIN, MARIA A	601 GILMORE POND RD	65997	158509	224506
CHAMBERLAIN, PETER J	CHAMBERLAIN, SHAUNA M	186 INGALLS RD	70333	123432	193765
CHAMBERLAIN, PHILIP	KETOLA, JODIE	167 HADLEY RD	64393	247389	311782
CHAMBERLAIN, ROBERT M	CHAMBERLAIN, MARY L	549 THORNDIKE POND RD	90558	168559	259117
CHAMBERLAIN, TODD M	CHAMBERLAIN, MAUREEN A	14 HILLCREST RD	48429	112076	160505
CHAMBERLAIN, W GARRETT	CHAMBERLAIN, KELLY-JO	10 CRESTVIEW DR	73333	170821	244154
CHARLES, BRENT M	CHARLES, KARLA E	11 MOORE PIKE	49702	189192	238894
CHARLESTON, GEORGE R		4 MEMORY LN	42300	60990	103290
CHARLONNE, DAVID M	CHARLONNE, HOLLY G	12 FELCH RD	48613	96030	144643
CHARLONNE, GERALD		145 OLD SHARON RD	38224	47818	86042
CHARLONNE, JOSEPH F	CHARLONNE, CYNTHIA A	9 HARLING ST	58235	105350	163585
CHARLONNE, RAYMOND J		15 SQUANTUM RD	48579	110684	159263
CHASE REV TRUST, ROBERT A	CHASE REV TRUST, ANN P	169 THORNDIKE POND RD	100296	219219	319515
CHASE REV TRUST, ROBERT A	CHASE REV TRUST, ANN P	THORNDIKE POND RD	2250	0	2250
CHAUVIN, WILLIAM P	CHAUVIN, MARGARET L	34 DARCIE DR	57935	146023	203958
CHAVEZ, FRED E	CHAVEZ, OZZIE	66 STRATTON RD	49100	171845	220945
CHESHIRE OIL COMPANY		31 PETERBOROUGH ST	38524	43543	82067
CHESHIRE OIL COMPANY		33 PETERBOROUGH ST	32104	0	32104
CHESNEY, ANDREW D	CHESNEY, CHRISTINE M	(W/S) GILMORE POND RD REAR	905	0	905
CHESNEY, ANDREW D	CHESNEY, CHRISTINE M	58 HEATH RD	66425	348422	414847
	CHESNET, CHRISTINE M		00423		230486
CHESSIE HOLDINGS LLC		443 A SQUANTUM RD #1		230486	
CHIASSON, GERARD J	CHIASSON, KAREN	74 HUNT RD	71554	239546	311100
CHIASSON, GERARD J	CHIASSON, KAREN	SQUANTUM RD	24233	7335	31568
CHILA, MICHAEL J		36 SCHOOL ST	41556	189391	230947
CHIN, MICHAEL		SANDERS RD	765	0	765
CHIN, MICHAEL		268 SANDERS RD	19727	1725	21452
CHOATE, TERRY L	CHOATE, NANCY	64 LORD VIEW DR	74621	227349	301970
CHOUINARD, BETTY A		82 PROSPECT ST	55905	140147	196052
CHRISTIAN, ALLAN A		16 FLETCHER DR	44520	92344	136864
CHRISTIAN, DONALD R		44 SHERWOOD LN	130214	193325	323539
CHRISTIAN, ERIC A	CHRISTIAN, SALLY A	5 BALDWIN RD	50007	205308	255315
CHRISTIAN, STEPHEN A	CHRISTIAN, CHARLENE	65 TURNPIKE RD	38768	62851	101619
CJA RENTALS LLC		8 BOURGEOIS ST	39913	154066	193979
CJA RENTALS LLC		17 MOUNTAIN RD	64796	160454	225250
CLAPP TRUST, ALLEN N		INGALLS RD	64269	0	64269
CLAPP TRUST, ALLEN N		111 INGALLS RD	79483	334785	414268
CLARK, BRIAN M	CLARK, JANE L	23 DARCIE DR	57935	146562	204497
CLARK, ERIC R		7 MARK ST	40139	64483	104622
CLARK, LISA A		51 TURNPIKE RD	41217	107721	148938
CLARK. MICHAEL C	CLARK, WANITA R	27 FOREST PARK	0	21419	21419
CLARK, SUSAN L	CLARK III, JESSE P	27 CRESTVIEW DR	66433	155125	21413
CLARK-KEVAN, JEFFREY M	CLARK-KEVAN, MARGERY A	125 SHERWOOD LN	79967	246075	326042
CLARKE, ELLEN R	CLARK-REVAN, WARGERT A	76 FOREST PARK	0	36923	36923
CLARKE, ELLEN R CLAYTON, DOUGLAS					
,		50 BULLARD RD	0	106391	106391
CLEVELAND, RICHARD A	CLEVELAND, PATRICIA	21 ELLISON ST	40666	90629	131295
CLIFTON, JEFFRY W		4 PARENT ST	48209	80574	128783
CLINTON SAVINGS BANK		16 FOREST PARK	0	17012	17012

	Property Inventor				
Owner's Name	Co_grantee's Name	Location	Total Assessed Land Value	Total Assessed Improvements	Total Assessed Parcel Value
CLOUTIER, ALBERT P	CLOUTIER, EILEEN	75 TURNPIKE RD	38070	82466	120536
CLOUTIER, FELIX A		LEHTINEN RD	2150	0	2150
CLOUTIER, FELIX A		58 LEHTINEN RD	300911	57152	358063
CLOUTIER, FELIX A	CLOUTIER BARBARA	69 RIVER ST	38768	53704	92472
CLOUTIER, MICHAEL A	CLOUTIER, TERESA M	19 CHARLONNE ST	55520	99368	154888
CLOUTIER, OWEN	CLOUTIER, WENDY D	148 PROCTOR RD	75658	225692	301350
CLOVER FARMS HOMEOWNERS ASSOC OF JAFFREY	% CHRISTINA HAYES	TURNPIKE RD	0	0	0
CLOVER FARMS HOMEOWNERS ASSOC OF JAFFREY	% CHRISTINA HAYES - PRESIDENT	TURNPIKE RD	0	0	0
CLOVER FARMS HOMEOWNERS ASSOC OF JAFFREY	% CHRISTINA HAYES	TURNPIKE RD	0	0	0
COATES, EDNA J		102 FOREST PARK	0	33848	33848
CODY, RALPH R		26 FITZGERALD DR	128346	126596	254942
COGGINS, MICHAEL	COGGINS, DARLENE	3 FOREST PARK	0	19783	19783
COLBY, ANNIE M	COLBY, BENJAMEN	82 FITZWILLIAM RD	61846	211535	273381
COLE, GARY C	COLE, MICHELLE M	378 NORTH ST	97135	195121	292256
COLEMAN, WILLIAM L	COLEMAN, MILDRED	43 PARSONS LN	114083	196527	310610
COLGATE, ROBERT H	COLGATE, TAMERA Z	24 RED GATE RD	77238	364419	441657
COLL JR TRUST, ARCHIE L	COLL TRUST, HELEN V B	15-17 COLLS FARM RD	66618	267055	333673
COLL JR TRUST, ARCHIE L	COLL TRUST, HELEN V B	NUTTING RD	207	201000	207
COLL JR TRUST, ARCHIE L	COLL TRUST, HELEN V B	396 NUTTING RD	70023	74198	144221
COLL JR TRUST, ARCHIE L	COLL TRUST, HELEN V B	398 NUTTING RD	55482	123013	178495
COLL JR TRUST, ARCHIE L	COLL TRUST, HELEN V B	77 OLD SHARON RD	41278	106596	147874
COLL, BRUCE P	COLL, DENISE M	AMOS FORTUNE RD	306	0	306
COLL, BRUCE P	COLL, DENISE M	AMOS FORTUNE RD	340	0	340
COLL, BRUCE P	COLL, DENISE M	40 AMOS FORTUNE RD	78974	325079	404053
COLL, BRUCE P	OOLE, DEINOE M	LORD VIEW DR	306	020079	306
COLL, BRUCE P		LORD VIEW DR	438	0	438
COLL, BRUCE P		NORTH ST	119	0	119
COLL, BRUCE P		NORTH ST	58622	97014	155636
COLL, BRUCE P		NORTH ST	410	0	410
COLL, BRUCE P		NORTH ST	4680	0	4680
COLL, BRUCE P		NORTH ST	176	0	176
COLL, CATHERINE S		63 NORTH ST	64650	192368	257018
COLL, CHRISTOPHER	COLL, JUDITH & COLL, ARTHUR J	19 BALDWIN RD	52542	107295	159837
COLL, JAMES K	COLE, SODITI & COLE, ARTHORY	58 TYLER HILL RD	43586	153980	197566
COLL, KENNETH J	COLL, MONIQUE C	75 TYLER HILL RD	63729	175550	239279
COLL, MARK R	COLL, LORI A	16 COLLS FARM RD	59435	114176	173611
COLL, MARK R	COLL, LORI A	390 NUTTING RD	94530	233393	327923
COLL, TIMOTHY	COLL, LORRAINE	26 HILLCREST RD	47478	87794	135272
COLLERAN, ELLEN V REVOC TRUST	COLLERAN, KATHLEEN M REVOC TRST	GAP MOUNTAIN RD	2970	0//34	2970
COLLERAN, ELLEN V REVOC TRUST	COLLERAN, KATHLEEN M REVOC TRST	GAP MOUNTAIN RD	1281	0	1281
COLLERAN, ELLEN V REVOC TRUST	COLLERAN, KATHLEEN M REVOC TRST	GAP MOUNTAIN RD	990	0	990
COLLERAN, ELLEN V REVOC TRUST	COLLERAN, KATHLEEN M REVOC TRST	338 GAP MOUNTAIN RD	70532	172594	243126
COLLINS, EVELYN		86 PROSPECT ST	63899	76749	140648
COLLINS, KEVIN M	COLLINS, NANCY J	71 SAWTELLE RD	61145	192364	253509
COLLUM, DAVID J	COLLUM, ANGELA M	72 NORTH ST	48589	84317	132906
CONNOLLY, CLIFFORD	CONNOLLY, ASHLEY	50 RIVER ST	42384	106273	148657
CONNOLLY, NANCY R	CONTROLLY, NOTICE I	227 GREAT RD	73730	206804	280534
CONNOLLY, THOMAS A	CONNOLLY, LORI	PROCTOR RD	684	200004	684
CONNOLLY, THOMAS A	CONNOLLY, LORI	276 PROCTOR RD	46839	319711	366550
CONNOLLY, TIMOTHY	DUNN, LISA	136 RIVER ST	40039	70730	112330
CONROY, KEVIN P	CONROY, JULIA C	110 STRATTON RD	47879	88421	136300
CONSTANT, LORI D		41 COBURN WAY	47879	169670	169670
CONSTANT, LORI D CONSTANT. PETER L		27 LETOURNEAU DR	49005	171004	220009
CONSTANT, PETER L CONTOOCOOK LAKE PARK ASSOC	% CHRISTINE A CREELMAN	TROTTING PARK RD	49005	0	41556
CONTOOCOOK LAKE PARK ASSOC	% CHRISTINE A CREELMAN	TROTTING PARK RD		0	
CONTOOCOOK LAKE PARK ASSOC	% CHRISTINE CREELMAN % CHRISTINE A CREELMAN	TROTTING PARK RD	780	0	780
CONTOOCOOK LAKE PARK ASSOC	% CHRISTINE A CREELMAN % CHRISTINE A CREELMAN	TROTTING PARK RD	325 4005	720	325 4725
COOK JR, JAMES	COOK. MARILYN	387 NUTTING RD	84129	185114	269243
	OUON, WANLETN	307 NOT TING KD	04129	100114	209243

	Property Inve				
Owner's Name	Co_grantee's Name	Location	Total Assessed Land Value	Total Assessed Improvements	Total Assessed Parcel Value
COOK, CHARLIE M	COOK, SHARON A	591 FITZWILLIAM RD	70033	130528	200561
COOKE, STEPHEN B		303 GREAT RD	83087	187636	270723
COOPER, WAYNE E	COOPER, LISA E	THORNDIKE POND RD	70000	180	70180
COOPER, WAYNE E	COOPER, LISA E	290 THORNDIKE POND RD	153866	402420	556286
COREY, THERESA D	, -	748 NORTH ST	84781	151133	235914
CORLISS, DAVID B	HERNANDEZ, MARTA E	80 MOUNTAIN RD	63709	100961	164670
CORMIER, DONNA	,	20 BROOK ST	36696	71524	108220
CORMIER, PEARL	WHALEN, DORIS	40 FOREST PARK	0		25764
CORNELLIER, JOHN G	,	31 SQUANTUM RD	54770	114331	169101
CORREIA REV TRUST, JOANNE MORIN		179 PROCTOR RD	76018	353355	429373
CORRIGAN ROBERT	CORRIGAN SUSAN	86 THORNDIKE POND RD	93099	187017	280116
CORTES, CHRISTINE ANN		298 SQUANTUM RD	0	31890	31890
COTA, ERNEST M	COTA, ARLINE J	54 LACY RD	52332	84190	136522
COTE, ALAN C	COTE, SUZANNE L	31 GILMORE POND RD	59060	167891	226951
COTE, ALAN C	COTE, SUZANNE L	RIVER ST	273	0	273
COTTAGE ST TRUST		426 NUTTING RD	0	143496	143496
COURCHENE, NORMAN	COURCHENE, RITA	87 INGALLS RD	29173	188068	217241
COURCHENE, NORMAN	COURCHENE, RITA	93 INGALLS RD	62517	162271	224788
COURNOYER FAMILY REV TRUST		34 NUTTING RD	48620	131537	180157
COURNOYER FAMILY REV TRUST		31 RIVER ST	46775	160595	207370
COURNOYER FUNERAL HOME INC		33 RIVER ST	69588	146342	215930
COURNOYER, MARK R	COURNOYER, MICHELLE D	11 DARCIE DR	57935	125285	183220
COURNOYER, PHILIP J	COURNOYER, PAULETTE	28 STRATTON RD	42750	177025	219775
COURNOYER, SARAH L	ooon noten, thoeente	31 FOREST PARK	42130		33060
COURTEMANCHE ET AL, EDWARD	COURTEMANCHE, RUTH	79 FOREST PARK	0		37878
CRAMB JR, DONALD W	CRAMB. LINDA D	18 FORCIER WAY	47791	118076	165867
CREEKMORE II, ROGER	CREEKMORE, DEBORAH L	198 CRESTVIEW DR	74443	131054	205497
CREELMAN FAMILY REALTY TRUST	% CHRISTINE CREELMAN	63 TROTTING PARK RD	85922	62611	148533
CREELMAN, HILDA	% CHRISTINE CREELMAN % CHRISTINE CREELMAN	MICHIGAN RD	50	02011	146555
CROCKER PROFESSIONAL ASSOC.	/ GIRISTINE CREELMAN	47 MAIN ST	73007	197369	270376
CROCKER, JEFFREY R	CROCKER, MARTHA R	59 HADLEY RD	36569	22542	59111
	CROCKER, MARTHAR	121 DEAN FARM RD	63160	192274	255434
CRONIN, KATHERINE COKER				140322	198377
CROSSLEY REV TRUST, SUZANNE M		119 MICHIGAN RD	58055		
CROWLEY, ELLEN R		741 GILMORE POND RD	74589	111590	186179
CROWTHER, KATHERINE M			49867	0	49867
		76 LACY RD	56454	101073	157527
CUDDIHEE REV TRUST, JULIET M		30 FOREST PARK	0	26255	26255
CUMMINGS, ROBERT A	CUMMINGS, TAMMY L	52 LACY RD	79311	300912	380223
		20 MEETINGHOUSE RD	65010		191402
CURRAN, LOUISE BUTLER		36 BRYANT RD	78898	152311	231209
		25 CHARLONNE ST #2	0	138797	138797
	CUTCHIN, SUSAN G	339 SQUANTUM RD	72988	138886	211874
CUTTER, BONNIE	CUTTER, JEFFREY E	89 WOODBURY HILL RD	92372	137493	229865
CUTTER, DOUGLAS		76-78 AMOS FORTUNE RD	60984	118925	179909
CUTTER, JEFFREY E	CUTTER, BONNIE A	WOODBURY HILL RD	14532		16366
CUTTER, JEFFREY, E	CUTTER, BONNIE A	117 WOODBURY HILL RD	46338	105558	151896
CUTTER, MILDRED		22 TURNPIKE RD	41260	84802	126062
CUZZI, ANTHONY C	CUZZI, JOANNE L	485 NORTH ST	49738	90129	139867
D'ENTREMONT, ELIZABETH		48 LAKEWOOD DR	97163	121103	218266
DAILEY, RUTH H		29 COBURN WAY	0		157774
DALY, KIRK C	DALY, REBECCA J	61 LORD VIEW DR	73961	186545	260506
DANGELANTONIO, ANTHONY J	DANGELANTONIO SARAH T	25 MOUNTAIN RD	65312		200960
DANIELS, MICHAEL J	DANIELS, SHIRLEY L	17 DEAN FARM RD	57156		234635
DANSER III, HAROLD W	DANSER, BARBARA B	773 GILMORE POND RD	99971	263234	363205
DAVENPORT, JAMES P	DAVENPORT, JACQUELINE A	21 SCHOOL ST	41217	105310	146527
DAVIDSON, RICHARD	DAVIDSON, JUDITH A	758 GILMORE POND RD	79368	218621	297989
			11010	404004	000004
DAVIS TRUST, SANDRA M		25 GOODNOW ST	41910	181891	223801

	Fioperty inventory -	Total Assessed	Total Assessed	Total Assessed	
Owner's Name	Co_grantee's Name	Location	Land Value		Parcel Value
DAVIS, CALEB N		488 DUBLIN RD	99549	155333	254882
DAVIS, COURTNEY W	BENNETT, TIFFANY L	42-44 WEBSTER ST	47492	153411	200903
DAVIS, DOROTHY N		107 THORNDIKE POND RD	68961	408577	477538
DAVIS, JAMES T		146 NUTTING RD	48300	94098	142398
DAVIS, MARLENE R		359 GREAT RD	72856	131649	204505
DAYTON, DENISE M		4 DUSTIN LN	0	170585	170585
DEBELL, CAROLYN	% CARMELLA DEBELL	SUNSET LN	29200	0	29200
DEBELL, CAROLYN	% CARMELLA DEBELL	11 SUNSET LN	47381	120253	167634
DECHAINE, KENNETH J	% CARINELLA IN DEBELL	21 LETOURNEAU DR			
*			50000	160557	210557
DECLERCQ ZUBLI, RICHARD R		60 WEBSTER ST	39520	73830	113350
DEDO, STEVEN H	DECRANDERE RALILA	539 MOUNTAIN RD	79818	165792	245610
DEGRANDPRE ET AL, MARTIN G		GILMORE POND RD	59982	0	59982
DEGRANDPRE, GERALD A. TRUSTEE	% DEGRANDPRE, JULIETTE T	219 GILMORE POND RD	71783	183030	254813
DEGRANDPRE, MARTIN G	DEGRANDPRE, REBECCA A	85 LACY RD	60677	147371	208048
DEGRANDPRE, REBECCA		DEAN FARM RD	1034	0	1034
DEGRENIER, KEVIN J	DEGRENIER, MAUREEN D	40 NELSON CIR	56715	139267	195982
DEIANA, PETER J	SPOON, MARY J	3 TROTTING PARK RD	66984	161897	228881
DEL ROSSI, CHRISTOPHER J		43 MAIN ST	46948	150494	197442
DELANO, ROBIN A	DELANO, PATRICIA F	14 CROSS ST	40928	128505	169433
DELAPARRA, RICHARD A	DELAPARRA, ROBIN	406 DUBLIN RD	88349	166402	254751
DELLASANTA, LORRAINE		74 NORTH ST	48457	87219	135676
DELROSSI CONSTRUCTION LLC, J	CARPENTRY LLC, ET	26-28 SANDERS RD	37536	0	37536
DEMMONS, GRANT T	DEMMONS, ANDREA B	296 SQUANTUM RD	52542	130715	183257
DENNIHAN, SHAWNN J		65 MONADNOCK VIEW DR	101930	182909	284839
DEPAUL, JAMES		590 FITZWILLIAM RD	63765	343349	407114
DEPIERREFEU, ALAIN Y		SANDERS RD (REAR)	1903	0	1903
DEROSIER, JOSEPH G	HILL, ABIGAIL K	24 CARMELLA DR	58775	102854	161629
DESBIENS, ALBERT H	DESBIENS, CATHY-ANNE	385 GREAT RD	71443	150046	221489
DESCHENES JR, PAUL L		TOWN FARM RD	711	0	711
DESCHENES, ANDRE J	DESCHENES, PAMELA L	155 RIVER ST	40982	25692	66674
DESCHENES, ARTHUR L	,	27 NORTH ST	37373	98470	135843
DESCHENES, CAL		61 GILMORE POND RD	48368	100490	148858
DESCHENES, CAROLYN		TOWN FARM RD	532	0	532
DESCHENES, CHARLES		196 DEAN FARM RD	47808	68475	116283
DESCHENES, DAVID M	DESCHENES, ANTONIA J	117 TOWN FARM RD	60881	166920	227801
DESCHENES, DEAN A	DEGGLENES, ANTONIA 3	41 DEAN FARM RD	54886	109053	163939
DESCHENES, JOSEPH L		TOWN FARM RD	3118	09055	3118
			2985	0	2985
DESCHENES, JOSEPH T			2985	0	2985
DESCHENES, MARGUERITE E					
DESCHENES, MARGUERITE E		115 TOWN FARM RD	55483	94199	149682
DESCHENES, MARION G		NORTH ST	10893	0	10893
DESCHENES, MARY	% ANNE DESCHENES & KATHLEEN DESCHENES	20 CHARLONNE ST	53057	69852	122909
DESCHENES, RAYMOND	DESCHENES, TERRI	105 MICHIGAN RD	57935	118042	175977
DESCHENES, RAYMOND		143 RIVER ST	77560	102294	179854
DESCHENES, ROBERT		198 DEAN FARM RD	62392	108162	170554
DESCOTEAUX, THOMAS	DESCOTEAUX, EILEENE	9 BRENDAN LN	49153	90855	140008
DESHAIES, AARON	DESHAIES, KAREN	14 JENNIFER LN	49190	133217	182407
DESILLIER III, ADRIEN	HAHN, NIVIA	6 HAMILTON CT	40249	87363	127612
DESIMONE, CHRISTOPHER A		4 MEADOW LN	40343	80901	121244
DESJARDINS, ALAN	COYE, TAMMY L	34 NORTH ST	40249	68966	109215
DESJARDINS, JACQUELINE		478 NORTH ST	64753	122689	187442
DESMARAIS FAMILY TRUST		10 PROSPECT ST	48682	111131	159813
DESMARAIS, ALFRED J	DESMARIAS, MARJORIE	24 PINECREST RD	44784	102962	147746
DESMARAIS, BRIAN K	SOLA, JENNIFER	13 AMBOY CR	54886	118655	173541
DESPRES REV TRUST, RONALD N	DESPRES REV TRUST, SHIRLEY A	49 MAIN ST	49100	187039	236139
DESPRES REV TRUST, RONDALD N	DESPRES REV TRUST, SHIRLEY A	41 MAIN ST	74340	178962	253302
DESPRES REVOC TRUST, SHIRLEY A	·	9 ST JEAN ST	39661	293	39954
DESPRES, MATHEW T	%DESPRES	58 NORTH ST	51920	177248	229168
,	,		0.020		

	Property Invent				
Owner's Name	Co_grantee's Name	Location		Total Assessed Improvements	Total Assessed Parcel Value
DESPRES, MICHAEL D	DESPRES, DEBRA LYNN	307 SQUANTUM RD	59792	156265	216057
DESPRES, PAUL	DESPRES, PEGGY	HADLEY RD	30666	0	30666
DESPRES, PAUL J	DESPRES, PEGGY A	134 HADLEY RD	62117	191651	253768
DESROCHES, LOUIS E	,	18 FOREST PARK	0		18414
DESROSIERS JR, GERALD J	DESROSIERS, MARK G	76 RIVER ST	39799	44012	83811
DESROSIERS, CHERYL A	AREIAS, BOBY C	24 LAKEWOOD DR	57965		207625
DESROSIERS, GARY	DESROSIERS, KENNETH	17 FOREST PARK	0		16830
DESROSIERS, ROLAND W	,	1 PINECREST RD	45986	61950	107936
DESROSIERS, ROLAND W	DESROSIERS, RACHEL J	5 PINECREST RD	56589	45961	102550
DESROSIERS, ROLAND W	DESROSIERS, RACHEL J	3 RIDGECREST RD	50948		217328
DESROSIERS, WAYNE A	DESROSIERS, MARCIA M	23 COBURN WAY	0		168163
DESTEPH, THOMAS	, -	1 DUSTIN LN	0		158365
DETORO, ARTHUR S	DETORO, CARLEEN E	24 SCHOOL ST	37847	136374	174221
DEUTSCHE BANK NATIONAL TRUST CO		255 OLD SHARON RD	49763	126693	176456
DEVENS, DAVID R		36 ROWLEY CIR	57534	110961	168495
DEVENS, RONALD W	DEVENS, SHEILA A	7 OAK ST	43080	121268	164348
DEVLIN, ALAN G		70 PROSPECT ST	55693	139136	194829
DEVLIN, JUDITH P	TRUSTEE OF J DEVLIN REV TRUST	11 SUNNYFIELD DR	47720		186523
DEVLIN, KATHLEEN P	DEVLIN, RITA M	171 HADLEY RD	71623		329191
DEVLIN, MATTHEW P		4 GROVE ST	39989		74361
DEWALL, BENJAMIIN J	DEWALL, LORI A	373 MOUNTAIN RD	61782		185128
DEWEES, DARREN W	DEWEES, BERNADETTE	314 SQUANTUM RD	61175		149595
DIAB, JOSEPH P	DIAB, VERONIKA	50 SAWTELLE RD	58685		206180
DICKEY III, LEROY J	BRITTON, LOUISE	79 DEAN FARM RD	56940		158996
DILL, JAMES R	51101., 200.02	11 GROVE ST	40774	76707	117481
DILLINGHAM, MELISSA		26 COBURN WAY	0		177836
DINNIGAN, JULIE A		51 HOWARD HILL RD	48682		161844
DIONNE, ERIC M	DIONNE, STEPHANIE L	369 NORTH ST	61019		159822
DIONNE, MICHAEL R	DIONNE, LINDA M	25 LAWRENCE ST	59311	142143	201454
DIONNE, NORMA A	,	44 RIVER ST	41560		137520
DIONNE, PAUL F	DIONNE, PATRICIA E	45 RIVER ST	41164	95136	136300
DIONNE, REBECCA A	,	25 CHARLONNE ST #4	0		140981
DIRUSSO, DONNA		5 ST JEAN ST	39963		112466
DISHONG, GEORGE W	DISHONG, EVA T	40 BRYANT RD	78080		307382
DOANE, THOMAS A	DOANE, CHRISTINE A	174 GREAT RD	102911	242375	345286
DODGE, JAMES B	DODGE, ANN F	97 FOREST PARK	0_0		35409
DODGE, JAMES G	DODGE, VIRGINIA B	24 COBURN WAY	0		164604
DODGE, RAYMOND T	DODGE, ARLENE J	155 NUTTING RD	49893		145398
DOMBROSKI REVOC TRUST	,	74 CRESTVIEW DR	60714	186528	247242
DONAHUE, ROBERT J		346 NORTH ST	60618		177100
DONNELLY, JANET M	DONNELLY, PATRICIA A	153 SQUANTUM RD	57935		184987
DONNELLY, PATRICIA A	DONNELLY, JANET	90 AMOS FORTUNE RD	0		0
DONOVAN, AMY J	- ,-	3 LIBBY CT	48586	147847	196433
DONOVAN, GLENN A	DONOVAN, JACQUELINE M	32 RIVER ST	40577	95210	135787
DONOVAN, LAWRENCE E	DONOVAN, BERNICE T	17 JENNIFER LN	58025	162837	220862
DONTJE, TERRY D	DONTJE, CYNTHIA C	385 MAIN ST	67720	271656	339376
DOREMUS, DAVID E	DOREMUS, DOROTHY	17 NUTTING RD	42900	83730	126630
DOREMUS, NATHAN G	,	23 NUTTING RD	42520	99652	142172
DOUGLAS, CHARLES N		546 NORTH ST	63048	116056	179104
DOWD, MICHAEL M		28 RIVER ST	41034	123661	164695
DOWER, WALTER R	DOWER, ANNA M	36 PROSPECT ST	48950	98374	147324
DOWLAND, DAVID C	DOWLAND, LARA K	209 INGALLS RD	64423	104021	168444
DPD PROPERTIES LLC	,	MARIA DR	112837	0	112837
DPD PROPERTIES LLC		MARIA DR	307	0	307
DPD PROPERTIES LLC		MARIA DR	2490	0	2490
DPD PROPERTIES LLC		MARIA DR	62433	0	62433
DPD PROPERTIES LLC		MARIA DR	61676		61676
DRAEGER, ERIC J	DRAEGER, LAURA J	3 ERIN LN	48703	140719	189422
BIGLECER, ENOU			-0703	140718	103422

Owner Co.grantes's Name Leadlon Land Value Improvement Parcet Value DAARSE, LUCTH YOUNG 130 PARKER RD 82/346 1297/9 21/204 DRAWSE, LUCTH YOUNG 20 CLENDER, ARLENE M 32 OLANDER POURD 44106 14037/9 21/204 DEW, JAMES L DREW, LABLE W 20 DARENT ST 44573 11/302 21/204 DREW, JAMES L DREW, LABLE W 20 DARENT ST 44573 11/302 21/404 DREW, JAMES L DREW, LABLE W 20 DARENT ST 44573 11/302 21/404 DREW, LABLE W 20 DARENT ST 44573 11/302 21/404 DREW, LABLE W 20 DARENT ST 44573 11/302 21/404 DREWL LAURE KEL DRESCOLL, LAURE KEL 61 DRESCOLL, AVAN W 61		Topeny Inventory - Tear 2000		Total Assessed	Total Assessed	d Total Assessed
DREW, DRAW M 31 GLIMORE POND PD 44100 140557 14977 DREW, DRAW PD CALLENSEN ALLENSEN	Owner's Name	Co_grantee's Name	Location			
DREW, DRAW M 31 GLIMORE POND PD 44100 140557 14977 DREW, DRAW PD CALLENSEN ALLENSEN				832/15	120270	212524
DHEW, DOWS E SHATHORN RD 5442 11855 T2857 DERV, DINARD N POLLENDER, ARLENE M 20040400CCV VIEW DR 0.400 170500 24700 DERV, LENARD N DERV, LESUE A FETER D 4000400CCV VIEW DR 74058 150202 24100 DERV, MICHAEL G GERV, LESUE A FETER D 4000400CT VIEW DR 74058 150200 24150 DERV, MICHAEL G GERV, MICHAEL G 200400CT VIEW DR 72037 24150 254647 DESCOLL, DAVID M DERSCOLL, ANARDA MOUHATAI ND 6111 114050 17521 DERSCOLL, ANARDA DERSCOLL, ANARDA 78007100 ND 78531 159882 254847 DUBEL, PETER I DUBEL, MICHAE M 78007100 ND 65530 9773 149613 DUBEL, PETER I DUBELN, MICHAE MARKA 100111M 15071 10351 113885 DUBEL, PETER I DUBELN, MICHAE MARKA 100111M 100111M 100111M 100111M 100111M 100111M 100111M 100111M 100111M 1001111M 100111M 100111M						
DEEW, JAMEN POLLENDER, ARLENE M 2 MONNANCCK VIEW DR 90420 177300 277200 DERW, JAMEN L DVRR, SAULEL W 20 PARENT ST 44579 13522 145201 DERW, JAMEN L 20 PARENT ST 44579 13522 145201 DERV, LEDUR LARVIN 20 PARENT ST 44579 13522 145201 DERVD, LEDVE TUUT, VILLAM M DRISCOLL, PATENCIA E MOUNTAIN RD 1341 0 1341 DRISCOLL LAVOR MUNICAM DRISCOLL, PATENCIA E MOUNTAIN RD 1343 30330 30330 DUBE, CHARLES O DUBE, LORAL PATENCIA E SPOREST PARK 0 30330 30300 DUBE, CHARLES O DUBE, LINDITH M 56 POREST PARK 0 195582 245413 DUBE, CHARLES O DUBE, LINDIA M HUIT RD 72210 46683 77187 DUBLIN, PETER H DUBLIN, JANA W SULANTIMO 60130 12057 13957 DUBLIN, PETER H DUBLIN, JANA W MOUNTAIN RD 73033 10 73033 DUBLIN, PETER H DUBLIN, JANA W						
DREW, MARY L DREW, LESULE & PETER D) 4 MONARDOCK (WE VDR PR 7406 74068 130226 124220 DREW, MARY LO GIBR. JENNIFER L 228 NORTH ST 48879 113275 1162901 DREW, MARY LO GIBR. JENNIFER L 228 NORTH ST 58880 152775 211683 DREXDL LAURENCE J DRISCOLL, PATRICIA B 60 DRISCOLL WARK 61175 114068 77333 100333 33333 DRISCOLL, LAURENCE J DRISCOLL, JOHTH M 182 MOURTAIR NR D 74833 100038 2249431 DRISCOLL, MARK NR D TASSI TOND RO 72431 14562 249413 DRISCOLL, MORTH RD TASSI TOND RO 72433 16003 12079 DUBLIN, PETER H DUBLIN, JANA W 80 JUNT RD 6330 0 8303 DUBLIN, PETER H DUBLIN, JANA W SOLANTUM RD 7333 0 7333 DUBLIN, PETER H DUBLIN, JANA W SOLANTUM RD 7333 0 7333 DUBLIN, PETER H DUBLIN, JANA W SOLANTUM RD 7333 0 73335 0						
DREW, MARY M DYRE, SAMUEL W 20 PARENT ST 45578 113822 12803 DREW, MICHAEL LEVICO TRUST, WILLIAM M IIII AND TRUCK AND TRUST, MARCH NT 16 HACH NT 25097 214570 221680 DRESCUL, LEVICO TRUST, WILLIAM M PRISCOLL, PATRICIA E BORSCOLL MARY M 1175 11066 177541 DRESCUL, MICHELE M DRESCUL, MARY M 0 30330 30330 30330 DRESCUL, MICHELE M DRESCUL, MARY M 100175 10689 224928 DUBLE, APARTEN P DUBLIN, PATRICIA E 6 FROST PARK 0 30330 30330 DUBLIN, PATREN H DUBLIN, MARY M 101111 110111<						
DREW, MICHARLE G GBR, LENNFER L 222 NORTH ST 5883 12275 214370 214370 DRISCOLL FAVOR M DRISCOLL FAVOR M DRISCOLL FAVOR MR DY 1341 0 1341 DRISCOL FAVOR M DRISCOLL FAVOR MR DY 1314 0 1333 13033 DRISCOL FAVOR MR DY DRISCOL FAVOR MR DY 1344 0 3333 13033 13033 13033 13033 13033 13033 13033 13033 13033 13033 13033 1436311 1436363 144						
DRISCOLL PAYER TRUELAMM DRISCOLL PAYERCIA B DRISCOLL PAYERCIA B DRISCOLL PAYERCIA PAYERCIA PAYERCIA B DRISCOLL PAYERCIA PAYERC						
DRISCOLL JAVIDM M DRISCOLL PATRICIA B MOUNTAIN RD 1541 0 1341 DRISCOLL JAVIDRUTCI E M DRISCOL PATRICIA E BORISCOL WAY 6175 114066 DRISCOLL JAVIDRUTCI E M DRISCOL PATRICIA E BORISCOL WAY 6175 114066 DRISCOL JAVIDRUTCI E M DRISCOL PATRICIA E BORISCOL WAY 6175 114068 DRISCOL SAL MENDE FOR COLL JAVID E BORISCOL PATRICIA E BORISCOL SAL MEDIA DRISCOL SAL MENDE E DRISCOL PATRICIA E M DRISCOL PATRICIA E BORISCOL SAL MEDIA DRISCOL SAL MEDIA E DRISCOL PATRICIA E M DRISCOL PATRICIA E BORISCOL SAL MEDIA DRISCOL SAL MEDIA E DRISCOL PATRICIA E M DRISCOL PATRICIA E BORISCOL SAL MEDIA DRISCOL SAL MEDIA E DRISCOL PATRICIA E M DRISCOL PATRICIA E BORISCOL SAL MEDIA DRISCOL SAL MEDIA E DRISCOL PATRICIA E M DRISCOL PATRICIA E BORISCOL SAL MEDIA DRISCOL SAL MEDIA E DRISCOL PATRICIA E BORISCOL PATRICIA E BORISCOL PATRICIA E BORISCOL SAL MEDIA DRISCOL SAL MEDIA E DRISCOL PATRICIA E BORISCOL PATRICIA E BORISCOL PATRICIA E BORISCOL SAL MEDIA DRISCOL SAL MEDIA E DRISCOL PATRICIA MA MEDIA E BORISCOL PATRICIA E BORISCOL E BORISCOL PATRICIA E BORISCOL PATRICIA E BORISCOL E BORISCOL PATRICIA E BORISCOL PATRICIA E BORISCOL E BORISCOL E BORISCOL E BORISCOL PATRICIA E BORISCOL E BORISCOL PATRICIA E BORISCOL E BORISCO		GIGH, JENNII EK E				
DRISCOLL LARGENCE J DRISCOLL ADRENCE J BERCOLL ADRENCE J						
DRISOLL, SERAM M DRISOLL, SERAM K 0 33330 30330 DUBC, CHARLES O DUBE, CLULLE Y 6 FROST PARK POND RD 78831 168682 224813 DUBE, CHARLES O DUBE, CALLE Y 6 FROST PARK POND RD 78831 163822 224813 DUBE, NERREY J DUBE, MARK POND RD 78831 163823 143813 DUBLN, PETER H DUBLN, JANA W 22 HURT RD 69130 103311 143826 DUBLN, PETER H DUBLN, JANA W 22 HURT RD 60577 103311 143826 DUBOS, LINDA TCROSS ST 40577 103311 143826 DUBOS, LINDA TCROSS ST 40577 103311 143826 DUBOS, LINDA TCROSS ST 40577 10137 11977 DUBOR, NAREY S BUBOS, LINDA 7000 7000 7000 DUBOR, NOSEMARY TOBLENERREY TRUST, MARGARET T GUMORT, RARES S 000000 73209 0 7000 DUNCAN, GEORGE B AUCONT, PATRICIA M 805 SQUANTUM RD 60515 144660 11000 1100						
DRISCOLL, SEAN M DRISC, UL, JUDITH M 12 MUNITAIN RD 7483 190093 264262 DUBE, CHARLES O DUBE, CARLE M 78 NUTTING RD 78830 94783 145882 264813 DUBE, PERR H DUBLIN, JANA W 82 NUTTING RD 78230 94783 143813 DUBLIN, PETR H DUBLIN, JANA W 82 NUTIN RD 9503 12037 68393 DUBORS, LINDA DUBLIN, JANA W 82 NUTIN RD 9503 10311 143885 DUBORS, LINDA DUBORS, LINDA MUSCIN, BERNARD M MUNTIN RD 73033 0 73033 DUESN, RURST, MARS S DUSENBERRY TRUST, MARGARET T GILMORE POND RD 73099 0 73039 DUSCAN, ROSENARC DUMONT, PATRICIA M MOURAN, ROSENARC 10101 13446 11010 13446 11010 13446 11010 13446 11010 13446 11010 13447 11011 11011 11011 11011 11011 11011 11011 11011 11011 11011 11011 11011 11011		DRISCOLL, PATRICIA E				
DUBE, CHARLES O DUBE, LUCILLE Y 6 FRONT POND RD 78331 186882 246413 DUBL, PETER H DUBLIN, JANA W HUNT RD 72219 4968 77187 DUBLIN, PETER H DUBLIN, JANA W HUNT RD 6730 12037 168509 DUBLIN, PETER H DUBLIN, JANA W SCHANTUM RD 6330 0 6330 DUBLOR, LINAR DUBLIN, JANA W SCHANTUM RD 6330 0 6330 DUBLOR, LINAR DUBLIN, PETER H DUBLIN, PETER H 0 11957 6330 10 73303 DUCANR, ROBERT C DUSENDERRY TRUST, MARGARET T GILMORE POND RD 00161 0 1103151 DUGAN, ROSENGERY DUSENDERRY TRUST, MARGARET T GILMORE POND RD 60515 134450 1100 DUGAN, ROSENGER DUNCAN, DEIRDRE RED CATE RD 1100 0 1100 DUNCAN, GEORGE BALOCH DUNCAN, DEIRDRE 17 COLTON DR 0 51517 1151647 DUNN, SALLY B 25 GUANTUR RD 63533 61417 115164 115164						
DUBE, PIERRE J DUBE, GAYLE M 78 MUTTING RD 44830 94783 143813 DUBLIN, PETER H DUBLIN, JANA W 82 HUNT RD 66130 120378 189509 DUBLIN, PETER H DUBLIN, JANA W 82 HUNT RD 66130 120378 189509 DUBOS, LINDA - 17 GOSS ST 40577 10331 14388 DUBOS, LINDA - 17 GOSS ST 40577 10331 14388 DUBOS, LINDA - 17 GOSS ST 40577 10331 14388 DUBOS, LINDA - 17 GOSS ST 40577 10331 13332 DUBOS, LINDA - 100511 0 13302 0 73028 DUESENDERRY TRUST, LANES S DUSENDERRY TRUST, MARGARET T GIMORE POND RD 73209 0 73209 DUNCAN, GEORGE BALOCH - RED GATE RD 1100 0 1100 DUNCAN, GEORGE BALOCH - 17 COLTON DR 105797 260771 11620 DUNCAN, GEORGE BALOCH - 17 COLTON DR <						
DUBLIN, PETER H DUBLIN, JANA W HUN RD 72219 4968 77187 DUBLIN, PETER H DUBLIN, JANA W SQLANTUM RD 8330 0 8830 DUBOIS, LINDA T/ CROSS ST 40577 10311 143888 DUBOIS, LINDA MOSIDS BERNARD M MOUNTAIN RD 73033 0 73033 DUBOIS, LINDA BERNARD M GUMARE PORD RD 103161 0 103161 DUESENBERRY TRUST, JAMES S DUSENBERRY TRUST, MARGARET T GLIMORE PORD RD 103161 0 103161 103161 103161 103161 103						
DUBLIN, PETER H DUBLIN, JANA W B2 HUNT RD 66130 1203" 18850 DUBLIN, PETER H DUBLIN, JANA W SCILANTUM RD 8830 0 8830 0 8830 0 8830 0 8830 0 8830 0 8830 0 8830 0 8830 0 73033 0 7303 7404 7404 7404 7404 7404 7444 7404 7404 7404 740404 75071 11620						
DUBLIN, PETER H DUBLIN, JANA W SUBANTUM RD 8833 0 8833 0 8833 0 8833 0 8833 0 8833 0 8833 0 8833 0 77333 0 77333 0 77333 0 77333 0 77333 0 77333 0 77303 0 77313 77603 7911 <th77100< th=""> 7910 <th7710< th=""> <t< td=""><td></td><td></td><td></td><td></td><td></td><td></td></t<></th7710<></th77100<>						
DUBOIS, LINDA DUGIS, SERNARD MOURTAIN RD 7303 0 7303 1303 1303 1303 1303 1303 1303 1303 1303 1303						
DUBOIS, LINDA DUBOIS, BERNARD M MOUNTAIN RD 7303 0 73033 DUCHAINE, ROBERT C 9COREST PARK 0 19191 7191 DUESENBERRY TRUST, JAMES S DUSENBERRY TRUST, MARGARET T GLMORE POND RD 103161 0 73203 DUESENBERRY TRUST, JAMES S DUSENBERRY TRUST, MARGARET T GLMORE POND RD 77209 0 73203 DUGAN, ROSEMARY DUMONT, PATRICIA MAGARET T GLMORE POND RD 77209 0 73203 DUNAN, GEORGE BALOCH RED GATE RD 1100 0 11100 DUNAN, ACREGE BALOCH RED GATE RD 1100 0 11102 DUNN, KATLEEN 17 COLTON DR 0 115627 25617 DUNN, KATLEEN 17 COLTON DR 0 9563 0 9563 DUNNNS R, LLOYD EHTINEN RD 3963 0 9563 316165 DUPONT, JERNIS A DUPONT, MARILYN J 19 SHERWODO LN 8274 19883 272145 DUPONT, JERNIS A DUPONT, MARILYN J 19 SHERWODO LN 82764 19		DUBLIN, JANA W				
DUCHAINE, ROBERT C 9 FOREST PARK 0 19197 19197 19197 DUESENBERRY TRUST, JAMES S DUESENBERRY TRUST, MARGARET T GILMORE POND RD 12036 0 72209 0 72209 DUGGAN, ROSENMARY 3B TURNPIKE RD 47791 216567 264358 DUMONT, JAMES E DUMONT, PATRICIA M 308 SQUANTUM RD 60515 134450 119490 DUNCAN, GEORE B RED GATE RD 11100 0 11100 DUNCAN, GEORE B RED GATE RD 1200 0 11020 DUNCAN, GEORE B 117 COLTON NR 0 151647 151647 DUNN, NGRETER H DUNCAN, DEIRDRE 251 GIGSON RD 12080 15651 282775 DUNN NGRET VD DUNN, SALLY B 251 GIGSON RD 49249 191955 2439775 DUNN NGRET VD DUPONT, MARILYN J 193 FREMODD IN 42274 19136 147561 DUPONT, DENNIS A DUPONT, MARILYN J 194 FRANDOD IN 42274 19391 272145 DUPONT, MELL, MCHELE C 7766757 FARK						
DUESSNBERRY TRUST, JAMES S DUSESNBERRY TRUST, JAMES S DUSESNBERRY TRUST, JAMES S O 73209 0 73209 DUGGAN, ROSEMARY BURNPIK RD 47791 216567 284358 DUGAN, ROSEMARY 39 TURNPIKE RD 47791 216567 284358 DUNCAN, GEORGE BA RED GATE RD 11100 0 1100 DUNCAN, GEORGE BA.COH RED GATE RD 1200 0 151647 DUNNA, SALVE RED GATE RD 1200 0 151647 DUNN, KATLEEN 75971 116220 0 3953 DUNN, ROBERT W DUNN, SALLY B 251 GILSON RD 112266 155791 285771 DUNNON JR, LLOYD 282 SQUANTUM RD 48429 101005 145515 31655 DURTON, MONGUE L 282 SQUANTUM RD 48429 101055 31655 31655 DUPONT, MARILYN J 19 SHERWODD LN 82764 189381 2727445 DUPONT, MARILYN J 19 SHERWODD LN 82764 189381 272445 DUPONT, MARILYN J 19 SHER		DUBOIS, BERNARD M				
DUESENBERRY TRUST, JAMES S DUESENBERRY TRUST, MARGARET T GILMORE POND RD 7209 0 7209 DUGGAN, ROSCHARY JURNPIKE RD 470 26667 264358 DUNCAN, GEORGE B DUMONT, PATRICIA M 308 SOUANTUN RD 60515 13446 194965 DUNCAN, GEORGE B RED GATE RD 1200 0 1100 DUNCAN, GEORGE B RED GATE RD 1200 0 1200 DUNCAN, PETR H DUNCAN, DEIRDRE 17 COLTON DR 0 151647 156371 DUNNN, SI, LLOYD LEHTINEN RD 3953 0 39533 100 39533 DUNNN, JR, LLOYD LEHTINEN RD 3963 107177 2263047114 178024 109085 149541 DUPONT, JERFREY A WISELL, MICHELE C 70 FOREST PARK 0 35155 35155 DUPONT, JARRILYN J 19 SHERWOOD LN 82834074 1290672 129072 DUPUNS, RANS DUPUNS, LEAM A SAWTELLE RO 2306 23263 3127455 DUPUNS, KETH A DUPUNS, LEAM A						
DUGGAN, ROSEMARY 39 TURNKE RD 47791 216567 264383 DUMORT, JARKES E DUMONT, PARICIA M 308 SOUANTUN RD 60515 134450 1949655 DUNCAN, GEORGE BA.LOGH RED GATE RD 11000 0 11000 DUNCAN, GEORGE BA.LOGH RED GATE RD 1200 0 1200 DUNCAN, GEORGE BA.LOGH COLTON DR 0 151647 151647 DUNN, KATLEY M DUNN, SALLY B 210 GILSON RD 112986 155731 28877 DUNNN, JR, LLOYD LINNON MOUGU E 141 LEHTINEN RD 50343 61417 11760 DUNTON, MONIOUE L 250 JUANTUM RD 48429 101085 148544 DUPONT, DENNIS A DUPONT, MARILYN J 19 SHERWODD LN 82764 189381 272145 DUPONT, DENNIS A DUPUIS, LISAM 194 MICALLS ROND 65009 12565 35155 DUPUIS, RIANS DUPUIS, LISAM 194 MICALLS ROND 65009 12663 31367 DUPUIS, RIANS DUPUIS, LEAH A SAWTELLE RD 22636 23386	,					
DUMORT, JAMES E DUMORT, PATRICIA M 308 SQUANTUM RD 6015 134.400 194965 DUNCAN, GEORG B RED GATE RD 1100 0 1200 DUNCAN, GEORG B RED GATE RD 1200 1200 DUNCAN, PETR H DUNCAN, DEIRDRE 115 SPRUCE ST 40249 75971 11620 DUNN, KATHLEEN DUNN, SALLY B 251 GLSON RD 12986 155791 26877 DUNNN, JR, LLOYD LEHTINEN RD 3533 61417 117160 DUPONT, JERFEY M DUPONT, MARILYN J 19 SHERWOOD LN 48269 10085 149672 DUPONT, JERFEY A WISELL, MICHELE C 70 FOREST PARK 0 3515 3155 DUPONT, JERFREY A UJPUS, LISA M 194 INGALLS RD 7033 17872 249057 DUPUS, RIAN S DUPUS, LEAH A SAWTELLE RD 2269 0 2289 DUPUS, KEITH A DUPUS, LEAH A SAWTELLE RD 2283 36861 213979 DUPUS, KEITH A DUPUS, LEAH A SAWTELLE RD 22830 36861	,	DUESENBERRY TRUST, MARGARET T			-	
DUNCAN, GEORGE B. RED GATE RD 11100 0 11100 DUNCAN, GEORGE BALOGH RED GATE RD 1200 0 1200 DUNCAN, GEORGE BALOGH IN SPRUCE ST 4029 7571 11620 DUNN, KATLERN 0 151647 151647 151647 DUNN, ROBERT W DUNN, SALLY B 251 GLISON RD 12986 155791 258077 DUNNING JR, LLOYD LEHTINEN RD 50343 61417 111760 DUNON, MONDE L 28 GUANTUM RD 63493 61417 111760 DUPONT, DENNIS A DUPONT, MARILYN J 19 SHERWOOD LN 82764 18931 272145 DUPUNT, DENNIS A DUPUNT, LENNIS 0 9315 53155 31155 DUPUS, SEIAN S DUPUIS, LEAN A SAWTELLE RD 65009 12663 190672 DUPUIS, SEIAN S DUPUIS, LEAN A SAWTELLE RD 42300 061235 25864 190797 DUPUIS, SEIAN A DUPUIS, LEAN A SAWTELLE RD 42300 061235 25864 1303167						
DUNCAN, CECRGE BALOCH RED GATE RD 1200 0 1200 DUNCAN, CECRGE BALOCH DUNCAN, DERDRE 11 SPRUCCS ST 40249 75971 111820 DUNN, KATHLEEN 17 COLTON DR 0 151647 151647 DUNN, KATHLEEN 251 GLISON RD 112986 155791 268777 DUNNING JR, LLOYD LEHTINEN RD 3953 00 3953 DUNNON, MONIOUE L 282 SQUANTUM RD 48429 101085 149514 DUPONT, TERNS A DUPONT, MARILYN J 19 SHERWOOD LN 82724 189381 272145 DUPONT, TERNS A DUPONT, MARILYN J 19 SHERWOOD LN 8274 198351 33155 DUPONT, SERREY A WISELL, MICHELE C 74 GLIMORE POND RD 65009 125663 190672 DUPUIS, LISA M DUPUIS, LAH A SAWTELLE RD 2289 0 2289 DUPUIS, KEITH A DUPUIS, LEAH A SAWTELLE RD 2283 4678 231879 DUPUIS, KEITH A DUPUIS, LEAH A SAWTELLE RD 2806 78848 103344 </td <td></td> <td>DUMONT, PATRICIA M</td> <td></td> <td></td> <td></td> <td></td>		DUMONT, PATRICIA M				
DUNCAN, PETER H DUNCAN, DEIRDRE 11 SPRUCE ST 40249 75971 115207 DUNN, KATHLEEN DUNN, SALLY B 251 GLSON RD 112986 155791 28877 DUNN, RATHLEEN DUNN, SALLY B 251 GLSON RD 112986 155791 28877 DUNN, RATHLEEN DUNN, SALLY B 251 GLSON RD 112986 155791 28877 DUNN, RATHLEEN DUNN, SALLY B 251 GLSON RD 50343 61417 111700 DUNON, MONIQUE L 282 SQUANTUM RD 48429 101085 14451 1411281 27145 39155 39155 39155 39155 39155 391672 39672 3						
DUNN, KATHLEEN 17 COLTON DR 0 151647 151647 DUNN, ROBERT W DUNN, SALLY B 251 GLSON RD 129833 60 3983 DUNNING JR, LLOYD 141 LEHTINEN RD 5933 61 3983 DUNNING JR, LLOYD 282 SQLANTUM RD 48429 101085 149514 DUPONT, DENNIS A DUPONT, MARILYN J 19 SHERWOOD LN 82764 199381 272145 DUPONT, DENNIS A DUPONT, MARILYN J 19 SHERWOOD LN 82764 199381 272145 DUPONT, DENNIS A DUPUIS, LISA M 19 SHERWOOD LN 65009 125663 199672 DUPUIS, BRIAN S DUPUIS, LEAH A SAWTELLE RD 7033 17274 249057 DUPUIS, BRIAN S DUPUIS, LEAH A SAWTELLE RD 42300 0 242905 DUPUIS, KEITH A DUPUIS, LEAH A SAWTELLE RD 42303 103344 129907 DUPUIS, KEITH A DUQUETE, KENNETH P 311 FITZWILLIAM RD 49618 110107 159725 DURAND, KENETH A DUQUAU, TECHNIK POND RD 228						
DUNN, ROBERT W DUNN, SALLY B 251 GLSON RD 112986 15571 268777 DUNNING R, LLOYD LEHTINEN RD 50343 61417 111760 DUNNING R, LLOYD 282 SQUANTUM RD 48429 101085 149514 DUPONT, DENNIS A DUPONT, MARILYN J 19 SHERWOOD LN 82764 189381 272145 DUPORT, JEFREY A WISELL, MICHELE C 70 FOREST PARK 0 35155 35155 DUPUS, SRIAN S DUPUS, LISA M 194 INGALLS RD 70333 178724 249057 DUPUS, BRIAN S DUPUIS, LEAH A SAWTELLE RD 2269 0 2259 DUPUIS, KEITH A DUPUIS, LEAH A SAWTELLE RD 42300 0 42300 DUPUIS, KEITH A DUPUIS, LEAH A SAWTELLE RD 46135 25264 313879 DUQUETTE, MARY K DUPUIS, LEAH A SAWTELLE RD 46136 76843 10344 DURKELJACOBS INC THORNDIKE POND RD 28264 313879 104344 2149057 24456 78888 103344 <	DUNCAN, PETER H	DUNCAN, DEIRDRE	11 SPRUCE ST			116220
DUNINIG JR, LLOYD LEHTINEN RD 3953 0 3953 DUNINIG JR, LLOYD 141 LEHTINEN RD 53343 61417 111000 DUNNING JR, LLOYD 282 SQUANTUM RD 48429 101085 149514 DUPONT, DENNIS A DUPONT, MARILYN J 19 SHERWODD LN 82764 189381 272145 DUPONT, JEFREY A 0 35155 35155 35155 35155 35155 35167 391672 29072 29269 22663 129057 3933 167324 249057 31575 35185 35185 35185 35185 35185 35185 35185 35185 35185 35185 35185 35185 3518	DUNN, KATHLEEN					
DUNING JR, LLOYD 141 LEHTINEN RD 50343 61417 111760 DUNTON, MONIQUE L 282 SQUANTUM RD 48429 101085 714951 DUPONT, DEINISA DUPONT, MARILYN J 19 SHERWODD LN 82764 189381 272145 DUPONT, JEFFREY A WISELL, MICHELE C 70 FOREST PARK 0 35155 53155 DUPUIS, BRIAN S DUPUIS, LSA M 194 INGALLS RD 70333 178724 249057 DUPUIS, REIAN S DUPUIS, LEAH A SAWTELLE RD 42300 0 42300 DUPUIS, KEITH A DUPUIS, LEAH A SAWTELLE RD 2269 0 2269 DUPUIS, KEITH A DUPUIS, LEAH A SAWTELLE RD 42405 7864 13379 DUQUETTE, MARY K DUQUETTE, KENNETH P 311 FITZWILLIAM RD 49618 110107 159725 DURAND, KENNETH M DURAND, MICHELLE C 120 UNION ST 24466 78688 130344 DURAND, KENNETH M DURAND, MICHELLE C 1516 FIZWILLIAM RD 88061 180344 DURAND, KENNETH M DURAND, MICHELLE C 1516 FIZWILLIAM RD 24466 78888 103344 <	DUNN, ROBERT W	DUNN, SALLY B	251 GILSON RD	112986	155791	268777
DURTON, MONIQUE L 282 SQUANTUM RD 44429 101085 149514 DUPONT, JEFFREY A DUPONT, MARIL'NJ 19 SHERWODD IN 82764 18931 272145 DUPONT, JEFFREY A WISELL, MICHELE C 70 FOREST PARK 0 35155 35155 DUPUS, BRIAN S DUPUS, LISA M 191NGALLS RD 7033 17872 249057 DUPUS, BRIAN S DUPUS, LEAH A SAWTELLE RD 42300 0 42300 DUPUS, KEITH A DUPUS, LEAH A SAWTELLE RD 2269 0 2269 DUPUS, KEITH A DUPUS, LEAH A SAWTELLE RD 49618 110107 19752 DURUE, KEITH A DUPUS, LEAH A SAWTELLE RD 49618 110107 19752 DURUE, KEITH A DUQUETTE, KENNETH P 311 FITZWILLIAM RD 49618 110107 19752 DURAECJACOBS INC	DUNNING JR, LLOYD		LEHTINEN RD	3953	0	3953
DUPONT, DENNIS A DUPONT, MAILYN J 19 SHERWOOD LN 82764 198381 2272145 DUPONT, JEFREY A WISELL, MICHELE C 70 FOREST PARK 6.009 13565 15967 DUPUS, KASSANDRA E 744 GILMORE POND RD 65009 125663 19072 DUPUIS, BRIAN S DUPUIS, LISA M 194 INGALLS RD 70333 178724 249057 DUPUIS, KEITH A DUPUIS, LEAH A SAWTELLE RD 42300 0 42300 DUPUIS, KEITH A DUPUIS, LEAH A SAWTELLE RD 22524 313879 DUQUETTE, MARY K DUQUETTE, KENNETH M 110 FUTZVILLIAM RD 49618 110107 159374 DURAND, KENNETH M DUQUETTE, KENNETH P 315 FITZVILLIAM RD 228233 4578 23211 DURAND, KENNETH M DUQUETTE, KENNETH P 315KE RD 69818 103344 DURAND, KECADOS INC THORNDIKE POND RD 228233 4578 232416 DURNAN, JAYMIE JUTSAC, DAVID A 4100EN ST 39576 97826 137402 DUSENBERRY TRUST, JAMES S DUSENBERRY TRU	DUNNING JR, LLOYD		141 LEHTINEN RD	50343	61417	111760
DUPONT, JEFFREY A WISELL, MICHELE C 74 GILMORE POND RD 0 3155 3155 DUPUIS, BRIAN S DUPUIS, LISA M 744 GILMORE POND RD 65009 12663 190072 DUPUIS, BRIAN S 40 WEBSTER ST 52156 75641 127797 DUPUIS, LEAH A SAWTELLE RD 42300 0 42300 DUPUIS, KEITH A DUPUIS, LEAH A SAWTELLE RD 2269 0 2269 DUQUETE, KANS K DUPUIS, LEAH A SAWTELLE RD 42436 78888 103347 DUQUETE, KANY K DUQUETE, KENNETH P 311 FITZVILLIAM RD 4961 110107 159725 DURAND, KENNETH M DURAND, MICHELLE C 12 UNION ST 24456 78888 103344 DURKE/JACOBS INC THORNDIKE POND RD 98369 88081 186450 DURANA, JAYMIE SISKE RD 103258 89661 255619 DURANA, JAYMIE 3158KE RD 129842 35519 DUVALS, CAROL A DUTRISAC, DAVID A 4 LINDEN ST 39576 97826 173839	DUNTON, MONIQUE L		282 SQUANTUM RD	48429	101085	149514
DUPRE, KASSANDRA E 744 GILMORE POND RD 65009 125683 190672 DUPUIS, BRIAN S DUPUIS, LISA M 194 INGALLS RD 70333 178724 249057 DUPUIS, BRIAN S DUPUIS, LEAH A SAWTELLE RD 42300 0 42300 DUPUIS, KEITH A DUPUIS, LEAH A SAWTELLE RD 4230 0 42300 DUPUIS, KEITH A DUPUIS, LEAH A SAWTELLE RD 4235 252644 313879 DUQUETTE, MARY K DUQUETTE, KENNETH P 311 FITZWILLIAM RD 49618 110107 159725 DURAND, KENNETH M DURAND, MICHELE C 12 UNION ST 24456 78888 103344 DURKEE/JACOBS INC THORNDIKE POND RD 28233 4578 232811 DURAND, JAYMIE JSFISK E RD 62981 186450 219890 DUSENBERRY TRUST, JAMES S DUSENBERRY TRUST, MARGARET T 550 GILMORE POND RD 225267 129842 35109 DUVAL SCOOP MH PARK DUSENBERRY TRUST, JAMES S DUSENBERRY TRUST, MARGARET T 550 GILMORE POND RD 252561 73339	DUPONT, DENNIS A	DUPONT, MARILYN J	19 SHERWOOD LN	82764	189381	272145
DUPUIS, BRIAN S DUPUIS, LISA M 194 INGALLS RD 70333 178724 249057 DUPUIS, BRIAN S 40 WEBSTER ST 52156 75641 127797 DUPUIS, KETH A DUPUIS, LEAH A SAWTELLE RD 42300 0 2269 DUPUIS, KETH A DUPUIS, LEAH A SAWTELLE RD 2269 0 2269 DUQUETTE, MARY K DUQUETTE, KENNETH P 311 FITZWILLIAM RD 49618 110107 159725 DURKEZ/ACOBS INC 12 UNION ST 24456 78888 103344 DURKEZ/ACOBS INC 402 THORNDIKE POND RD 288369 88081 186450 DURANA, JAYMIE 4715KE RD 130258 89661 219919 DUSENBERRY TRUST, JAMES S DUSENBERRY TRUST, MARGARET T 550 GILMORE POND RD 225267 129842 355109 DUTRISAC, CAROL A DUTRISAC, DAVID A 41 INSER ST 39576 137426 357402 DUVAL SCOOP MH PARK UVAL, STEPHANIE A 550 GILMORE POND RD 225267 129842 355109 DUVALS COOP MH PARK DUVAL, STEPHANIE A	DUPONT, JEFFREY A	WISELL, MICHELE C	70 FOREST PARK	0	35155	35155
DUPUIS, BRIAN S 40 WEBSTER ST 52156 75641 127797 DUPUIS, KEITH A DUPUIS, LEAH A SAWTELLE RD 42300 0 42300 DUPUIS, KEITH A DUPUIS, LEAH A SAWTELLE RD 2269 0 2269 DUPUIS, KEITH A DUPUIS, LEAH A 35 SAWTELLE RD 61235 252644 313879 DUQUETTE, MARY K DUQUETTE, KENNETH P 311 FITZWILLIAM RD 49618 110107 75725 DURAND, KENNETH M DURAND, MICHELLE C 12 UNION ST 24656 78888 103344 DURKEE/JACOBS INC THORNDIKE POND RD 228233 4578 232811 DURNAN, JAYMIE FISKE RD 62981 189499 252460 DURNAN, JAYMIE FISKE RD 130258 89661 219919 DUSENBERRY TRUST, JAMES S DUSENBERRY TRUST, MARGARET T 550 GILMORE POND RD 225267 129842 355109 DUTRISAC, CAROL A DUTRISAC, DAVID A 4 LINDEN ST 39576 97826 137402 DUVAL SCOP MH PARK DUVAL, STEPHANIE A 54 WEBSTER S	DUPRE, KASSANDRA E		744 GILMORE POND RD	65009	125663	190672
DUPUIS, KEITH A DUPUIS, LEAH A SAWTELLE RD 42300 0 42300 DUPUIS, KEITH A DUPUIS, LEAH A SAWTELLE RD 2268 0 2269 DUPUIS, KEITH A DUPUIS, LEAH A SSAWTELLE RD 61235 252644 31379 DUQUETTE, MARY K DUQUETTE, KENNETH P 311 FITZWILLIAM RD 49618 110107 159725 DURAND, KENNETH M DUQUETTE, KENNETH P 311 FITZWILLIAM RD 22823 4578 232811 DURKEE/JACOBS INC THORNDIKE POND RD 22823 4578 232811 DURKEE/JACOBS INC 402 THORNDIKE POND RD 28369 88081 186450 DURNAN, JAYMIE 402 THORNDIKE POND RD 225267 129842 355109 DURNAN, JAYMIE DUSENBERRY TRUST, MARGARET T 550 GILMORE POND RD 225267 129842 355109 DUTRISAC, CAROL A DUTRISAC, DAVID A 4 LINDEN ST 39576 97826 137402 DUVAL, REV TRUST, JAMES S DUVAL, STEPHANIE A 54 WEBSTER ST 39913 108838 148751 DUVAL, KEV RTRU	DUPUIS, BRIAN S	DUPUIS, LISA M	194 INGALLS RD	70333	178724	249057
DUPUIS, KEITH A DUPUIS, LEAH A SAWTELLE RD 2269 0 2269 DUPUIS, KEITH A DUPUIS, LEAH A 35 SAWTELLE RD 61235 5252644 31379 DUQUETE, MARY K DUQUETTE, KENNETH P 311 FITZWILLIAM RD 49618 11017 159725 DURAND, KENNETH M DURAND, MICHELLE C 12 UNION ST 24456 78888 103344 DURKEE/JACOBS INC THORNDIKE POND RD 28233 4578 232811 DURKEE/JACOBS INC SFISKE RD 62981 189499 252480 DURNAN, JAYMIE 3 FISKE RD 62981 189499 252480 DUSENBERRY TRUST, JAMES S DUSENBERRY TRUST, MARGARET T 550 GILMORE POND RD 225267 129842 355109 DUTRISAC, CAROL A DUTRISAC, DAVID A 4 LINDEN ST 39576 97826 137402 DUVAL REV TRUST, JACQUELINE L DUVAL, STEPHANIE A 54 WEBSTER ST 39913 108838 148751 DUVAL, STEVEN A BALDWIN RD 18678 55261 73339 DUVAL, LEN M DUVAL, STEPHANIE A	DUPUIS, BRIAN S		40 WEBSTER ST	52156	75641	127797
DUPUIS, KEITH A DUPUIS, LEAH A 35 SAWTELLE RD 61235 252644 313879 DUQUETTE, MARY K DUQUETTE, KENNETH P 311 FITZWILLIAM RD 49618 110107 159725 DURAND, KENNETH M DURAND, MICHELLE C 12 UNION ST 24456 78888 103344 DURKEE/JACOBS INC THORNDIKE POND RD 28233 4578 232811 DURNAN, JAYMIE 3 FISKE RD 98369 88061 186450 DURNAN, JAYMIE 3 FISKE RD 130258 89661 219919 DUSENBERRY TRUST, JAMES S DUSENBERRY TRUST, MARGARET T 550 GILMORE POND RD 225267 129842 355109 DUTRISAC, CAROL A DUTRISAC, DAVID A 4 LINDEN ST 39576 97826 137402 DUVAL, REV TRUST, JACQUELINE L DUVAL, STEPHANIE A 24 GOODNOW ST 18578 55261 73839 DUVAL, SCOOP MH PARK DUVAL, STEPHANIE A 54 WEBSTER ST 39913 108838 148751 DUVAL, LEANNE M DUVAL, IRENE M 58 RIVER ST 60109 85132 145241 DUVAL,	DUPUIS, KEITH A	DUPUIS, LEAH A	SAWTELLE RD	42300	0	42300
DUPUIS, KEITH A DUPUIS, LEAH A 35 SAWTELLE RD 61235 252644 313879 DUQUETTE, MARY K DUQUETTE, KENNETH P 311 FITZWILLIAM RD 49618 110107 159725 DURAND, KENNETH M DURAND, MICHELLE C 12 UNION ST 24656 78888 103344 DURKEE/JACOBS INC THORNDIKE POND RD 228233 4578 232811 DURNAN, JAYMIE 3 FISKE RD 98369 88081 186450 DURNAN, JAYMIE 3 FISKE RD 130258 89661 219919 DUSENBERRY TRUST, JAMES S DUSENBERRY TRUST, MARGARET T 550 GILMORE POND RD 225267 129842 355109 DUTRISAC, CAROL A DUTRISAC, DAVID A 4 LINDEN ST 39576 97826 137402 DUVAL SCOOP MH PARK DUVAL, STEPHANIE A 54 WEBSTER ST 39913 108838 148751 DUVAL, EVIN ST DUVAL, IRENE M 58 RIVER ST 39913 108838 148751 DUVAL, STEPHANIE A 58 RIVER ST 01019 85132 145241 DUVAL, JEANNE M 9 ELLISON ST	DUPUIS, KEITH A	DUPUIS, LEAH A	SAWTELLE RD	2269	0	2269
DURAND, KENNETH M DURAND, MICHELLE C 12 UNION ST 24456 78888 103344 DURKEE/JACOBS INC THORNDIKE POND RD 228233 4578 232811 DURKEE/JACOBS INC 402 THORNDIKE POND RD 28839 88081 186450 DURNAN, JAYMIE 51 SIKE RD 62981 189499 252480 DURNAN, JAYMIE 130258 89661 219919 DUSENBERRY TRUST, JAMES S DUSENBERRY TRUST, MARGARET T 550 GILMORE POND RD 225267 129442 355109 DUTRISAC, CAROL A DUSENBERRY TRUST, MARGARET T 550 GILMORE POND RD 29576 137402 DUVAL REV TRUST, JACQUELINE L DUTRISAC, DAVID A 4 LINDEN ST 39576 137826 137402 DUVAL, SCOOP MH PARK DUVAL, STEPHANIE A 4 GODDNOW ST 18578 55261 73839 DUVAL, SCOOP MH PARK BALDWIN RD 188098 7020 195118 DUVAL, EDWARD T DUVAL, IRENE M 58 RIVER ST 39913 108838 146751 DUVAL, MELVIN DUVAL, IRENE M 58 RIVER ST 60109	DUPUIS, KEITH A	DUPUIS, LEAH A	35 SAWTELLE RD	61235	252644	313879
DURAND, KENNETH M DURAND, MICHELLE C 12 UNION ST 24456 78888 103344 DURKEE/JACOBS INC THORNDIKE POND RD 228233 4578 232811 DURKEE/JACOBS INC 402 THORNDIKE POND RD 28839 88081 186450 DURNAN, JAYMIE 51 SIKE RD 62981 189499 252480 DURNAN, JAYMIE 130258 89661 219919 DUSENBERRY TRUST, JAMES S DUSENBERRY TRUST, MARGARET T 550 GILMORE POND RD 225267 129442 355109 DUTRISAC, CAROL A DUSENBERRY TRUST, MARGARET T 550 GILMORE POND RD 29576 137402 DUVAL REV TRUST, JACQUELINE L DUTRISAC, DAVID A 4 LINDEN ST 39576 137826 137402 DUVAL, SCOOP MH PARK DUVAL, STEPHANIE A 4 GODDNOW ST 18578 55261 73839 DUVAL, SCOOP MH PARK BALDWIN RD 188098 7020 195118 DUVAL, EDWARD T DUVAL, IRENE M 58 RIVER ST 39913 108838 146751 DUVAL, MELVIN DUVAL, IRENE M 58 RIVER ST 60109			311 FITZWILLIAM RD			
DURKEE/JACOBS INC THORNDIKE POND RD 228233 4578 232811 DURKEE/JACOBS INC 402 THORNDIKE POND RD 98369 88081 186450 DURNAN, JAYMIE 3 FISKE RD 62981 189499 252480 DURNAN, JAYMIE 130258 89661 219919 DURNAN, JAYMIE 130258 89661 219919 DURNAN, JAYMIE 4 FISKE RD 32527 129842 355109 DUTRISAC, CAROL A DUTRISAC, DAVID A 4 LINDEN ST 39576 97826 137402 DUVAL REV TRUST, JACQUELINE L 24 GOODNOW ST 18578 55261 73839 DUVAL, SCOOP MH PARK BALDWIN RD 188098 7020 195118 DUVAL, EDWARD T DUVAL, STEPHANIE A 54 WEBSTER ST 39913 108838 148751 DUVAL, MELVIN DUVAL, IRENE M 58 RIVER ST 60109 85132 145241 DUVAL, STEVEN A 24 CROSS ST 40440 114312 154752 DUVAL, MELVIN DUVAL, IRENE M 58 RIVER ST 60109 85132						
DURKEE/JACOBS INC 402 THORNDIKE POND RD 98369 88081 186450 DURNAN, JAYMIE 3 FISKE RD 62981 189499 252480 DURNAN, JAYMIE 4 FISKE RD 130258 89661 219919 DUSENBERRY TRUST, JAMES S DUSENBERRY TRUST, MARGARET T 550 GILMORE POND RD 225267 129842 355109 DUTRISAC, CAROL A DUTRISAC, DAVID A 4 LINDEN ST 39576 97826 137402 DUVAL REV TRUST, JACQUELINE L 24 GOODNOW ST 18578 55261 73839 DUVAL'S COOP MH PARK BALDWIN RD 18678 55261 73839 DUVAL, SCOP MH PARK 9 ELLISON ST 39913 108838 148751 DUVAL, JEANNE M 9 ELLISON ST 41891 185936 227827 DUVAL, MELVIN DUVAL, IRENE M 58 RIVER ST 60109 85132 145241 DUVAL, STEVEN A 24 CROSS ST 40440 114312 154752 DUVAL, WILLARD L DUVAL, JEANNE H 25 ROWLEY CIR 60109 85132 145475 DUVAL, WILLARD L DUVAL, JEANNE H 25 ROWLEY CIR 56032 121154		- ,				
DURNAN, JAYMIE 3 FISKE RD 62981 189499 252480 DURNAN, JAYMIE 4 FISKE RD 130258 89661 219919 DUSENBERRY TRUST, JAMES S DUSENBERRY TRUST, MARGARET T 550 GILMORE POND RD 225267 129842 335109 DUTRISAC, CAROL A DUTRISAC, DAVID A 4 LINDEN ST 39576 97826 137402 DUVAL REV TRUST, JACQUELINE L 24 GOODNOW ST 18578 55261 73839 DUVAL S COOP MH PARK BALDWIN RD 188098 7020 19518 DUVAL, EDWARD T DUVAL, STEPHANIE A 54 WEBSTER ST 39913 108838 148751 DUVAL, JEANNE M 9 ELLISON ST 41891 185936 227827 DUVAL, MELVIN DUVAL, IRENE M 58 RIVER ST 39913 108838 148751 DUVAL, STEVEN A 24 CROSS ST 40440 114312 154752 DUVAL, WILLARD L DUVAL, JEANNE H 26 CONLEY CIR 60109 85132 154752 DUVAL, WILLARD L DUVAL, JEANNE H 26 ROWLEY CIR 6013 12154 17677 DYSART, EDWARD M DYSART, PATRICIA A 8 FORES						
DURNAN, JAYMIE 4 FISKE RD 130258 89661 219919 DUSENBERRY TRUST, JAMES S DUSENBERRY TRUST, MARGARET T 550 GILMORE POND RD 225267 129842 355109 DUTRISAC, CAROL A DUTRISAC, DAVID A 4 LINDEN ST 39576 97826 137402 DUVAL REV TRUST, JACQUELINE L 24 GOODNOW ST 18578 55261 73839 DUVAL'S COOP MH PARK BALDWIN RD 188098 7020 195118 DUVAL, EDWARD T DUVAL, STEPHANIE A 54 WEBSTER ST 39913 108838 148751 DUVAL, ELVIN DUVAL, IRENE M 58 RIVER ST 39913 108838 148752 DUVAL, STEVEN A 9 ELLISON ST 41891 185936 227827 DUVAL, STEVEN A 58 RIVER ST 60109 85132 145241 DUVAL, STEVEN A 24 CROSS ST 40440 114312 154752 DUVAL, WILLARD L DUVAL, JEANNE H 25 ROWLEY CIR 56923 121154 178077 DYSART, EDWARD M DYSART, PATRICIA A 8 FOREST PARK 0 28679						
DUSENBERRY TRUST, JAMES SDUSENBERRY TRUST, MARGARET T550 GILMORE POND RD225267129842355109DUTRISAC, CAROL ADUTRISAC, DAVID A4 LINDEN ST3957697826137402DUVAL REV TRUST, JACQUELINE L24 GOODNOW ST185785526173839DUVAL'S COOP MH PARKBALDWIN RD1880987020195118DUVAL, STEPHANIE A54 WEBSTER ST39913108838148751DUVAL, JEANNE M9 ELLISON ST41891185936227827DUVAL, STEPHANIE A58 RIVER ST6010985132145241DUVAL, STEVEN A25 ROWLEY CIR6010985132145752DUVAL, WILLARD LDUVAL, JEANNE H25 ROWLEY CIR56923121154178077DYSART, EDWARD MDYSART, PATRICIA A8 FOREST PARK02867928679EARLEY, ADELL F30 COBURN WAY0153258153258						
DUTRISAC, CAROL A DUTRISAC, DAVID A 4 LINDEN ST 39576 97826 137402 DUVAL REV TRUST, JACQUELINE L 24 GOODNOW ST 18578 55261 73839 DUVAL REV TRUST, JACQUELINE L 24 GOODNOW ST 18578 55261 73839 DUVAL'S COOP MH PARK BALDWIN RD 188098 7020 195118 DUVAL, EDWARD T DUVAL, STEPHANIE A 54 WEBSTER ST 39913 108838 148751 DUVAL, JEANNE M 9 ELLISON ST 41891 185936 227827 DUVAL, STEVEN A 58 RIVER ST 60109 85132 145241 DUVAL, STEVEN A 24 CROSS ST 40440 114312 154752 DUVAL, WILLARD L DUVAL, JEANNE H 25 ROWLEY CIR 60623 121154 178077 DYSART, EDWARD M DYSART, PATRICIA A 8 FOREST PARK 0 28679 28679 EARLEY, ADELL F 30 COBURN WAY 0 153258 153258 153258		DUSENBERRY TRUST MARGARET T				
DUVAL REV TRUST, JACQUELINE L 24 GOODNOW ST 18578 55261 73839 DUVAL'S COOP MH PARK BALDWIN RD 188098 7020 195118 DUVAL, EDWARD T DUVAL, STEPHANIE A 54 WEBSTER ST 39913 108838 148751 DUVAL, JEANNE M 9 ELLISON ST 41891 185936 227827 DUVAL, MELVIN DUVAL, IRENE M 58 RIVER ST 60109 85132 145241 DUVAL, STEVEN A 24 CROSS ST 40440 114312 154752 DUVAL, WILLARD L DUVAL, JEANNE H 25 ROWLEY CIR 56923 121154 178077 DYSART, EDWARD M DYSART, PATRICIA A 8 FOREST PARK 0 28679 28679 EARLEY, ADELL F 30 COBURN WAY 0 153258 153258 153258						
DUVAL'S COOP MH PARK BALDWIN RD 188098 7020 195118 DUVAL, EDWARD T DUVAL, STEPHANIE A 54 WEBSTER ST 39913 108838 148751 DUVAL, EDWARD T DUVAL, STEPHANIE A 9 ELLISON ST 41891 185936 227827 DUVAL, MELVIN DUVAL, IRENE M 58 RIVER ST 60109 85132 145241 DUVAL, STEVEN A 24 CROSS ST 40440 114312 154752 DUVAL, WILLARD L DUVAL, JEANNE H 25 ROWLEY CIR 600 28679 28679 DYSART, EDWARD M DYSART, PATRICIA A 8 FOREST PARK 0 28679 28679 EARLEY, ADELL F 30 COBURN WAY 0 153258 153258		Bo man, Brand I				
DUVAL, EDWARD T DUVAL, STEPHANIE A 54 WEBSTER ST 39913 108838 148751 DUVAL, JEANNE M 9 ELLISON ST 41891 185936 227827 DUVAL, MELVIN DUVAL, IRENE M 58 RIVER ST 60109 85132 145241 DUVAL, STEVEN A 24 CROSS ST 40440 114312 154752 DUVAL, WILLARD L DUVAL, JEANNE H 25 ROWLEY CIR 6023 121154 178077 DYSART, EDWARD M DYSART, PATRICIA A 8 FOREST PARK 0 28679 28679 EARLEY, ADELL F 30 COBURN WAY 0 153258 153258 153258						
DUVAL, JEANNE M 9 ELLISON ST 41891 185936 227827 DUVAL, MELVIN DUVAL, IRENE M 58 RIVER ST 60109 85132 145241 DUVAL, STEVEN A 24 CROSS ST 40440 114312 154752 DUVAL, WILLARD L DUVAL, JEANNE H 25 ROWLEY CIR 56923 121154 178077 DYSART, EDWARD M DYSART, PATRICIA A 8 FOREST PARK 0 28679 28679 EARLEY, ADELL F 30 COBURN WAY 0 153258 153258		DUVAL STEPHANIE A				
DUVAL, MELVIN DUVAL, IRENE M 58 RIVER ST 60109 85132 14524 DUVAL, STEVEN A 24 CROSS ST 4040 114312 154752 DUVAL, WILLARD L DUVAL, JEANNE H 25 ROWLEY CIR 56923 121154 178077 DYSART, EDWARD M DYSART, PATRICIA A 8 FOREST PARK 0 28679 28679 EARLEY, ADELL F 30 COBURN WAY 0 153258 153258						
DUVAL, STEVEN A 24 CROSS ST 40440 114312 154752 DUVAL, WILLARD L DUVAL, JEANNE H 25 ROWLEY CIR 56923 121154 178077 DYSART, EDWARD M DYSART, PATRICIA A 8 FOREST PARK 0 28679 28679 EARLEY, ADELL F 30 COBURN WAY 0 153258 153258						
DUVAL, WILLARD L DUVAL, JEANNE H 25 ROWLEY CIR 56923 121154 178077 DYSART, EDWARD M DYSART, PATRICIA A 8 FOREST PARK 0 28679 28679 EARLEY, ADELL F 30 COBURN WAY 0 153258 153258		DUVAL, IRENE IVI				
DYSART, EDWARD M DYSART, PATRICIA A 8 FOREST PARK 0 28679 28679 EARLEY, ADELL F 30 COBURN WAY 0 153258 153258						
EARLEY, ADELL F 30 COBURN WAY 0 153258 153258						
		DI SART, PATRICIA A				
EARP, DRIAN I 5 DIUNNE 51 39246 58330 9/5/6	,					
	EARF, DRIAN I		3 DIOININE 31	39246	58330	9/5/6

	entory - Year 2008				
Owner's Name	Co_grantee's Name	Location	Total Assessed Land Value	Total Assessed Improvements	Total Assessed Parcel Value
EAST JAFFREY REALTY TRUST	% BANKER REAL ESTATE	2 MAIN ST	73423	310366	383789
EASTERN QUAD LLC		PLANTATION DR	506451	0.0000	506451
EASTMILL DEVELOPMENT LLC		8 MAIN ST	179181	326043	505224
EASTMILL DEVELOPMENT LLC		15 PETERBOROUGH ST	7144	4182	11326
EASTON, ROBERT J	EASTON, PAMELA L	263 GILSON RD	110785	290297	401082
EATON, DEBORAH A	% D CHARLONNE	351 NORTH ST	58044	126868	184912
EAVES, HOWARD B	EAVES, JEAN L	MILLIKEN RD REAR	2388	0	2388
EAVES, HOWARD B	EAVES, JEAN L	NORTH ST (REAR)	188	0	188
EAVES, HOWARD B		· · · · ·	7034	0	7034
	EAVES, JEAN L EAVES, JEAN L	TOWN FARM RD 9 TOWN FARM RD		167488	
EAVES, HOWARD B	EAVES, JEAN E	3 BURRINGTON ST	61560 48102		229048 179395
EAVES, NATHANIEL S					
EAVES, PATRICIA S	MARTIN, BRIAN A	426 NORTH ST NORTH ST	77033	135212	212245
EAVES, RAY D	EDGGODNI GADOL ANNI		68533	0	68533
EDSCORN, CHRISTOPHER M	EDSCORN, CAROL ANN	15 CARRIAGE HILL DR	57090	115806	172896
EDWARDS REV TRUST, BRUCE R		23 RIVER ST	57938	140340	198278
EDWARDS, THELMA M		3 JENNIFER LN	58025	140007	198032
EGAN, JOHN M	EGAN, LEANNE	53 FOREST PARK	0		29126
EICHERT, PETER J	EICHERT, ROBIN C	306 HADLEY RD	49985	111935	161920
EICHORN, FREDERICK F	EICHORN, KATHLEEN E	19 TYLER HILL RD	58265	119635	177900
EK, CHANTHY R		164 NUTTING RD	49114	114768	163882
ELEFTHERIOU, GEORGE W	ELEFTHERIOU, BRENDA L	3 MEMORY LN	43830	54135	97965
ELEVEN TRUST	PATRICK KEATING TRUSTEE	11 CHARLONNE ST	47879	142569	190448
ELLIA, MATTHEW J	ELLIA, ALLISON D	153 DEAN FARM RD	70243	129175	199418
ELLIOTT ET AL, DAVID V	ELLIOTT, WENDY E	43 MONADNOCK VIEW DR	78373	173884	252257
ELLIOTT, GERALD G	ELLIOTT, DEBORAH A	232 NORTH ST	55617	127906	183523
ELLIOTT, LONN J	LEBRITTON, MEGAN L	43 WEBSTER ST	45999	110752	156751
ELLIS ET AL, DENNIS M	ELLIS, BETTY L	AMOS FORTUNE RD	72822	0	72822
ELLIS ET AL, DENNIS M	ELLIS, BETTY L	100 AMOS FORTUNE RD	0	21963	21963
ELLIS, BRUCE K	ELLIS, BRENDA J	10 HARLING ST	57935	116284	174219
ELLIS, DENNIS M	ELLIS, BETTY L	92 AMOS FORTUNE RD	0	14837	14837
ELLIS, MARILYN F		26 EASTWOOD DR	56096	153739	209835
ELLSTON JR, CLIFFORD	ELLSTON, JEAN F	493 MOUNTAIN RD	70132	125381	195513
EMBERLEY, RICHARD H	EMBERLEY, SARAH E	112 CRESTVIEW DR	61611	154069	215680
EMERSON, MARY HOPE		693 MOUNTAIN RD	88502	175887	264389
ENOS, CHARLES	ENOS, PHYLLIS	61 FOREST PARK	0	28165	28165
EPPS, DANIEL P		82 FOREST PARK	0	30561	30561
EPSTEIN, BEATRICE		558 DUBLIN RD	434845	68245	503090
EQUITY TRUST CO CUSTODIAN FBO M MORGAN		35 TURNPIKE RD	41260	202916	244176
ERAMO, DONNA M	ERAMO, PASQUALE	417 GILMORE POND RD	86707	213519	300226
ERLING, MARIA E	SPANGLER JR ET AL, JOHN R	343 WOODBOUND RD	54945	80999	135944
ESTY, WAYNE M	ESTY, LAURA J	58 TOWN FARM RD	60984	181965	242949
ETAK PROPERTIES LLC		22 NORTH ST	74750	512066	586816
ETAK PROPERTIES LLC		24 NORTH ST	29028	6143	35171
EVANS REVOCABLE TRUST, DOUGLAS AND LORI		130 SHERWOOD LN	80216	198166	278382
FAHEY, ROY D		635 GILMORE POND RD	59877	12151	72028
FAIRBANKS, FRED H	FAIRBANKS, PRISCILLA A	45 GREAT RD	71242	142665	213907
FAIRBANKS, FRED H	FAIRBANKS, PRISCILLA A	INGALLS RD	3540	0	3540
FARMER, CHARLES V	FARMER, PATRICIA J	4 FELCH LANE	49161	145419	194580
FARRELL, ROBERT L	FARRELL, JOAN M	159 SQUANTUM RD	77374	184104	261478
FARRIS, SCOTT D	FARRIS, JANE S	737 NORTH ST	70723	193325	264048
FAVREAU, PETER T	FAVREAU, TIMOTHY J	BRIGHAM RD REAR	4869	0	4869
FAZIO, ELIZABETH A		25 CHARLONNE ST #8	4009	-	142299
FEELEY JR, HUGH	FEELEY. PATRICIA	GIBBS RD	70054	142299	70054
FEILE, ROBERT K	FEILE, BARBARA	MOUNTAIN RD	70034	0	70034
FELLOWS, RUSSELL M		282 GILSON RD	321946		420992
FELLOWS, RUSSELL M FELTMAN FAM TRST, RICHARD C	% JERULA G PAQUETTE	62 STRATTON RD	47791		420992 65561
FERNALD, RICHARD T	% JERULA G PAQUETTE FERNALD. MELISSA	4 MARK ST	42120	17770	
FERNALD, RICHARD T	FERINALD, WELIOOA	5 MARK ST		185490	227610
LINALD, RIGHARD I		J WIARK ST	40838	31677	72515

				Total Assessed	
Owner's Name	Co_grantee's Name	Location	Land Value	Improvements	Parcel Value
FERRARO, MARIA L		80 NUTTING RD	48482	98777	147259
FERRELL, PATRICIA M		8 CARRIAGE HILL DR	57090	101882	158972
FERRELL, PAUL C	FERRELL, KRISTIN A	82 STRATTON RD	46528	96500	143028
FIELD, JOHN D	, -	29 HATHORN RD	60213	126068	186281
FIELD, JOHN O		38 MONADNOCK VIEW DR	107391	171378	278769
FIFE TRUST	KENNETH M KROLL ET AL TRUSTEES	477 MOUNTAIN RD	152876	249859	402735
FILZ, ANITA J		48 NUTTING RD	48950	92305	141255
FINLEY LIVING TRUST, DONALD AND SEGRID		45 HOWARD HILL RD	48444	69225	117669
FIRST CHURCH IN JAFFREY		14 LABAN AINSWORTH WAY	66490	619670	686160
FISCHER-VAN HOUTE, INGRID	ROTTINGHUIS, FREDERIQUE C	236 SQUANTUM RD	102171	135749	237920
FISH, LILLIAN M	,	12 PARENT ST	47628	128009	175637
FISH, TIMOTHY C	FISH, SHARI A	63 GIBBS RD	57471	279045	336516
FLAVIN, JOYCE L		88 FITCH RD	82659	252038	334697
FLETCHER, CHARLES G	FLETCHER, SUSAN H	91 HEATH RD	69606	185346	254952
FLETCHER, KEVIN D	FLETCHER, TRISHA M	75 CRESTVIEW DR	63866	183304	247170
FLEWELLING, PETER A	,	59 SQUANTUM RD	49985	125884	175869
FLOWERS, RANDALL L		171 NUTTING RD	50570	133708	184278
FLYNN, MARY JO		83 FOREST PARK	0	35744	35744
FOLEY, CRAIG A	SPIERS, SARAH J	29 MCCOY RD	74658	187889	262547
FOLEY, CYNTHIA G		723 NORTH ST	61690	383768	445458
FONTAINE, JUDITH A		24 LEHTINEN RD	61332	96635	157967
FONTAINE, SCOTT M	FONTAINE, MORISA JO	1 EMERY RD	53319	63146	116465
FORCIER JR, JOSEPH F		31 PEACE DR	82952	94014	176966
FORCIER, VALERIE A		8 BLAKE ST	31720	125801	157521
FORD, HELEN	% NED WATTS	711 GILMORE POND RD	104481	6569	111050
FOREST PARK TENANTS ASSOC COOP	% HODGES DEVELOPMENT CORPORATION	FOREST PARK	2921675	3665	2925340
FOREST PARK TENANTS ASSOC COOP	% HODGES DEVELOP CORP.	34 FOREST PARK	0	23666	23666
FOREST RAMP ASSOCIATION INC	%ROBERT CHAMBERLAIN	THORNDIKE POND RD	21788	0	21788
FOREST RAMP ASSOCIATION INC	%ROBERT CHAMBERLAIN	THORNDIKE POND RD	80387	1068	81455
FORGRAVE, BENJAMIN P	FORGRAVE, KATRINA M	9 RUE DESCHENES	84888	56077	140965
FORREST, WILLIAM R	WALUCK, CATHERINE M	38 BALDWIN RD	51750	72231	123981
FORRY, DAVID L	FORRY, KATHRYN C	476 SQUANTUM RD	58249	153560	211809
FORSTROM JR, RONALD E		28 ERIN LN	49880	126257	176137
FORTIN, WILFRID L		CRESTVIEW DR	101780	0	101780
FOSTER, JOANN M	% MR. DAVID RATHBURN	551 THORNDIKE POND RD	111486	372932	484418
FOUGERE HOMES LLC	/ MIR. DAVID RATTIBURN	366 SQUANTUM RD	49423	98348	147771
FOUGERE, DANIEL J		50 WEBSTER ST	49423 51887	109563	161450
FRANK REVOC TRUST, JONATHAN H	% JONATHAN H FRANK	38 STRATTON RD	52220	270771	322991
			57882	111265	
FRANKLIN, DANIEL W	FRANKLIN, SHOKO S	24 PARK VIEW LN 277 HADLEY RD	61399	110266	169147 171665
FRANZEN-LANGA, ROBERT	FRANZEN-LANGA, EMILY M	9 CARRIAGE HILL DR	57030	10200	166960
FREEMAN JR, CALVIN R	FREEMAN, TRACEY A				
FREEMAN, WANDA L	% FULLSON SADAULE	9 NELSON CIR	56777	117897	174674
	% ELLISON, SARAH F	564 GILMORE POND RD	232996	144773	377769
FRENCH, JEFFREY D		58 HOWARD HILL RD	48890	95298	144188
FRITZ PERSONAL RESIDENCE TRUST AGREEMENT	% WILLIAM F FRITZ	96 GILSON RD	316799	147866	464665
FRIZELL, KENNETH N	FRIZELL, GALE M	INGALLS RD	4230	0	4230
FRIZELL, KENNETH N	FRIZELL, GALE M	295 INGALLS RD	64233	168973	233206
FROGGERY TRUST		20 BLACKBERRY LN	68920	246492	315412
FRYKLUND, RUSSELL J		INGALLS RD	2439	0	2439
FRYKLUND, RUSSELL J		188 INGALLS RD	70333	122240	192573
FUHS, JARROD T	FUHS, ERIKA M	20 LACY RD	56836	91802	148638
FUKUDA, GLEN N	FUKUDA, DIANE P	337 SQUANTUM RD	72782	108486	181268
FULTON, ALICE G		21 BURRINGTON ST	48482	95333	143815
FURNIVAL, BARRY J	FURNIVAL, ANN MARIE	158 GREAT RD	102834	296521	399355
FURZE, RICHARD C		PARADISE LN	49153	13900	63053
FURZE, RICHARD C		11 PARADISE LN	49702	162949	212651
FYLEX HOUSING ASSOCIATES GAGLIARDI, FREDERICK J	GAGLIARDI. BONNIE F	18 GILMORE POND RD 55 DEAN FARM RD	106339 60984	1005238 182281	1111577 243265

	Property Inve				
Owner's Name	Co_grantee's Name	Location	Total Assessed Land Value	Total Assessed Improvements	Total Assessed Parcel Value
GAGNON, A SPENCER	GAGNON, JESSICA	81 RED GATE RD	67420	214055	281475
GAGNON, LANCE H		65 LACY RD	49823	94037	143860
GALLAGHER, ALEXANDER	PELLETIER, CORREL A	5 SHORT ST	40577	108736	149313
GALLAGHER, TERI L		95 MOUNTAIN RD	48613	63280	111893
GAMACHE, ROBERT D		57 FOREST PARK	40010	27548	27548
GAP MOUNTAIN DEV LLC		HADLEY RD	549	27540	549
GAP MOUNTAIN DEV LLC		PETERBOROUGH ST	548	0	548
		BULLARD RD	61109	0	61109
GAP MOUNTAIN, LAND TRUST AT			8886	0	
GAP MOUNTAIN, LAND TRUST AT		BULLARD RD		0	8886
GAP MOUNTAIN, LAND TRUST AT			61315	0	61315
GAP MOUNTAIN, LAND TRUST AT		BULLARD RD	58154		58154
GAP MOUNTAIN, LAND TRUST AT			66223	0	66223
GARABRANT, MATTHEW R	CHASE, JESSICA L	385 SQUANTUM RD	65126	200133	265259
GARFIELD IRREVOCABLE TRUST, CURT		PROCTOR RD	1668	0	1668
GARFIELD, DONALD C		28 BURRINGTON ST	48178	102512	150690
GARRETSON, CAROLYN D	YOUNG, HARRY L	23-43 JAQUITH	2078	0	2078
GARRETSON, CAROLYN D	YOUNG, HARRY L	46-56 JAQUITH	1178	0	1178
GARRETSON, CAROLYN D	YOUNG, HARRY L	125 JAQUITH RD	57830	129969	187799
GASPAR, JOHN N	STOCKDALE-GASPAR, RITA M	58 PRESCOTT RD	57935	110333	168268
GAUTHIER, ALFRED P	GAUTHIER, CAROL A	7 BROOK ST	40440	79831	120271
GAUTHIER, ERIC	GAUTHIER, SERRA	94 PERRY RD	51583	166271	217854
GAUTHIER, ROSS A	BEAUCHAMP, SHERRY A	82 MOUNTAIN RD	59152	258707	317859
GAUTHIER, ROSS A		68 NUTTING RD	50990	132635	183625
GAUTHIER, STEVEN		119 PETERBOROUGH ST	75105	96169	171274
GAUTHIER, STEVEN R		75 WEBSTER ST	75824	62266	138090
GEHLBACH, STEPHEN H	GEHLBACH, CAROL W	225 GILSON RD	146132	350612	496744
GEIKIE, E DUNCAN	GEIKIE, KAY-SUSAN	443 MOUNTAIN RD	153315	198146	351461
GELORAN, RICHARD A	GELORAN, ELIZABETH J	49 RIVER ST	46609	141509	188118
GENS, MICHAEL L	GENS, SHIRLEY M	13 PINE ST	40577	82640	123217
GENTLE, DANIEL B	GENTLE, BEVERLY M	14 EVERGREEN LN	70741	252075	322816
GENTRY, DANIEL W		6 GROVE ST	39661	57842	97503
GEORGE, MICHAEL STEWART	GEORGE, CATHY HAGSTROM	78 COLMAN RD	74783	169734	244517
GEORGE, MICHAEL STEWART	GEORGE, CATHY HAGSTROM	EVERGREEN LN	4050	0	4050
GERAGHTY, KENNETH G		74 GREAT RD	122764	513935	636699
GERAGHTY, KENNETH G	GERAGHTY, PAULA	74 GREAT RD	10366	0	10366
GERDE, JOANN	GERDE, JAY A	56 FOREST PARK	0	30405	30405
GETTY ET AL, JULIANNA	% JULIO & BERNADETTE MEI	43 SQUANTUM RD	48512	141114	189626
GETTY JR, GORDON A	GETTY, JULIANNA	419 GREAT RD	86968	176955	263923
GIBBONS, HENRY H		21 NORTH ST	45999	136986	182985
GIBBONS, HENRY H		23 NORTH ST	47478	154357	201835
GIBSON, REBECCA KAISER	GIBSON, CHARLES L	55 SHAKER FARM RD SOUTH	65718	183904	249622
GIDDENS, DOROTHY A	,	25 PETERBOROUGH ST	30906	141858	172764
GIFFORD, LAURA M		43 TURNPIKE RD	40577	186286	226863
GILBERT, CHANDLER W		23 PARSONS LN	79308	183778	263086
GILES, CHRISTOPHER S	MACKENZIE, MARCIE L	8 PARENT ST	47478	132191	179669
GILES, RONALD E	GILES, BARBARA S	256 SQUANTUM RD	60688	56313	117001
GILLESPIE, HENRY R	GILLESPIE, DOREEN G	224 DUBLIN RD	80725	153004	233729
GILMAN, RICHARD E	GIELEONIE, DOILEENO	39 FOREST PARK	00725	25899	25899
GILMORE ET AL, CYNTHIA C	CHENEY, RICHARD C	186 GILSON RD	370872	35487	406359
GILMORE REALTY TRUST, B W	% GRANT M WILSON	PEABODY HILL RD	31686	0	31686
GILROY, MARTHA W		78 HARKNESS RD	70567	168373	238940
GILSON, WILLIAM C	GILSON, CAROLYN K	150 NUTTING RD	59000	208404	267404
	GINNA, MARGARET W		59244	8556	67800
	GINNA, MARGARET W	198 PROCTOR RD	69442	112927	182369
GINSBURG, EDWARD M		176 GILSON RD	360733	252220	612953
GIOVETTI, MARY LOU		32 NUTTING RD	48230	76523	124753
GIRAGOSIAN, LINDA K		31 CUTTER HILL RD	103102	227226	330328
GIRARD, KERRY J		27 GOODNOW ST	44670	79581	124251

	rioperty inventory - real 2000		Total Assessed	Total Assessed	I Total Assessed
Owner's Name	Co_grantee's Name	Location	Land Value		Parcel Value
				100000	17170-
GIRBACH, SHEILA		12 LIBBY CT	49397	122330	171727
GIROUARD, NORMAN J		78 STRATTON RD	49220	136148	185368
GIVEN TRUST, MICHAEL A		520 NORTH ST	65323	189113	254436
GIVEN, CYNTHIA L	GIVEN, AYLMER H	62 CRESTVIEW DR	65383	241581	306964
GIVEN, JOHN P		150 MAIN ST	39430	106764	146194
GIVEN, MARY D		73 NORTH ST	48950	103970	152920
GIVEN, STEPHEN		56 CRESTVIEW DR	47202	304979	352181
GLAVEY, ALFRED F	GLAVEY, ESTELLE M	28 OLD KEENE RD	71778	54194	125972
GLIMENAKIS, WILLIAM G		CHRISTIAN CT	7927	0	7927
GLIMENAKIS, WILLIAM G	GLIMENAKIS, JAMES & ANTHONY	28 PETERBOROUGH ST	87720	206915	294635
GLODGETT, THEODORE L	GLODGETT, RENEE M	235 FITZWILLIAM RD	59939	112270	172209
GOLDEN, PATRICIA A	0100011,,111111	54 FOREST PARK	0		28414
GOLDSMITH ET AL, ANN S	% HAMLEN	700-702 MOUNTAIN RD	70611	344280	414891
GOLF COURSE INV OF NH LLC	% WM S GANNON ESQ	DUBLIN RD	83064	011200	83064
GOLF COURSE INV OF NH LLC	% WM. S GANNON ESQ	DUBLIN RD	60209	65216	125425
				05210	145502
GOLF COURSE INV OF NH LLC	% WM. S. GANNON ESQ		145502		
GOLISANO, JAMES A		49 PROSPECT ST	48890	99259	148149
GOOD, EVA E	LAFOND, EDITH M	19 GILMORE POND RD	49097	75756	124853
GOODELL SR, DUANE E		11 FOREST PARK	0		16770
GOODMAN, HAROLD H	GOODMAN, MARIA J	237 GILSON RD	60423	81785	142208
GORDON, LISA M	GORDON, DIANE M	7 SUNNYFIELD DR	48432	74256	122688
GORDON, ROBERT B	GORDON, PAMELA R	GREAT RD	7079	0	7079
GORDON, ROBERT B	GORDON, PAMELA R	153 GREAT RD	54450	128076	182526
GORDON, WILLIAM M	GORDON, LAURA S	48 FITZWILLIAM RD	64453	274596	339049
GRAF, WILLIAM J	GRAF, SALLY J	661 GILMORE POND RD	69260	197568	266828
GRAHAM DAVID W	GRAHAM SUSAN L	33 GIBBS RD	71952	183893	255845
GRAHAM, DAVID	GRAHAM, SUSAN L	GIBBS RD	33454	0	33454
GRAMM TRUST, HERBERT F	- ,	270 GILMORE POND RD	312725	211998	524723
GRAMM TRUST, HERBERT F	GRAMM TRUST, COLETTE F	PEABODY HILL RD	5984	0	5984
GRAND VIEW REALTY TRUST	0.0.000.0000.00000000000000000000000000	557 MOUNTAIN RD	56800	68102	124902
GRAND VIEW REALTY TRUST		580 MOUNTAIN RD	94623	1094667	1189290
GRANT II, ROBERT M	DUNN, KAREN J	110 TOWN FARM RD	62936	187958	250894
				228	62728
GRANT, JANET S	REIMAN, LINDA G	THORNDIKE POND RD	62500		
GRANT, JANET S		36 THORNDIKE POND RD	67270	179265	246535
GRANT, JANET S	REIMAN, LINDA	314 THORNDIKE POND RD	89929	79704	169633
GRANT, ROBERTA C		448 TURNPIKE RD	53801	67325	121126
GRASER JR, ROBERT A	GRASER, KARIN L	56 LORD VIEW DR	80101	247655	327756
GRATHWOHL, CECILIA A		138 MAIN ST	40120	99802	139922
GRAVEL, CAROLYN		1 FOREST PARK	0	15919	15919
GRAY JR, KENNETH L	GRAY, RHONDA M	149 MAIN ST	60948	104721	165669
GRAY, JAMES M		30 RIDGECREST RD	52350	127765	180115
GREAT BRIDGE JAFFREY LTD PARTNERSHIP	% STEWART PROPERTY MANAGEMENT	2 NORTH ST	0	1323633	1323633
GREENE ESTATE, FW	% WILLIAM TORREY	786 GILMORE POND RD	83890	236045	319935
GREENE ESTATE, FW	% WILLIAM TORREY	MOUNTAIN RD	12488	0	12488
GREENE ESTATE, FW	% WILLIAM TORREY	MOUNTAIN RD (REAR)	880	0	880
GREENE REVOC TRUST, MARY J	,0 11122, 111 1 0 1 1 2 1	768 GILMORE POND RD	79158	106290	185448
GREENE, BANCROFT	GREENE, SUSAN V	776 GILMORE POND RD	66130	77846	143976
GREENE, ROBERT J	SKEENE, OOONN V	129 MAIN ST	40540	121743	162283
GREENE, SAMUEL T	GILDONE, TONI D	785 GILMORE POND RD	102270	241161	343431
GREENOUGH, MICHAEL J	GREENOUGH, JENNIFER N		48980	151746	200726
GREENOUGH, PATRICK J	GREENOUGH, SUSAN E	9 CHESHIRE ST	41295	118422	159717
GREGORY, CADIGAN M	WILEY, SEAN D	12 PARSONS LN	66520	100244	166764
GREGORY, JUDITH P		MOUNTAIN RD	70093	114909	185002
GREGORY, JUDITH P		831 MOUNTAIN RD	89303	196110	285413
GREHAN, RICHARD E	GREHAN, JUDY I	57 FITCH RD	90862	0	90862
GRIER, GLEN	MEEHAN, TRACY	93 FITCH RD	93352	485267	578619
GRIER, GLEN CHIP	GRIER, TAMMY	109 RIVER ST	75070		193444
GRIFFIN REV TRST, JOSEPH T & HELEN		72 HIGHLAND AVE	53120		185918
			00120	.02.00	

	Troperty Inventory - Tear 2000		Total Assessed	Total Assessed	Total Assessed
Owner's Name	Co_grantee's Name	Location	Land Value		Parcel Value
GRIFFIN, ANN		287 GREAT RD	71305	146756	218061
GRIFFIN, DAVID A	GRIFFIN, TAMMY J	270 GREAT RD	68894	237201	306095
GRIFFIN, DAVID A	GRIFFIN, TAMMY J	55 NORTH ST	44301	89951	134252
GRIFFITH, HENRY G	GRIFFITH, LINDA L	316 GREAT RD	74359	152808	227167
					247988
GRIFFITH, MARION L	GRIFFITH, JACQUELINE L	158 PROCTOR RD	71438	176550	
GRODER, DAVID B	GRODER, GAIL P	253 INGALLS RD	63959	161824	225783
GRODIN REV TRUST, RICHARD AND EDITH		71 PRESCOTT RD	80742	241422	322164
GROEZINGER REVOC TRUST, PHYLLIS A		19 COBURN WAY	0	154779	154779
GROSSO, GREGORY L	GROSSO, SUSAN B	57 PRESCOTT RD	57500	170583	228083
GRUDA, RAYMOND S		GREAT RD	17351	0	17351
GRUDA, RAYMOND S		328 GREAT RD	73862	182757	256619
GUFFANTI, ROBERT T	GUFFANTI, JULIA F	SANDERS RD	3321	0	3321
GUINEAU, ROSEMARY ANN		16 COLTON DR	0	157260	157260
GUITARD, MICHAEL		MAIN ST	48178	0	48178
GUITARD, MICHAEL D		MAIN ST	48448	0	48448
GUITARD, MICHAEL D		175 MAIN ST	51148	136251	187399
GUMMERSON ESTATE, WINIFRED	% N A ANDERSON	67 HARKNESS RD	54945	62400	117345
GUNDLACH SR, THOMAS R	GUNDLACH, GWENDOLYN W	11 JENNIFER LN	58055	153068	211123
	GONDEACH, GWEINDOETH W				
GUPTILL, ALFRED A		29 DARCIE DR	57935	124306	182241
GUTBERG, INGRID		NORTH ST	58244	18986	77230
GUTBERG, INGRID		665 NORTH ST	66815	61053	127868
HAASE, MICHAEL A	HAASE, JEAN M	NEAR SCOTT POND	1075	0	1075
HAASE, MICHAEL A	HAASE, JEAN M	19 SCOTT POND RD	68747	175666	244413
HACKLER REVOC TRUST, SAMUEL J		316 THORNDIKE POND RD	86369	377588	463957
HADLEY PROPERTY INC		HADLEY RD	7598	0	7598
HADLEY PROPERTY INC		39-45 HADLEY RD	72723	221056	293779
HADLEY, BENETA		7 DUVAL COOP MH PARK	0	14044	14044
HAHS, JASON K	HAHS, SUSAN A	9 FIRST TAVERN RD	57281	95495	152776
HAINES, CHRISTIAN C	-,	106 SQUANTUM RD	49040	93376	142416
HAKALA, SCOTT R		101 MAIN ST	43010	173236	216246
HALBEDEL, WILLIAM R		4 LIBBY CT	50647	95138	145785
HALE REVOC TRUST, DANIEL M	% DANIEL M HALE	20 OVERVIEW DR	83190	0	83190
	% DANIEL M HALE			0	
HALE REVOC TRUST, DANIEL M		46 OVERVIEW DR	61960		61960
HALFPENNY, DAVID B	HALFPENNY, LOUISE M	163 INGALLS RD	50652	157751	208403
HALFPENNY, JAMES T	HALFPENNY, PAULINE R	104 RIVER ST	41399	107511	148910
HALL, KIM R	HALL, DEBRA J	17 PARADISE LN	55906	115871	171777
HALLGREN JR, LEO E	SOMERO, PAULA R	67 STRATTON RD	47393	123761	171154
HAMILTON, ARTHUR H	HAMILTON, CYNTHIA E	335 MAIN ST	71038	274522	345560
HAMILTON, JAMIE L		43 MCCOY RD	54554	154767	209321
HAMILTON, MARY C		20 RIVER ST	40982	140076	181058
HAMILTON, RICHARD	HAMILTON, CAROL L.	36 FIRST TAVERN RD	69757	101291	171048
HAMILTON, SYLVIA		HARKNESS RD	7608	0	7608
HAMILTON, SYLVIA		HARKNESS RD	825	0	825
HAMILTON, SYLVIA		HARKNESS RD	885	0	885
HAMILTON, SYLVIA		359 MAIN ST	65863	201850	267713
HAMLEN FAM TRUST, RICHARD K	% HAMLEN, BARD R	724 MOUNTAIN RD	82366	87104	169470
	,				
HAMLIN, LINDA KATHRYN	HAMLIN, DAVID HUTCHINS	424 GILMORE POND RD	270540	180554	451094
HAMLIN, MARY LYNN		481 THORNDIKE POND RD	401640	161093	562733
HAMMER, HANNAH R		BRYANT RD	31468	0	31468
HAMMERMAN, EVELYN S		35 POINT RD	360675	164771	525446
HAMPSEY, BERNARD J		620 DUBLIN RD	334233	57749	391982
HAMPSEY, JEAN L		DUBLIN RD	725	0	725
HAMPSEY, JEAN L		628 DUBLIN RD	379938	208121	588059
HAMPSEY, JEAN L		37 PETERBOROUGH ST	33638	176918	210556
HAMPSEY, KEVIN B		32 FIRST TAVERN RD	55677	121278	176955
HAMPSON JR. DOUGLAS R	HAMPSON, CATHRYN E				
HAMPSON JR, DOUGLAS R HAMPSON LINDA F	HAMPSON, CATHRYN E	44 TYLER HILL RD	58175	207669	265844
HAMPSON JR, DOUGLAS R HAMPSON, LINDA F HANAN, DAVID L	HAMPSON, CATHRYN E HANAN, JAMES M				

	Property I				
Owner's Name	Co_grantee's Name	Location		Total Assessed Improvements	Total Assessed Parcel Value
HAND, MILISA A		58 PERRY RD	51921	206684	258605
HANEY, GEORGE	HANEY, CHIEKO	118 MOUNTAIN RD	66560	121786	188346
HANNON, BRENDA G	,	108 FOREST PARK	0	36002	36002
HANSEN, LEWIS I	HANSEN, DONNA M	54 NORTH ST	48102	100104	148206
HANSON, BRUCE A	HANSON, TINA M	30 PINE ST	37206	83236	120442
HANSON, MICHAEL P	HANSON, EDITH B	60 HARKNESS RD	68629	253458	322087
HANSON, ROBERT A	HANSON, ANDREA L	22 JAQUITH RD	49153	108138	157291
HARDING, JOHN P	HARDING, DIANE D	10-12 FORCIER WAY	48025	121841	169866
	HANDING, DIANE D		40023	72154	
HARDISON, ELIZABETH R		6 MARK ST			113854
HARP, HARLEY G		123 FOREST PARK	0	40023	40023
		95 FOREST PARK	0	34980	34980
HARRINGTON, EDWARD S		35 FOX RUN LN	280696	396463	677159
HARRIOTT, JESSE S	HARRIOTT, EVELYN C	13 HARKNESS RD	74500	433597	508097
HARRIS REVOC TRUST, ELIZABETH B		FISKE RD (REAR)	11072	0	11072
HARRIS REVOC TRUST, ELIZABETH B		THORNDIKE POND RD	13267	0	13267
HARRIS, LINDA E	HARRIS III, WARREN A	75 TENACRES RD	85188	319223	404411
HARRIS, WAYNE R	HARRIS, FLORENCE	39 HILLCREST RD	63163	111778	174941
HARRISON, CHRISTOPHER S	HARRISON, MARY E	55 RED GATE RD	64303	190120	254423
HART, CHRISTOPHER M	HART, MICHELLE D	5 CHESHIRE ST	41295	105566	146861
HART, JENNIFER ANN	, -	715 GILMORE POND RD	82729	90862	173591
HARTLEY, BENJAMIN W		103 FOREST PARK	0	49951	49951
HARTWELL, LINDA D		27 OAK ST	40577	93676	134253
HARTWELL, NELSON A	PERRA, KATHY L	22 STRATTON RD	39799	138462	178261
		4 SUNNYFIELD DR			
	PERRA, KATHY L		45773	166959	212732
HARVEY JR, HERBERT H		109 NUTTING RD	49520	76420	125940
HARVEY JR, HERBERT H	HARVEY, PAULINE J	25 SCHOOL ST	39307	92033	131340
HARVEY, PAMELA J	HARVEY, MARK	173 MAIN ST	41818	178919	220737
HARVEY, PETER		68 SQUANTUM RD	46528	62812	109340
HARVEY, THOMAS C	HARVEY, KATHERINE A	50 LACY RD	60222	210748	270970
HASKELL, DEAN G	HASKELL, CYNTHIA M	84 HOWARD HILL RD	49794	99120	148914
HASKELL, GEORGE D		118 GREAT RD	80488	118831	199319
HASKELL, RAY F	HASKELL, CARLA N	8 GILMORE POND RD	50321	119075	169396
HATTON, REGINALD W		26 NORTH ST	42379	107236	149615
HAUTANEN, ALAN W	HAUTANEN, JANET L	374 GREAT RD	71438	108567	180005
HAUTANEN, BRIAN	HAUTANEN, DONNA C	74 FOREST PARK	0	37698	37698
HAUTANEN, BRUCE J	HAUTANEN, JANICE M	353 GREAT RD	78988	137697	216685
HAUTANEN, JAMES E	TAOTANEN, SANICE M	27 PINE ST	39762	90597	130359
		177 RIVER ST	58609	64778	123387
HAUTANEN, WALTER	HAUTANEN, ELAINE				
HAUTANEN, WALTER W	HAUTANEN, ELAINE B	169 RIVER ST	52609	146168	198777
HAUTANEN, WALTER W	HAUTANEN, ELAINE B	171 RIVER ST	25872	25915	51787
HAUTANEN, WILLIAM	HAUTANEN, AGNES V	35 PINECREST RD	48429	23661	72090
HAYDEN, CATHERINE LEE	THURSTON, DAVID B	37 POINT RD	412238	735742	1147980
HAYES, KENNETH J	HAYES, CHRISTINA	98 PERRY RD	51090	188231	239321
HAYES, KIERNAN	HAYES, PATRICIA A	11 EVERGREEN LN	73041	161592	234633
HAYES, M HANLEY	HAYES, MARLYS H	86 SHERWOOD LN	136713	322086	458799
HAYNES, ROBIN P		99 NUTTING RD	53950	102909	156859
HAYNES, ROBIN P		85 PETERBOROUGH ST	87120	0	87120
HAYNES, ROBIN P		10 SUNSET LN	58757	71044	12980
HAYNES, WINNIFRED J		90 HOWARD HILL RD	50647	84693	135340
HAZEN, ANN BLYTH		45 TENACRES RD	103431	188426	291857
HEALY, MICHAEL W	HEALY, GAIL P	12 FOREST PARK	0	69813	69813
		35 CHARLONNE ST	49370	89895	139265
HECKER, JESSICA LYNN		20 HARRIET LN	58041	144757	202798
HECTOR, HEATHER		12 HOWARD HILL RD	50000	118798	168798
HEDMAN, C DAVID	HEDMAN, ELLEN S	22 MOORE PIKE	60605	215904	276509
HEDMAN, C DAVID	HEDMAN, ELLEN S	TURNPIKE RD	153	0	153
HEDSTROM REV TRUST, MILDRED H		111 MICHIGAN RD	57935	113496	171431

	Toperty inve	Total Assessed	Total Assessed	Total Assessed	
Owner's Name	Co_grantee's Name	Location	Land Value		Parcel Value
HEIL, STELLA		521 NORTH ST	59459	110120	169579
HENAULT, BARBARA	HENAULT, ANDRE	93 FOREST PARK	0	33119	33119
HENAULT, LAURIE	HERVOER, MUBRE	9 MAPLE ST	35826	47233	83059
HENDERSON, ELAINE M	HENDERSON, ROBERT A	4&6 FORCIER WAY	51470	169711	221181
HENDERSON, ELAINE M	HENDERSON, ROBERT A	8 MICHIGAN RD	51274	71245	122519
HENDERSON, KAREN E	HENDERSON, ROBERT A	64 HOWARD HILL RD	48860	116151	165011
HENDERSON, ROBERT A	HENDERSON, ELAINE M	14 PINE ST	40496	189495	229991
HENDERSON, ROBERT A	HENDERSON, ELAINE M	78 PROSPECT ST	57252	87816	145068
HENDERSON, ROBERT A	HENDERSON, ELAINE M	14 STRATTON RD	39576	121971	161547
HENDERSON, SUSAN C		40 COBURN WAY	0	151085	151085
HESS, CAROL BORTELL		31 HARKNESS RD	79401	153270	232671
HEYWOOD, ROBERT C	HEYWOOD, DELLA J	50 NORTH ST	46259	91837	138096
HEYWOOD, ROBERT C	HEYWOOD, DELLA J	250 NORTH ST	90675	39892	130567
HIDEAWAY HILL TRUST	% GAIL L WOODS	GILSON RD	65000	750	65750
HIDEAWAY HILL TRUST	% GAIL L WOODS	64-66 MCCOY RD	67333	204344	271677
HIER, CHRISTINE M		63 GILMORE POND RD	48022	75437	123459
HIGGINS, NELSON	WHITE, BARBARA J	46 FOREST PARK	0	28622	28622
HIGH STANDARD INC		81 FITZGERALD DR	0	919596	919596
HILL, CHARLES T	HILL, PATRICIA M	9 OAK ST	40838	90994	131832
HILL, HOWARD H	HILL, DEBORAH A	14 COLTON DR	0	180063	180063
HILL, NICHOLAS S		27 TURNPIKE RD	39307	128626	167933
HILL, RICHARD L	HILL, KATHERINE	42 NUTTING RD	50870	170362	221232
HILL, RICHARD L	HILL, BRUCE W	45 SQUANTUM RD	49670	109474	159144
HILLMAN, HELEN M	,	112 FITZWILLIAM RD	101943	285296	387239
HILLTOP, LLC, JAFFREY		GIBBS RD	650	0	650
HILLTOP, LLC, JAFFREY	% KATHY THIGPEN	GIBBS RD	2200	0	2200
HILLTOP, LLC, JAFFREY	% KATHY THIGPEN	GILSON RD	78500	48	78548
HILLTOP, LLC, JAFFREY	% KATHY THIGPEN	MCCOY RD	956	40	956
	% KATHY THIGPEN	89 MCCOY RD	80654	391174	471828
HILLTOP, LLC, JAFFREY HILOW, MARK D	/ KATTT THIGFEN				
		40 PETERBOROUGH ST	39987	143349 180122	183336 249555
HINMAN, RAND J	HINMAN, JULIE A	262-272 FITZWILLIAM RD	69433		
HIPSON, PETER D	HIPSON, NANG	13 SOUTH SHORE DR	58565	164894	223459
HODGDON, MARIE R		107 SAWTELLE RD	62135	152218	214353
HOFFMAN, DIANE FISH-		20 GILMORE POND RD	47046	93962	141008
HOLLISTER TRUST, CAROLINE KRAUSE		252 HALFWAY HOUSE RD	78248	498389	576637
HOLMES, DIANE L		25 POINT RD	392040	124438	516478
HOMESALES INC	% CHASE HOME FINANCE LLC	11 HAMILTON CT	39024	148646	187670
HOPE FELLOWSHIP CHURCH OF NEW IPSWICH		PRESCOTT RD	1751	0	1751
HORNAK, MICHAEL A	HORNAK, TONI M	7 WINDY FIELDS LN	48391	162702	211093
HORR ET AL, SUSAN B	FOLEY, EMILY B	OLD COUNTY RD	2509	0	2509
HORR ET AL, SUSAN B	FOLEY, EMILY B	OLD COUNTY RD	2948	0	2948
HORTON, JAMES B	HORTON, MARY JANE	573 THORNDIKE POND RD	433732	46224	479956
HOTALING, GENA MARIE		56 SQUANTUM RD	48512	136773	185285
HOTALING, MICHAEL D	HOTALING, KYLE N	7 LAKEWOOD DR	57965	155280	213245
HOUCK, MARSHA		NUTTING RD	4926	0	4926
HOUCK, MARSHA		150 OVERVIEW DR	67815	206856	274671
HOUGHTON REV TRUST, NORMA A		262 NUTTING RD	89243	338824	428067
HOULE JR, ROBERT J	HOULE, MELINDA A	25 TYLER HILL RD	57995	102574	160569
HOUMAN, THOMAS A	HOUMAN, MIA A	98 CRESTVIEW DR	60984	185291	246275
HOUSTON TRUST, PATRICIA J		20 RIDGECREST RD	56293	202002	258295
HOUSTON, DAVID J		26 KNIGHT ST	73137	155129	228266
HOWARD 2001 TRUST, CAROLYN C		279 MOUNTAIN RD	68422	340059	408481
HOWARD 2001 TROST, CAROLTIN C		82 NUTTING RD	48128		128452
- //	PHILLIPS, WILLIAM B			80324	
HOWARD, NANCY H		58 FOREST PARK	0	28598	28598
HOWARD, RUSSELL A HOWE JR, WILLIAM J	HOWARD, LEELA	177 CRESTVIEW DR	81782	149324 23770	231106
				23770	23770
,	HOWE, SANDRA J	20 FOREST PARK	0		
HOWE JK, WILLIAM J HOWE, JOSEPH L HOWE, STEPHEN W	HOWE, SANDRA J BRUSSO, VALERIE L	20 FOREST PARK 22 CROSS ST 37 CHARLONNE ST	41760 51770	130774 88473	172534 140243

	Property Inven				
Owner's Name	Co_grantee's Name	Location	Total Assessed Land Value	Total Assessed Improvements	Total Assessed Parcel Value
HOWE, WARREN M	HOWE, MARITA M	697 GILMORE POND RD	86069	164618	250687
HOYT, PAUL W	HOYT, GAIL S	102 PERRY RD	51165	195514	246679
HRONES JR, JOHN ANTHONY	- ,	53 TROTTING PARK RD	21432	24643	46075
HSBC BANK USA		41 FIRST TAVERN RD	66248	150691	216939
HUBER, SUSAN		12 COLTON DR	0	174632	174632
HUEBER, ELIZABETH M		TYLER HILL RD	46190	9625	55815
HUEBER, ELIZABETH M		41 TYLER HILL RD	75747	204756	280503
HULSLANDER, WENDI L		10 CONANT WAY	51380	168930	220310
HUMMEL, EDWARD PATRICK	HUMMEL, RITA MARY	6 SOUTH SHORE DR	57935	153141	211076
HUNT ET AL, GREGORY W	- ,	139 GILSON RD	99966	266736	366702
HUNT ET AL, MARIE THERESE		MICHIGAN RD	65435	192	65627
HUNT, ARTHUR		30 SQUANTUM RD	49040	80726	129766
HUNT, GREGORY W	HUNT, SUSAN C	136 GILSON RD	68500	7976	76476
HUNT, JAMES H		14 PROSPECT ST	49670	100857	150527
HUNTER, GARY L		166 BRYANT RD	77287	225651	302938
HURD, EVA		352 WOODBOUND RD	56335	81808	138143
HURLIN QUALF PERS RES TRST NO 1	% SULLOWAY & HOLLIS	367 THORNDIKE POND RD	404585	259091	663676
HUTCHINSON, CRAIG S		48 FOREST PARK	0	28479	28479
HUTTER CONSTRUCTION CORP		92 PERRY RD	57260	0	57260
HUTTER CONSTRUCTION CORP		101 PERRY RD	51090	0	51090
HYATT, PAUL	CHALKE, CAROL	359 NORTH ST	58370	38345	96715
HYLTON, DENNY		336 WOODBOUND RD	68884	145728	214612
HYVARINEN, FRANCES M		18 PARADISE LN	58235	126224	184459
INMAN, JAMES W	INMAN, CHRISTINE A	19 SQUANTUM RD	48800	111731	160531
ISAACS, NANCY B	ISAACS, SANFORD M	39 BIXLER WAY	80242	163829	244071
JACK JR, WILLIAM H	JACK, BETTY J	65 SHAKER FARM RD SOUTH	88989	186397	275386
JACKSON CONTRACTOR LLC, BRADLEY C	orion, BETTT o	OVERVIEW DR	4076	0	4076
JACKSON CONTRACTOR LLC, BRADLEY C		68 OVERVIEW DR	46233	67755	113988
JACKSON CONTRACTOR LLC, BRADLEY C		69 OVERVIEW DR	1279	0	1279
JACKSON CONTRACTOR LLC, BRADLEY C		90 OVERVIEW DR	539	0	539
JACKSON CONTRACTOR LLC, BRADLEY C		98 OVERVIEW DR	49511	0	49511
JACKSON, BRADLEY		13 PINECREST RD	46059	113285	159344
JACKSON, BRADLEY C		58 GILMORE POND RD	48438	177804	226242
JACKSON, BRADLEY C		30 HOWARD HILL RD	59536	297356	356892
JACKSON, BRADLEY C		32 HOWARD HILL RD	48920	106231	155151
JACKSON, BRADLEY C		33 HOWARD HILL RD	47046	80234	127280
JACKSON, BRADLEY C		NORTH ST	3120	00204	3120
JACKSON, BRADLEY C		139 OLD SHARON RD	61098	80233	141331
JACKSON, BRADLEY C		37 PINECREST RD	48830	18580	67410
JACKSON, BRADLEY C	HUDSON, DOUGLAS	123 SAWTELLE RD (REAR)	70905	0	70905
JACKSON, BRADLEY C		WINDY FIELDS LN	7140	ů 0	7140
JACKSON, BRADLEY C		WINDY FIELDS LN	49160	0	49160
JACKSON, BRADLEY C		WINDY FIELDS LN	49340	ů 0	49340
JACKSON, BRADLEY C		WINDY FIELDS LN	49040	0	49040
JACKSON, BRADLEY C		WINDY FIELDS LN	50300	ů 0	50300
JACKSON, BRADLEY C		WINDY FIELDS LN	49070	0	49070
JACKSON, BRADLEY C		WINDY FIELDS LN	90	0	-3070
JACKSON, WILLIAM L	JACKSON, JANET I	29 POINT RD	333234	204407	537641
JACOBETZ REV TRUST, JOSEPH F	on one of the one of t	23 NELSON CIR	56910	106830	163740
JACOBETZ, RICHARD G	JACOBETZ. JUDITH A	MOUNTAIN RD	56	0	56
JACOBSON. WILLIAM D	JACOBSON, MARY E	15 COLTON DR	0	176090	176090
JACOBY COOK REALTY TRUST	% JUSTINE AND DOUGLAS COOK	SANDERS RD	2490	0	2490
JACOBY COOK REALTY TRUST	% JUSTINE AND DOUGLAS COOK	TOWN FARM RD	2490 494	0	2490 494
JACOBY COOK REALTY TRUST	% JUSTINE AND DOUGLAS COOK	TOWN FARM RD	70048	600	70648
JACOBY COOK REALTY TRUST	% JUSTINE AND DOUGLAS COOK	295 TOWN FARM RD	91027	527798	618825
JAFFORD LLC	10 JUG HINE AND DOUGLAS COUR	WEBSTER ST	6816	6714	13530
JAFFORD LLC JAFFREY CENTER VILLAGE		MAIN ST	106751	0/14	106751
JAFFREY CENTER VILLAGE		133 TURNPIKE RD	66059	1214671	1280730
			00039	12140/1	1200/30

	Property invent		Total Assessed	Total Assessed	Total Assessed
Owner's Name	Co_grantee's Name	Location	Land Value		Parcel Value
JAFFREY CENTER HOUSING ASSOC		23 CROSS ST	39576	106882	146458
JAFFREY CENTER HOUSING ASSOC		27 CROSS ST	47478	193257	240735
JAFFREY CENTER VILLAGE	IMPROVEMENT SOCIETY	MAIN ST	2300	0	2300
JAFFREY CENTER VILLAGE		MAIN ST	65597	0	65597
JAFFREY CENTER VILLAGE		MAIN ST	61899	0	61899
JAFFREY CENTER VILLAGE		MOUNTAIN RD	57448	0	57448
JAFFREY CENTER VILLAGE		39 THORNDIKE POND RD	48893	73505	122398
JAFFREY FAMILY ASSOCIATES	% EASTPOINT PRO	6 POPLAR CT	157738	1093889	1251627
JAFFREY GILMORE FOUNDATION		40 MAIN ST	88500	393409	481909
JAFFREY HISTORICAL SOCIETY		382 MAIN ST	55899	22053	77952
JAFFREY HOUSING ASSOCIATES LTD		28 GOODNOW ST	38428	163305	201733
JAFFREY MUN AIRPORT DEV CORP		192-194 TURNPIKE RD	150433	146669	297102
JAFFREY PROFFESSIONAL RLTY CO		123 MAIN ST	70120	282182	352302
JAFFREY SQUARE MASONIC CORP	JOHN TEIXEIRA TREAS. LODGE 18	40 CHARLONNE ST	52928	181477	234405
JAFFREY TOWN OF		TURNPIKE RD	60635	0	60635
JAFFREY VETERANS		PETERBOROUGH ST	40058	5200	45258
JAFFREY VETERANS INC		12 HATHORN RD	66501	924429	990930
JAFFREY WAR MEMORIAL COMMITTEE	RICK LAMBERT	RIVER ST	20491	0	20491
JAFFREY WOMANS CLUB		33 MAIN ST	72033	149803	221836
JAFFREY, TOWN OF		BLACKBERRY LN	80958	9999	90957
JAFFREY, TOWN OF		BRYANT RD	79908	9999 0	79908
JAFFREY, TOWN OF		584 DUBLIN RD	449625	2044	451669
JAFFREY, TOWN OF		ERIN LN	9757	3578	13335
JAFFREY, TOWN OF		FITCH RD	39810	0	39810
JAFFREY, TOWN OF		FITZWILLIAM RD	101179	0	101179
,					
		10 GOODNOW ST	73805	238035	311840
		HADLEY RD HALFWAY HOUSE RD REAR	6600	0	6600
		HALFWAY HOUSE RD REAR HARKNESS RD	225000	0	225000
			79608	0	79608
		HILLCREST TO WEBSTER	4200	-	4200
JAFFREY, TOWN OF		31 HOWARD HILL RD	283166	102530	385696
		23 KNIGHT ST	78309	207067	285376
JAFFREY, TOWN OF		15 LABAN AINSWORTH WAY	82668	246835	329503
JAFFREY, TOWN OF		LACY RD	78718	0	78718
JAFFREY, TOWN OF		LEHTINEN TO P'BORO LINE	2400	0	2400
JAFFREY, TOWN OF		LETOURNEAU DR	112439	0	112439
JAFFREY, TOWN OF		LETOURNEAU DR	21434	0	21434
JAFFREY, TOWN OF		MAIN ST	8115	0	8115
JAFFREY, TOWN OF		MAIN ST	4757	18975	23732
JAFFREY, TOWN OF		26 MAIN ST	80542	238098	318640
JAFFREY, TOWN OF		38 MAIN ST	76138	654567	730705
JAFFREY, TOWN OF		MOUNTAIN RD	48613	2637	51250
JAFFREY, TOWN OF		163 MOUNTAIN RD	49893	63181	113074
JAFFREY, TOWN OF		NUTTING RD	186732	0	186732
JAFFREY, TOWN OF		NUTTING RD	2106	0	2106
JAFFREY, TOWN OF		13 NUTTING RD	29185	2714	31899
JAFFREY, TOWN OF		OLD COUNTY RD REAR	57935	0	57935
JAFFREY, TOWN OF		2 OLD SHARON RD	271044	4277073	4548117
JAFFREY, TOWN OF		PARK VIEW LN	12468	1863	14331
JAFFREY, TOWN OF		4 PARK VIEW LN	12325	0	12325
JAFFREY, TOWN OF		PETERBOROUGH ST	2400	0	2400
JAFFREY, TOWN OF		POOLE RD (REAR)	303750	46800	350550
JAFFREY, TOWN OF		RIVER ST	10379	0	10379
JAFFREY, TOWN OF		RIVER ST	205200	0	205200
JAFFREY, TOWN OF		SAWTELLE RD	3705	0	3705
JAFFREY, TOWN OF		SQUANTUM RD	113205	0	113205
JAFFREY, TOWN OF		SQUANTUM RD	9663	0	9663

Land Value 132300 91919 5520 58336 86808 44431 54355 52272 193029 780964	0 21105 0 334301 157583 0 10162 89291	Total Assessed Parcel Value 132300 113024 5520 392637 244391 44431 64517
91919 5520 58336 86808 44431 54355 52272 193029 780964	21105 0 334301 157583 0 10162 89291	113024 5520 392637 244391 44431
91919 5520 58336 86808 44431 54355 52272 193029 780964	21105 0 334301 157583 0 10162 89291	113024 5520 392637 244391 44431
5520 58336 86808 44431 54355 52272 193029 780964	0 334301 157583 0 10162 89291	5520 392637 244391 44431
58336 86808 44431 54355 52272 193029 780964	334301 157583 0 10162 89291	392637 244391 44431
86808 44431 54355 52272 193029 780964	157583 0 10162 89291	244391 44431
44431 54355 52272 193029 780964	0 10162 89291	44431
54355 52272 193029 780964	10162 89291	
52272 193029 780964	89291	04517
193029 780964		
780964		141563
	0	193029
		10536615
		1766838
		194310
		160254
		30293
63510		221725
60714		356299
52380	97873	150253
86355	78801	165156
58535	116559	175094
940	0	940
100500	598340	698840
74345	167233	241578
64093	143891	207984
		146545
		150159
		160384
		243232
		2692
		103118
		227640
		175356
		288999
		144437
		2505
		434402
		122291
		928452
		282616
		156931
		152221
57935		169091
107889	140765	248654
60984	181297	242281
4348	0	4348
0	155184	155184
146212		249498
		181707
		172248
		174183
		91162
		241763
		1033
		1548
		1662
		435
		3649
		940
71100	338993	410093
	780964 89096 48980 58309 0 63510 60714 52380 86355 58535 9400 100500 74345 64093 57935 91949 98349 103191 2692 59195 77837 51440 113610 74860 2505 208211 51620 131946 74831 41880 61975 57935 107889 60984 4348 0 146212 57935 48579 4791 91162 97793 1033 1548 1662 435	780964 9755651 89096 1677742 48980 145330 58309 101945 0 30293 63510 158215 60714 295585 52380 97873 86355 78801 58535 116559 940 0 100500 598340 74345 167233 64093 143891 57935 88610 91949 58210 98349 62035 103191 140041 2692 0 59195 43923 77837 149803 51440 123916 113610 175389 74860 69577 2505 0 208211 226191 51620 70671 131946 796506 74831 207785 14180 115051 61975 90246 57

		Total Assessed	Total Assessed	I Total Assessed	
Owner's Name	Co_grantee's Name	Location	Land Value		Parcel Value
KALLOCH, BRUCE W	STANBURY, KATHERINE B	69 MAIN ST	48830	226905	275735
KAMINSKI, BERNARD J	KAMINSKI, GLORIA	275 TURNPIKE RD	65233	294177	359410
KARLSEN. BRIAN K	KARLSEN, REBECCA M	59 CRESTVIEW DR	63460	126601	190061
KARR, MAUREEN E	NAREBEN, REBECCA M	13 COLTON DR	05400	157388	157388
KAUFHOLD, PETER P	KAUFHOLD, BETSEY F	5 BETH CR	84524	162137	246661
KAVOURAS, STEPHANIE GAIL	NAOI HOED, DE IGET I	15 ELLISON ST	40249	138999	179248
KEAR, KELLY J	KEAR, BRUCE J	9 PARENT ST	47173	149127	196300
KEATING, ARTHUR W	KEATING, MARTHA H	21 DUBLIN RD	68080	98485	166565
				90403 0	
KEATING, PETER M	KEATING, SHIRLEY A	BURRINGTON ST 16 WHEELER ST	120		120
KEATING, PETER M	KEATING, SHIRLEY A		49190	136075	185265
KEEGAN REVOC TRUST, RICHARD W		15 AMOS FORTUNE RD	68769	148672	217441
KEEGAN, RICHARD W	% KEEGAN	AMOS FORTUNE RD	70063	0	70063
KEENAN LIV REV TRUST, HAZEL B		2 DUSTIN LN	0	158959	158959
KEENAN, MATTHEW S	KEENAN, KAREN L	97 THORNDIKE POND RD	91292	211899	303191
KEENEY III, NORWOOD H		165 CRESTVIEW DR	84953	208248	293201
KEINANEN, BIRGITTA		327 NORTH ST	56105	67536	123641
KELLER, SALLY ALICE		84 BRYANT RD	68561	98884	167445
KELLY, ANN MARIE		PROSPECT ST	29380	0	29380
KELLY, SHANNON C	KELLY, STEVEN C	25 CHARLONNE ST #1	0	138797	138797
KEMMIS, DAVID W		643 GILMORE POND RD	67954	87535	155489
KEMNITZ, JOHN	KEMNITZ, SONYA ANN	266 MOUNTAIN RD	67033	250716	317749
KEMP, DAVID E	KEMP, EDITHA J	49 CHARLONNE ST	48022	153518	201540
KEN & MONIQUE TRANSPORT LLC		29 MARIA DR	69483	139360	208843
KENNEDY, PAMELA A	KENNEDY, DAVID A	11 PINECREST RD	46043	108550	154593
KERR, LLOYD	REINEDT, DAVID A	SANDY LN	1470	0	1470
KERSBERGEN, CAROLYN A		100 RIVER ST	61385	182071	243456
KERVIN, TIMOTHY A	KERVIN, TINA L		68912	216071	284983
KETOLA, WARREN R		GILMORE POND RD (REAR)	17493	0	17493
KIDD, MARY H		63 THORNDIKE POND RD	117868	221733	339601
KIM, HUOT	KIM, RY T	72 MICHIGAN RD	57935	116989	174924
KIMBALL FARM OF JAFFREY		168 TURNPIKE RD	66389	217816	284205
KIMBALL, MICHAEL S	KIMBALL, PETER J	152 TURNPIKE RD	59312	140773	200085
KINCAID, JEFFREY A		34 ROWLEY CIR	56942	100739	157681
KING MFG CO		291 SQUANTUM RD	73235	214422	287657
KING, DOROTHY E		24 FOREST PARK	0	46651	46651
KING, LUTHER		37 HIGHLAND AVE	44540	76049	120589
KING, WALTER L	KING RUTA M	17 FIRST TAVERN RD	68528	184567	253095
KIPLING (FKA PERRAS), JILL A		66 FOREST PARK	0	28908	28908
KIRKPATRICK, DAVID B	KIRKPATRICK, KAREN L	42 HARKNESS RD	70360	198436	268796
KLAUD, BLAKE C	KLAUD, ANNE M	51 CRESTVIEW DR	59346	141478	200824
KLINE REVOC TRUST, ROBERTA		SHERWOOD LN	39749	0	39749
KLINE REVOC TRUST, ROBERTA		SHERWOOD LN	129845	0	129845
KLINE REVOC TRUST, ROBERTA		74 SHERWOOD LN	130071	406043	536114
KNIGHT, HAROLD W	BARRAMEDA, PAULA K	254 BRYANT RD	100128	124594	224722
KNIGHT, HAROLD W	BARRAMEDA, PAULA KNIGHT	59 TROTTING PARK RD	85365	116967	202332
KNIGHT, RICHARD C	KNIGHT, LARRAINE E	RED GATE RD	40999	0	40999
KNIGHT, RICHARD C	KNIGHT, LARRAINE	RED GATE RD	1380	0	1380
KNIGHT, RICHARD C	KNIGHT, LARRAINE E	RED GATE RD	2974	0	2974
KNOWLTON REV TRUST, BARBARA A	KNIGHT, LAKKAINE L		2914	-	
		22 COBURN WAY	0	161752	161752
KNOWLTON, RITA M		55 WEBSTER ST	41164	114389	155553
KOCH, CHARLES E	JATKOLA, BARBARA L	40 RIDGECREST RD	49610	129228	178838
KOCH, MARGUERITE	RICHARD, NAZAIRE	4 DUVAL COOP MH PARK	0	32340	32340
KOPP, DARBY R	KOPP, MARGOT C	81 HEATH RD	84088	193552	277640
KORDA, ALANA D		314 NORTH ST	77143	144254	221397
KORONA, GEORGE	KORONA, SUSAN D	30 HIGHLAND AVE	53450	135405	188855
KORPI, BETTE A		25 CHARLONNE ST #7	0	141328	141328
KOSKI, WAYNE A	KOSKI, PAMELA M	30 LACY RD	48682	122413	171095
KOSSICK, KIMBERLY A		114 STRATTON RD	48800	93848	142648

	Property Inventory - real 2006		Total Assassed	ed Total Assessed	
Owner's Name	Co_grantee's Name	Location		Improvements	Parcel Value
KOT, ROGER M		9 BROOK ST	41244	96688	137932
KOWALSKI, NANCY JULIA		99 MICHIGAN RD	57935	117752	175687
KOZHEMIAKOV, VLADIMIR		GREAT RD	2962	0	2962
KOZHEMIAKOV, VLADIMIK KOZHEMIAKOV, VLADIMIR		170 GREAT RD	85059	252854	337913
KRAUSE ET AL, STEPHEN H	KRAUSE, CHARLES H	246 MAIN ST	24829	36200	61029
KRAUSE, STEPHEN H	KRAUSE, CHARLES H	MAIN ST	894	0	894
KRAWIECKI, TIMOTHY	KRAWIECKI, REBEKAH	39 GILMORE POND RD	49250	126242	175492
				120242	
KRESGE, MARK W	LYON, SARA C	458 SQUANTUM RD	48134		175663 263458
		79 HADLEY RD	62901	200557	
KROOK REV TRUST, STEVEN E		32 FITZGERALD DR	125946	429248	555194
KRUG, SHAWN M	KRUG, SUSAN C	10 MEADOW LN	41217	117426	158643
KUBLBECK, JAMES R		91 FOREST PARK	0	38503	38503
KUMPH, DANA M	KUMPH, MARY BETH	31 PROSPECT ST	49448	102075	151523
KURASZ, MARK A		700 GILMORE POND RD	101906	190864	292770
KWIECIEN, ILONA		224 INGALLS RD	63306	203519	266825
L'ECUYER, DAVID I	L'ECUYER, MINTA J	78 FOREST PARK	0	46261	46261
LAASSAL, HICHAME		88 SQUANTUM RD	48178	129365	177543
LABBE, HAROLD C	LABBE, DIVINA GRACE	180 NUTTING RD	48830	137109	185939
LABONTE JR, ALBERT J		PROSPECT ST	118148	0	118148
LABONTE, MICHEL		84 NORTH ST	48512	92074	140586
LABONTE, ROLAND J	LABONTE, BARBARA A	TYLER HILL RD	34556	0	34556
LABONTE, RONALD P		442 SQUANTUM RD	59061	131889	190950
LABRECQUE, CHRISTOPHER J	LABRECQUE, TRACEY A	160 SANDY LN	54886	179356	234242
LABRIE, PHILIP R	LABRIE, JEANNE L	46 CHARLONNE ST	48025	140198	188223
LACASSE, DALE A	LACASSE, DIANE J	FITZWILLIAM RD	2550	0	2550
LACASSE, DALE A	LACASSE, DIANE J	172B GREAT RD	93974	449907	543881
LACROIX, DANIEL M	LACROIX, LISA	128 NUTTING RD	52070	168704	220774
LACROIX, JANET		40 RED GATE RD	68953	97732	166685
LACY ROAD HOLDING COMPANY LLC		LACY RD	57401	0	57401
LAFLEUR, MARK R		HILLCREST RD	9583	0	9583
LAFLEUR, MARK R		119 TURNPIKE RD	45713	99483	145196
LAFON, EDITH M	GOOD, EVA E	224 GILSON RD	430670	156323	586993
LAFONTAINE, KEVIN R	LAFONTAINE, JOAN G	81 LORD VIEW DR	73601	186021	259622
LAFORTUNE, MICHELLE M	LAFORTUNE, SCOTT	52 TURNPIKE RD	41289	192064	233353
LAFRANCE, DAVID J	LAFRANCE, KATHLEEN J	34 PETERBOROUGH ST	34020	97158	131178
LAFRENIERE ET AL, DOROTHY A	HUNT MARIE THERESE	26 MICHIGAN RD	48893	65568	114461
LAFRENIERE, DOROTHY A	LAFRENIERE, JOHN A	GILMORE POND RD	61499	1800	63299
LAFRENIERE, DOROTHY A	LAFRENIERE, JOHN A	334 GILMORE POND RD	79271	23045	102316
LAFRENIERE, DOROTHY A	LAFRENIERE, JOHN A	360 GILMORE POND RD	76243	69376	145619
LAFRENIERE, LUANN		59 DEAN FARM RD	61019	111514	172533
LAFRENIERE, PAUL A		10 HAMILTON CT	78696	278525	357221
LAMB ET AL, KAREN R	RAND, LAURIE L	38 JAQUITH RD	70298	139812	210110
LAMBERT REV TRUST, RICHARD W	LAMBERT REV TRUST, MADELYN A	56 GILMORE POND RD	48438	101770	150208
LAMBERT REV TRUST, RICHARD W	LAMBERT REV TRUST, MADELYN A	160 PROCTOR RD	98840	274474	373314
LAMBERT, DENNIS A	LAMBERT, PEGGY L	14 PINECREST RD	46400	101014	147414
LAMBERT, ELEANOR J	LAFORTUNE, MICHELLE M	46 TURNPIKE RD	40400 41460	117381	158841
			56802		
LAMBERT, MARK N		43 NELSON CIR		114387 127714	171189 197884
LAMBERT, NORMAN		116 GILMORE POND RD	70170		
	LAMBER I, LUCILLE	17 FORCIER WAY	48356	133555	181911
LAMBERT, THOMAS A		15 ADAMS ST	49223	95082	144305
LAMBERT, THOMAS A		3 DARCIE DR	57935	134287	192222
LAMOUREUX, DENNIS E	LAMOREAUX, NANCY J	326 SQUANTUM RD	55100	80385	135485
LANCEY, MARK S		25 HILLCREST RD	56702	80126	136828
LANDIS, HUGH	LANDIS, TERESA L	236 SANDERS RD	32916	96390	129306
LANDRY, JACOB		38 HILLCREST RD	38734	95749	134483
LANDRY, JAIME	LANDRY, REBECCA	47 LETOURNEAU DR	58025	171065	229090
LANDY, GAIL		CRESTVIEW DR	63066	0	63066
LANDY, GAIL		136 CRESTVIEW DR	61015	204343	265358

	Property Invento				
Owner's Name	Co_grantee's Name	Location		Total Assessed Improvements	Total Assessed Parcel Value
LANE, ALBION R	LANE, EDITH M	11 ST JEAN ST	40917	109046	149963
LANE, JAMES A	LANE, KAREN R	9-17 HILLCREST RD	63719	128334	192053
LANG TRUST, PAMELA	% PAMELA LANG	152 CRESTVIEW DR	90203	385163	475366
LANG, FAITH	ROCHELEAU, EMILE V	616 MOUNTAIN RD	91476		270001
LANGEVIN, MICHAEL R	LANGEVIN, MARGARET	146 MAIN ST	41580		148480
LANGEVIN, MICHAELIN	LANGEVIN, MARCARET	7 GILMORE POND RD	39375		135321
LANGEVIN, NORMAN R	LANGEVIN, JACQUELINE	5 GILMORE POND RD	37914	103532	141446
LANGLEY, PETER L			51500	103532	
,	LANGLEY, MARIA C	64 PROSPECT ST			152258
LANZA, KELLY A		53 NUTTING RD	50420	97291	147711
LAPAGE, ABIGAIL E		245 MOUNTAIN RD	64078		234855
		77 FOREST PARK	0		27995
LAPHAM, CHERYL M		179 CRESTVIEW DR	82822		274788
LAPINSKY II, STEPHEN A	LAPINSKY, REBECCAH K	139 SQUANTUM RD	58085		151423
LAPOINTE, DONNA A	LAPOINTE, CURTIS A	42 STRATTON RD	46653		126642
LAROCHE, EDWARD A	LAROCHE, DONNA M	38 SOUTH SHORE DR	58655	97973	156628
LAROU, JUNE W	LAROU, KATHLEEN J	80 HEATH RD	80578		234868
LARSEN REV TRST, SARAH H		30 HARKNESS RD	68020	341223	409243
LARY JR REVOCABLE TRUST, WILLIAM C		39 MELISSA CR	0	155239	155239
LASKO ET AL, RUTH K	GIESKEN, LINDA J	34 FROST POND RD	155936	216064	372000
LAVIGNE, RONALD A	LAVIGNE, LAURA L	213 DEAN FARM RD	70033	199860	269893
LAVIOLETTE, GARY J		13 GROVE ST	40774	108151	148925
LAVOIE, MICHELLE A		130 MOUNTAIN RD	68378	118083	186461
LAWN, ANDREW D	LAWN, PATRICIA M	137 INGALLS RD	72748	272104	344852
LAWN, DANIEL R	STAUFFENEKER, ESTER J	20 BURRINGTON ST	48178		146263
LAWN, JAMES E	LAWN, TRACY A	34 PINECREST RD	48200	110210	158410
LAWRENCE ET AL, SUSAN	,	THORNDIKE POND RD	2106	0	2106
LAWRENCE, MICHELLE M	LAWRENCE, CHARLES E	29 JENNIFER LN	51350	142289	193639
LAWRENCE-LIGHTFOOT, SARA		462 GILMORE POND RD	283009	170784	453793
LAYFIELD JAY W	LAYFIELD PATRICIA M	56 STRATTON RD	47478		152641
LEACH ET AL, ALLEN A	EATTIEEDTATIONAM	HARKNESS RD	1872		1872
LEACH, ALLEN A		60 MATCHPOINT	104068	487586	591654
	% CASSANDRA LEACH GUTTERIDGE		69959		393706
LEACH, CASSANDRA F		236 MAIN ST			
LEACH, PETER G	LEACH, DIANA L	SAWTELLE RD	1485	0	1485
LEACH, PETER G	LEACH, DIANA L	41 SAWTELLE RD	59386		303210
LEAVITT, EDWARD P	LEAVITT, DONNA J	332 SQUANTUM RD	58835	113895	172730
LEBLANC, CYNTHIA		36 FOREST PARK	0		35079
LECLAIR, BENOIT B		338 SQUANTUM RD	49153		133653
LEGER, CHRISTOPHER A	LEGER, BRIGITTE A	45 MAIN ST	46095		125983
LEGG, MERLE A	LEGG, YANGJA JUNG	MOUNTAIN RD	717		717
LEGG, MERLE A	LEGG, YANGJA JUNG	915 MOUNTAIN RD	79977	281616	361593
LEHTONEN, LINDA J		53 CRESTVIEW DR	60081	183103	243184
LEMIRE, NORMAND L	LEMIRE, ERLENE R	84 HUNT RD	64521	136183	200704
LEMOINE, KIMBERLY		18 CONTOOCOOK AVE	48500	72006	120506
LENNON, KEVIN M	LENNON, STEVE M	53 CHARLONNE ST	48579	213480	262059
LEPICIER, RAYMOND L	LEPECIER, ROSE A	22 HOWARD HILL RD	56280	91781	148061
LEPICIER, ROSE A		24 HOWARD HILL RD	61175	89930	151105
LESCARD, DAVID	MEJIA, GINA E	69 STRATTON RD	49370	109115	158485
LETOURNEAU, DAVID L	LETOURNEAU, KATHLEEN M F	381 NORTH ST	60984	141038	202022
LETOURNEAU, DAVID L	LETOURNEAU, KATHLEEN M F	389 NORTH ST	60984	129172	190156
LETOURNEAU, KATHLEEN M	·	4 WINDING BROOK RD	57014	116498	173512
LETOURNEAU, LINCOLN E	LETOURNEAU, NELSON E	31 NORTH ST	22297	61004	83301
LEVESQUE, JOSHUA S	LEVESQUE, TRACY L	355 MAIN ST	70770		266597
LEVIN, PETER D		11 NUTTING RD	40440		151321
LEVINE QUALIFIED PERS RES TRUST	% CATHERINE H LEVINE	606 DUBLIN RD	411891	185876	597767
LEWANDOWSKI, LAURA		TOWN FARM RD	1117		1117
LEY. DOUGLAS A	LEY, MARY F	28 SCHOOL ST	41120		153872
LIBBERTON, WENDY B			39799		
		31 OAK ST			95523
LICATA, MARRIETTE J		94 NORTH ST	46490	88581	135071

Owner's Name	roperty inve	Total Assessed	Total Assessed	Total Assessed	
	Co_grantee's Name	Location	Land Value		Parcel Value
LICYGIEWICZ, KAZIMIERS J	LICYGIEWICZ, KRYSTYNA	36 NELSON CIR	56715	139621	196336
LIEBE, ANDREW L	,	5 DEAN FARM RD	60365	88948	149313
LIEBMAN, KENNETH R		PROCTOR RD	3584	0	3584
LIEBMAN, LARRY J	LIEBMAN, PHYLLIS	PROCTOR RD	18424	13662	32086
LIEBMAN, LARRY J	LIEBMAN, PHYLLIS	349-359 PROCTOR RD	71034	445820	516854
LIENHARDT, ARTHUR J	LIENHARDT, MARIA	111 FOREST PARK	0	29540	29540
LILIENFELD, LOUISE		75 MAIN ST	69752	320219	389971
LINCOLN JR, JOHN S		583 FITZWILLIAM RD	70033	128374	198407
LINDELL, STEPHEN A	LINDELL, BEVERLY S	403 THORNDIKE POND RD	324904	155205	480109
LIONEL H EMOND III		82 NORTH ST	49970	103019	152989
LITTLE BROOK FARM TRUST	% ALLON P BLACKWELL	142 DUBLIN RD	113195	491105	604300
LITTLE, CARL C	LITTLE, KORK K	21 MAIN ST	62099	114513	176612
LITTLE, KORK K	EITTEE, RORRIN	2 FOREST PARK	02033	13249	13249
LITTLEFIELD, L RICHARD	LITTLEFIELD, ELIZABETH F	NUTTING RD	2899	0	2899
LITTLEFIELD, L RICHARD	LITTLEFIELD, ELIZABETH F	257 NUTTING RD	103939	955186	1059125
LIVELY, PAUL J		322 NORTH ST	60984	137144	198128
LIZOTTE, BRADLEY D		18 JAQUITH RD	56372	144457	200829
LLOYD, NANCY J	LLOYD, LEWIS L	5 HARKNESS RD	51880	142298	194178
LNW REALTY TRUST		31 COBURN WAY	0	152931	152931
		8 SHERWOOD LN	82416	196073	278489
LONG, NELSON W	LONG, MARY LOU	457 MOUNTAIN RD	158931	178882	337813
LONGO, PETER O		24 WOLFS WAY	70349	224366	294715
LORDEN REALTY INC		DUBLIN RD	76746	130	76876
LORINA CORROSION CONTROL LLC		48 PERRY RD	54027	182952	236979
LOUDON, SAMUEL D	LOUDON, MELBA R	305 SQUANTUM RD	54886	150289	205175
LOUGEE, DAVID J	LOUGEE, SUSAN	43 MILLIKEN RD	74683	143175	217858
LOVELAND, BRECK L		136 PROCTOR RD	80938	135920	216858
LOVELL, SUSAN		99 STRATTON RD	48512	135640	184152
LOWE JR. TRUST 1999, RUSSELL B.	RICE, NATHALIE L	RED GATE RD	2030	0	2030
LUCAS, JACQUELINE E		7 GROVE ST	40774	54659	95433
LUCERO, JOHN E		75 STRATTON RD	49250	125162	174412
LUKSHA, CHRIS E	LUKSHA, ELIZABETH J	22 RIVER ST	41281	79971	121252
LUSCOMBE, KEITH P	LUSCOMBE, NANCY K	10 SHERWOOD LN	76149	179861	256010
LYNCH, JEFFREY M	LYNCH, TONI M	7 BETH CR	82790	159787	242577
LYNCH, RICHARD		NORTH LOT RD	11	0	11
LYNCH, RICHARD D	LYNCH, MEREDITH A	HIGHLAND AVE	1876	0	1876
LYNCH, RICHARD D	LYNCH, MEREDITH A	46 HIGHLAND AVE	88603	128080	216683
LYNCH, TAMMY M	PILLSBURY, WAIDE A	8 ERIN LN	54440	176242	230682
MAACK, COLLEEN D		27 RIVER ST	39117	70919	110036
MACALONEY, JAMES A	MACALONEY, MADELINE L	15 ST JEAN ST	41477	208769	250246
MACCREADY, MARY		THORNDIKE POND RD	39204	0	39204
MACCREADY, MARY		17 THORNDIKE POND RD	66670	309699	376369
MACFARQUHAR, RODERICK L		171 THORNDIKE POND RD	108561	423400	531961
MACIE, KELVIN J	MACIE, SHEILA J	135 FITZWILLIAM RD	62073	212050	274123
MACISAAC TRUST, PATRICIA H	MACISAAC, DONALD A	19 STONY BROOK RD	115304	257174	372478
MACKENZIE RE HOLDINGS I LP	, -	196 GILSON RD	441970	300553	742523
MACKERCHAR, SANDRA		49 LORD VIEW DR	77701	195551	273252
MACKEY, ANSELM R	MACKEY, ROBIN A	37 STRATTON RD	50090	132603	182693
MADIGAN, EDWARD	MADIGAN, DEBORAH S	554 GILMORE POND RD	228634	154533	383167
MADISON, DAVLD L	MOORE, ANDREA M	16 PARADISE LN	49615	125565	175180
MAGLIACANE, JAMES F	MAGLIANCANE, DOREEN Y	29 LEHTINEN RD	63258	133738	196996
MAGOUN, THEODORE R	MAGOUN, JANET S	375 THORNDIKE POND RD	434935	120420	555355
MAGOUN, MICHAEL F	MAGOON, JANET S MAHON, MARIE	46 LAKEWOOD DR	67797	120420	189103
MAHONEY, SCOTT P	MAHONEY, ROBYN E	109 MICHIGAN RD	57965	206451	264416
MAILLET, DAVID J	MARIONET, ROBTN E MAILLET, CATHERINE M	6 WHEELER ST	48830	94055	142885
MAILLET, DAVID J MAKI FAMILY TRUST		33 HILLCREST RD			215814
	MAKI TRUSTEE ELEANOR L		63960	151854	
MAKI TRUSTEE, ARTHUR P	MAKI TRUSTEE, ELEANOR H	750 GILMORE POND RD	67374	134359	201733
MAKI, PETER	MAKI, CATHY	752 GILMORE POND RD	77099	113380	190479

Owner's Name	roperty invento	Total Assessed	Total Assessed	otal Assessed	
	Co_grantee's Name	Location	Land Value	Improvements	Parcel Value
MANLEY, JOSHUA T	MANLEY, KORRI L	32 NELSON CIR	56592	119372	175964
MANN, LOUIE A	GEDENBERG, SANDRA J	13 OAK ST	41460	109531	150991
		81 FOREST PARK	41460	51208	
MANNERS, JAMES J MANNING REVOC TRUST, JOSEPH P	MANNERS, DORIS M	9 BRADLEY CT	56592	117374	51208 173966
			66367	62217	128584
MANONI, DENNIS S	MANONI, JACQUELINE V	568 DUBLIN RD			467622
MANSFIELD ET AL, FREDERICK L	MANSFIELD, RICHARD	598 DUBLIN RD	410583	57039	
		415 SQUANTUM RD	62103	439969 140244	502072
		425 SQUANTUM RD	70713	432998	210957
MAPLE MILLS LLC		443 SQUANTUM RD	62073		495071
	KEIS, JOHN	31 CHARLONNE ST	46653	86961	133614
MARAY, PAUL A	MARAY, LINDA	57 WEBSTER ST	39307	61359	100666
MAROIS, PAUL R		24 ADAMS ST	41281	150950	192231
MARRO JR, FRANK H	MARRO, LORRAINE C	7 DIONNE ST	39576	77142	116718
MARRO, ANTHONY E	MARRO, ALISON	732 NORTH ST	60984	162150	223134
	MARROTTE, BARBARA A	214 CRESTVIEW DR	63267	119942	183209
MARROTTE, PHILLIP J		55 TYLER HILL RD	66119	279265	345384
MARROTTE, RONALD		123 INGALLS RD	63600	126743	190343
MARSHALL II, GERALD F	MARSHALL, JANIE D	32 CONTOOCOOK AVE	57935	147593	205528
MARSHALL, DANIEL P		10 STRATTON RD	40440	141512	181952
MARSHALL, EUGENE R	MARSHALL, EILEEN	11 LIBBY CT	48025	100770	148795
MARSHALL, FREDERICK	MARSHALL, THERESA	35 COBURN WAY	0	170106	170106
MARSON, JAMES W		12 WOLFS WAY	62081	217215	279296
MARTIN, ERIC L		17 CHARLONNE ST	48368	101994	150362
MARTIN, KATHERINE A	CORCORAN, AARON	67 MILLIKEN RD	64453	173159	237612
MARTIN, KEITH W	MARTIN, MELANIE R	112 SQUANTUM RD	48429	115146	163575
MARTIN, LANCE H	MARTIN, PAMELA	11 FORCIER WAY	49702	72147	121849
MARTIN, PETER		31 TYLER HILL RD	49615	77924	127539
MARTIN, THOMAS E	MARTIN, DEBORAH T	366 RIVER ST	67669	134345	202014
MARTINO, CHRISTIAN L	MARTINO, SONYA	9 SKYLINE DR	78313	150513	228826
MARTUS, SHIRLEY M		70 HOWARD HILL RD	53930	104670	158600
MARVIN, CHARLES B	MARVIN, MARY JO V	21 THORNDIKE POND RD	66130	288831	354961
MASSIN TRUST, F & E	MASSIN TRUSTEE, CHARLES G	BRIGHAM RD REAR	5391	0	5391
MASSIN TRUST, F & E	MASSIN TRUSTEE, CHARLES G	SANDERS RD	3937	0	3937
MATTHESON, RONALD L	MATTHESON, KRISTIN L	50 GILMORE POND RD	48500	92508	141008
MAY, DAN D	MAY, LINDA L	115 SAWTELLE RD	55966	79726	135692
MAZEJKA, ROBIN A		125 MICHIGAN RD	58382	132248	190630
MCANENEY, LAURIE J	PIBUS, JOAN G	16 AETNA ST	47173	120724	167897
MCCARROLL, DANIEL J	MCCARROLL, CRISTY JEAN	13 COOLIDGE ST	48579	146730	195309
MCCARTHY, CHARLOTTE A		112 STRATTON RD	48128	82399	130527
MCCARTHY, JOHN W	MCCARTHY, PATRICIA A	133 SQUANTUM RD	49161	127921	177082
MCCARTHY, MICHAEL L	MCCARTHY, MARY S	18 CRESTVIEW DR	67033	127953	194986
MCCARTHY, MICHAEL L	MCCARTHY, MARY S	115 OLD COUNTY RD	78565	240877	319442
MCCARTHY, MICHAEL L		19 TURNPIKE RD	67406	81241	148647
MCCONNELL, FRANCIS	MCCONNELL, DONNA	53 PROSPECT ST	58325	145409	203734
MCCONNELL, SHANON	, -	14 SARA DR	82764	150631	233395
MCDANIEL, HARRY M	MCDANIEL, GRETEL B	4 ST JEAN ST	41172	101523	142695
MCDERMOTT, JODY L	- , -	36 OAK ST	41172	105027	146199
MCDONALD, BRIAN C	MCDONALD, MELANIE R	45 NORTH ST	50240	144796	195036
MCDONALD, CHARLES E	MCDONALD, TERRY J	85 MICHIGAN RD	57935	113125	171060
MCDONALDS, CORPORATION	JOSPEH P RUSCITO/RUSCITO MGMT	85 PETERBOROUGH ST	0	370584	370584
MCGINNIS REV TRUST. PHYLLIS F		298 GREAT RD	89374	237655	327029
MCGINNIS, PHYLLIS F	MCGINNIS JR, WILLARD E	GREAT RD	1128	0	1128
MCGONAGLE JR, WILLIAM H	MCGONAGLE, JULIE A	95 LORD VIEW DR	77341	187848	265189
MCGOWAGEL JR, WILLIAM TH MCGOWAN REV TRUST, PETER M		533 THORNDIKE POND RD	90989	151550	242539
MCGREAL, STEPHEN P		89 HIGHLAND AVE	64205	201385	265590
MCGURTY, JOHN C		4 CHRISTIAN CT	32759	201385	300549
MCKELVIE REV TRUST, PERRYLIN R		16 FROST POND RD	179514	311424	490938
MCKENZIE, WILLIAM R	MCKEE. DEBORAH	175 HADLEY RD	66433	292359	358792
WUNLINZIE, WILLIAWI R		1/3 HADLET KD	00433	292309	330792

	Property Inven				
Owner's Name	Co_grantee's Name	Location	Total Assessed Land Value	Total Assessed Improvements	Total Assessed Parcel Value
MCLAUGHLIN, ERIC K	TINKLEMAN, MELISSA H	74 SQUANTUM RD	48128	96692	144820
MCLAUGHLIN, SCOTT A	MCLAUGHLIN, CYNTHIA L	31 WINDING BROOK RD	53579	172896	226475
MCLEAN REV TRUST, DAVID AND LESLIE	, .	47 RED GATE RD	64033	324534	388567
MCNAMARA, ANDREA R		26 LAKEWOOD DR	57965	131783	189748
MCNAMARA, KURT		8 OAK ST	39799	107603	147402
MCNAMARA, NICHOLAS H	MCNAMARA, JENNIFER J	11 WHITE RD	40249	67795	108044
MCNEAR, SONJIA R		84 RIVER ST	41113	166354	207467
MCQUEEN, JAMES T	MCQUEEN, ELEANOR D	43 TOWN FARM RD	92403	115810	208213
MCWAY TRUST		15 WINDY FIELDS LN	48344	159118	207462
MEADOW LEDGE IRREVOCABLE TRUST	% LAWRENCE GARDNER	1 MAIN ST	73757	294526	368283
MEADOW LEDGE IRREVOCABLE TRUST	% LAWRENCE GARDNER	47 PETERBOROUGH ST	69415	108598	178013
MEEHAN, THOMAS J	MEEHAN, DOROTHY H	340 WOODBOUND RD	58309	122974	181283
MEIER, LOUISE E		7 TROY RD	73509	116180	189689
MEINSMA, JOHN L	MEINSMA, BARBARA J	786 NORTH ST	70453	205869	276322
MEINSMA, JOHN L	MEINSMA, BARBARA J	788 NORTH ST	76183	21866	98049
MELUS, FONTAINE		111 GILMORE POND RD	53773	105601	159374
MELZER, ROBERT M		33 POINT RD	363811	310823	674634
MELZER, ROBERT M		THORNDIKE POND RD	45104	010020	45104
MENJIVAR, JOSE	BLANCO, MARIA	8 CARMELLA DR	57965	125149	183114
MERRELL, EDWARD J	MERRELL, MARY D	100 MAIN ST	41430		152102
MERRIGAN, JOHN A	MENNELL, MART D	161 SHERWOOD LN	79388	202551	281939
MERRILL, GORDON C	MERRILL, CAROLYN F	18 COLTON DR	0		152931
MERTZIC BENJAMIN J	MERTZIC ERIN T	15 LETOURNEAU DR	48579	137534	186113
MEUSE, MICHAEL A	MEUSE, MARY	21 STRATTON RD	39117	152950	192067
MEYERS, STEPHEN C	MEYERS, AMY REAGLE	398 MOUNTAIN RD	106166	582187	688353
MICHELE REV TRUST, KATHERINE L	MICHELE REV TRUST, ROBERT C	GILMORE POND RD	4	0	4
MICHELE REV TRUST, KATHERINE L	MICHELE REV TRUST, ROBERT C	8-18 INGALLS RD	2101	0	2101
	MICHELE REV TRUST, ROBERT C		124883	724567	849450
MICHELE REV TRUST, KATHERINE L MICHELE REV. TRUST, KATHERINE L	MICHELE REV. TRUST, ROBERT C	26 INGALLS RD INGALLS RD	4795	11930	16725
MIESO JR TRUST, FRANK A	MIESO TRUST, SUZANNE	340 NUTTING RD	87324	302515	389839
	MIESO TRUST, SUZANNE		39520		
		14 SCHOOL ST	0	180506 19194	220026 19194
MILES, ARTHUR W	MILLAR DIANE	5 FOREST PARK	79176		95118
	MILLAR, DIANE	73 TROTTING PARK RD			
MILLER TRUST OF 3/88, CLARK W			7945		7945
MILLER TRUST OF 3/88, CLARK W		78 COBLEIGH HILL RD	79357	106294	185651
MILLER, CAROL		11 WHEELER ST	48221	85997	134218
MILLER, GLENN T		243 INGALLS RD	63733	207856	271589
MILLER, LARRY D	MILLER, JOYCE	258 NORTH ST	56206 62603	159735	215941
MILLER, LARRY D	MILLER, JOYCE	261 NORTH ST		351028	413631
MILLER, RANDY G		GREAT RD	66113		66113
MILLER, RANDY G		255 MAIN ST	63035	235071	298106
MILLER, RAYMOND E	MILLER, LISA A	169 LEHTINEN RD	53772		204522
MILLER, ROBERT L		27 PINECREST RD	49220	39607	88827
MILLER, TERRY	MILLER, DIANA H	55 PROSPECT ST	48579	130808	179387
MILLER, VERNON D		17 HATHORN RD	58663	95460	154123
MILLIPORE CORP	% A/P; MAIL STOP HQAP	11 PRESCOTT RD	705025	5724293	6429318
MILLIPORE CORPORATION		EASTWOOD DR	111519		111519
MILLS JR, ARTHUR W	MILLS, CATHY J	8 AMBOY CIR	54916	116645	171561
MINTEER REVOC TRUST, STEPHANIE J		194 MOUNTAIN RD	68935		377754
MINTEER, JOHN F		MOUNTAIN RD	4416		4416
MINTEER, JOHN F		MOUNTAIN RD	1290	0	1290
MITCHELL FAM REV TRUST, BONNIE G		7 PARSONS LN	65801	161082	226883
MITCHELL IRREV. TRUST, HILDA J		407 MOUNTAIN RD	154075		354092
MITCHELL JR, WILLIAM H		PRESCOTT RD	24503		24503
MITCHELL JR, WILLIAM H		137 PRESCOTT RD	66329	242049	308378
MITCHELL, ALICE A		21 COBURN WAY	0		165988
MITCHELL, BRIAN D	MITCHELL, SARAH B	20 BRENDAN LN	50180		169316
MITCHELL, EVELYN J		116 FOREST PARK	0	46418	46418

	Property inventory - real 2006		Total Assassed	d Total Assessed Total Assesse		
Owner's Name	Co_grantee's Name	Location	Land Value		Parcel Value	
MITCHELL, LAUREN		GREAT RD	4895	0	4895	
MITCHELL, LAUREN		GREAT RD	595	0	595	
MITCHELL, LAUREN		MOUNTAIN RD	44	0	44	
MITCHELL, LAUREN		315 MOUNTAIN RD	77	0	77	
MITCHELL, LAUREN		315 MOUNTAIN RD	82733	323691	406424	
MITCHELL, MAXIMILLIAN J		265 MOUNTAIN RD	58660	128706	187366	
MITCHELL, ROBERT J	MITCHELL, SHIRLEY A	3 DUSTIN LN	0	159923	159923	
MOECKEL, KARL M		75 PETERBOROUGH ST	33915	156246	190161	
MOELLER, LAWRENCE A	MOELLER, LINDA K	36 LAKEWOOD DR	60714	154874	215588	
MONADNOCK CHRISTIAN CONFERENCE		DUBLIN RD	1911	0	1911	
MONADNOCK CHRISTIAN CONFERENCE		DUBLIN RD	135	0	135	
MONADNOCK CHRISTIAN CONFERENCE		DUBLIN RD	131	0	131	
MONADNOCK CHRISTIAN CONFERENCE		DUBLIN RD	230400	36230	266630	
MONADNOCK CHRISTIAN CONFERENCE		DUBLIN RD	98315	1236	99551	
MONADNOCK CHRISTIAN CONFERENCE		257 DUBLIN RD	115357	2152728	2268085	
MONADNOCK CHRISTIAN CONFERENCE		26 OLD KEENE RD	71587	134794	206381	
MONADNOCK CHRISTIAN CONFERENCE		26 POOLE RD	139259	19350	158609	
MONADNOCK CONSERVANCY		FITZWILLIAM RD	7200	0	7200	
MONADNOCK DEVELOPMENTAL SERV		36 LACY RD	73517	170659	244176	
MONADNOCK DISPOSAL SERVICE INC		FITZGERALD DR	112227	0	112227	
MONADNOCK DISPOSAL SRVC, INC		OLD SHARON RD	34095	0	34095	
MONADNOCK DISPOSAL SRVC, INC		101 OLD SHARON RD	88715	503737	592452	
MONADNOCK LLC		463 THORNDIKE POND RD	419463	387352	806815	
MONADNOCK MANAGEMENT INC		53 NORTH ST	43691	107301	150992	
MONADNOCK MONTHLY MEETING	RELIGIOUS SOCIETY OF FRIENDS	3 DAVIDSON RD	69883	312170	382053	
MONADNOCK PROPERTIES INC	RELIGIOUS COOLETT OF TRIENDS	18 PETERBOROUGH ST	34007	274968	308975	
MONADNOCK PROPERTIES LLC		20 PETERBOROUGH ST	0	0	0	
MONETTE, DAVID R	MONETTE, DAVID B	64 FOREST PARK	0	30800	30800	
MONOMONAC EQUITIES LLC		9 BLAKE ST	72460	105350	177810	
MOOR-VU, LLC		53 TROTTING PARK RD	21432	24643	46075	
MOORE JR, JOHN H	MOORE, DOROTHY A	104 FOREST PARK	0	40290	40290	
MOORE PIKE LLC	% MAARCIA M DESROSIERS	31-44 MOORE PIKE	233596	362270	595866	
MOORE, CHARLES E		143 HADLEY RD	64033	80869	144902	
MOORE, DENNIS R	MOORE, ELIZABETH C	33 COBURN WAY	0	165140	165140	
MOORE, JAMES C	HANSON JOHN A	FITCH RD	6930	0	6930	
MOORE, JAMES C	HANSON JOHN A	67 FITCH RD	495	0	495	
MOORE, JAMES C	HANSON JOHN A	77 FITCH RD	578	0	578	
MOORE, JAMES C	HANSON JOHN A	78 FITCH RD	1017	0	1017	
MOORE, JAMES C	HANSON JOHN A	103 FITCH RD	638	0	638	
MOORE, JAMES C	MOORE, JEANNELLE F	18 LIBBY CT	49114	115721	164835	
MOORE, JAMES C	MOORE, JEANNELLE F	24 LIBBY CT	49114	161464	210578	
MOORE, JAMES C	MOORE, JEANNELLE F	25 LIBBY CT	49424	113121	162545	
MOORE, JAMES C	MOORE, JEANNELLE F	27 LIBBY CT	49763	122786	172549	
MOORE, JAMES C	MOORE, JEANNELLE F	28 LIBBY CT	49397	173358	222755	
MOORE, JAMES C	HANSON, JOHN A	PETERBOROUGH ST	1309	0	1309	
MOORE, JAMES C	HANSON, JOHN A	305 PETERBOROUGH ST	1301	0	1303	
MOORE, RUBY M	MOORE, MICHAEL R	7 BIRCH ST	39989	78660	118649	
MORAN, LINDA		296 TURNPIKE RD	62825	101255	164080	
MOREAU, KATHLEEN J		102 NORTH ST	49730	103435	153165	
MORELLO, GARY J	MORELLO, CINDY F	46 HEATH RD	80608	176647	257255	
MORIARTY ET AL, CAROL C		TROTTING PARK RD	57324	10600	67924	
MORIARTY ET AL, CAROL C		79 TROTTING PARK RD	98271	195559	293830	
MORIARTY ET AL, CAROL C		83 TROTTING PARK RD	102681	98629	293830 201310	
MORIARTY ET AL, CAROL C MORIARTY, JOHN J	MORIARTY, CAROL C	70 TROTTING PARK RD	60688	85183	145871	
MORIARIT, JOHN J MORIN, ERIC	MORIARTY, CAROL C	14 OAK ST	40440	114715	145871	
MORIN, PAUL	% MORIN, BENNETTE M % MORIN, ROLAND L AND MARY L	159 PROCTOR RD	40440 97827	188987	286814	
MORLEY, BRUCE A	/ WORIN, NOLAND LAND WART L					
		320 MAIN ST				
MORMANDO, JAMES J	MORMANDO, REBECCA	320 MAIN ST 64 WITT HILL RD	68380 71950	142158 144006	210538 215956	

	Property Inventory - Year 2008					
Owner's Name	Co_grantee's Name	Location		Total Assessed Improvements		
MORRIS, ALAN A	MORRIS, KAREN M	37 SQUANTUM RD	55220	67457	122677	
MORRISON, ELLIOT	MORRISON, JANICE L	23 FOREST PARK	0	34297	34297	
MORSE, PAMELA J	MORSE, RANDALL H	54 HARKNESS RD	74170	228260	302430	
MORSS, AMY R		315 SQUANTUM RD	49114	69005	118119	
MOULTON, PHYLLIS M	MOULTON, LYNNE G	106 FOREST PARK	0	35730	35730	
MOUNTAIN RD ESTATES ASSOC		MOUNTAIN RD	2139	9750	11889	
MOUNTAIN ROAD REALTY TRUST		MOUNTAIN RD	62362	0	62362	
MOUSSEAU, JOHN R	MOUSSEAU, KATHIE L	29 NUTTING RD	49460	96367	145827	
MOYLE JR TRUST, WILLIAM D		230 SQUANTUM RD	102081	108250	210331	
MTD RENTAL PROPERTIES LLC		13 GILMORE POND RD	49153	328765	377918	
MTD RENTAL PROPERTIES LLC		14 GILMORE POND RD	49867	501794	551661	
MUHONEN, RAYMOND A		241 INGALLS RD	70393	89591	159984	
MUNGOVAN, WILLIAM C	MUNGOVAN, NANCY E	51 DARCIE DR	61715	116230	177945	
MUNROE, CAROL ANN	MUNROE, CHARLES H	22 GOODNOW ST	29727	85808	115535	
MURPHY, DAVID J	MURPHY, MARCIA M	298 SANDERS RD	29451	136000	165451	
MURPHY, DAVID J	MURPHY, MARCIA M	101 TURNER RD	30830		47374	
MURPHY, JAMES	MURPHY, CANDACE C	32 COBURN WAY	0		167200	
MURPHY, JAMES R	MURPHY KATHERINE A	31 FIRST TAVERN RD	71780		240337	
MURRAY, THOMAS A	MURRAY, VICTORIA J	363 WOODBOUND RD	85098		369464	
MYOTT, DAVID E	MYOTT, REBECCA A	14 BOURGEOIS ST	31295		66013	
NAAS, CAROL R	MIGH, REBECCA A	26 NELSON CIR	57499		181822	
NADEAU, KAREN L		28 THORNDIKE POND RD	67220		228286	
NATIONAL CITY BANK OF INDIANA		44 STRATTON RD	46653		149559	
NATURE CONCERVANCY OF NH, THE		WHITTEMORE ISLAND	40055			
,	C/O ROSENFELD		62802		65452	
NAUGHTON, KATHERINE S NAZZARO. RICHARD A		69 BIXLER WAY				
- / -	NAZZARO, MARGARET S	36 HEATH RD	77068		259546	
NEAL, THOMAS E		286 SQUANTUM RD	47791	92172		
NEILSON, SANDRA E	% JAMES, SANDRA	123 NUTTING RD	50960	117321	168281	
NELSON, DANIEL	NELSON, NANCY	8 RIVER ST	21739		85058	
NELSON, DANIEL J	NELSON, NANCY S	24 MAIN ST	69979		313319	
NELSON, DONALD E	NELSON, JEAN H	37 MELISSA CR	0		162530	
NERO, JASON J	NERO, KARA A	70 THORNDIKE POND RD	105101	99324	204425	
NEW ENGLAND FORESTRY		BULLARD RD	238713			
NEW ENGLAND FORESTRY		SANDY LN	163483			
NEW ENGLAND FORESTRY		SANDY LN	400707	0	400707	
NEW ENGLAND WOOD PELLET, LLC		141 OLD SHARON RD	169774		1999428	
NEW HAMPSHIRE, STATE OF		BLAKE ST	75046		85446	
NEW HAMPSHIRE, STATE OF		DUBLIN RD	60418			
NEW HAMPSHIRE, STATE OF		585 DUBLIN RD	622952		648142	
NEW HAMPSHIRE, STATE OF		HALFWAY HOUSE RD	148858			
NEW HAMPSHIRE, STATE OF		HALFWAY HOUSE RD REAR	86980			
NEW HAMPSHIRE, STATE OF		MOUNTAIN RD	162000	0		
NEW HAMPSHIRE, STATE OF		PETERBOROUGH ST	4200			
NEW HAMPSHIRE, STATE OF		POOLE RESERVATION	972565	193253	1165818	
NEW HAMPSHIRE, STATE OF		STRATTON RD	14976			
NEW HAMPSHIRE, STATE OF		THORNDIKE POND RD	239220	0	239220	
NEW HAMPSHIRE, STATE OF	DEPT OF RESOURCES AND ECON DEV	782 MOUNTAIN RD	54142	20465	74607	
NEW HAMPSIRE, STATE OF		PETERBOROUGH ST	17385	0	17385	
NEWMAN, BRANDIE	SWEETLAND, STEPHEN J	16 BRENDAN LN	50360	106624	156984	
NEWTON, MICHAEL B	NEWTON, REBECCA J	35 TYLER HILL RD	49738	138540	188278	
NEXTEL COMMUNICATIONS OF	THE ATLANTIC INC	365 TURNPIKE ROAD	0	111345	111345	
NEYENS, MICHAEL J	NEYENS, MARY M	195 CRESTVIEW DR	81986	264979	346965	
NH CATHOLIC CHARITIES INC		20 PLANTATION DR	132066	2197106	2329172	
NHRJ LLC		262 MOUNTAIN RD	60017		108840	
NICHOLAS II, GLENN A	NICHOLAS, KATHLEEN M	3 JUNIPER ST	39913			
NICHOLS, SALLY ANN	DILLON, MARGARET BATCHELDER	48 BULLARD RD	0			
NIEMELA, ALVAH W	· -	LACY RD	2188			
NIEMELA, JARED R	NIEMELA, MELINDA	668 GILMORE POND RD	57281	116978		
NIEMELA, JARED R	NIEMELA, MELINDA	668 GILMORE POND RD	57281	116978	1742	

				Total Assessed Total Asses	
Owner's Name	Co_grantee's Name	Location	Land Value	Improvements	Parcel Value
NIEMELA, KYLE	NIEMELA, STEPHANIE	LACY RD	135	0	135
NIEMELA, KYLE	NIEMELA, STEPHANIE	LACY RD	2621	0	2621
NIEMELA, KYLE	NIEMELA, STEPHANIE	LACY RD	3060	0	3060
NIEMELA, KYLE	NIEMELA, STEPHANIE	118 LACY RD	70145	231606	301751
NIEMELA, MARK A		72 NUTTING RD	57935	144011	201946
NIEMI, JOHN D	HENDERSHOTT, LISA	28 HOWARD HILL RD	48920	155295	204215
NINETEEN STRATTON LLP		19 STRATTON RD	46380	0	46380
NINETEEN STRATTON, LLP		STRATTON RD	23097	65	23162
NISKALA SR, BRUCE A	NISKALA, PATRICIA	62 NORTH ST	48613	96561	145174
NISKALA, EDWARD V	NISKALA, ANN L	4 JENNIFER LN	58025	164387	222412
NISKALA, GWENDOLYN	,	290 SQUANTUM RD	46488	91518	138006
NIXON, DENNIS WILLIAM	NIXON, PAMELA ANNE	47 TURNPIKE RD	40249	97049	137298
NOBLE JR, JOHN	-)	GAP MOUNTAIN RD	2550	0	2550
NOBLE, GEORGE	NOBLE, CHRIS	GAP MOUNTAIN RD	2250	0	2250
NOBLE, GEORGE	NOBLE, CHRIS	OLD COUNTY RD(REAR)	9150	0	9150
NOMAST, LLC		379 MAIN ST	71490	341191	412681
NORMANDIN, ZACHARY S	NORMANDIN, KATHLEEN E	33 PERRY RD	51321	183089	234410
NORTHERN NEW ENGLAND TELEPHONE OPERATION		16 RIVER ST	66926	98608	165534
NORTON, LAURA		7 DUSTIN LN	000020	154592	154592
NORTON, SUE J		123 CRESTVIEW DR	91613	200364	291977
NORWOOD, BARBARA		8 GROVE ST	41164	146682	187846
NORWOOD, JEANNE ANN		47 WEBSTER ST	39913	48363	88276
NYE, DAVID J	NYE, CARRIE	113 MICHIGAN RD	57935	137630	195565
O'DONNELL, JOAN C	NTE, GARRIE	59 FOREST PARK	0/305	29164	29164
O'NEIL, DAVID B	O'NEIL, ESTELLE S	91 PETERBOROUGH ST	40666	92483	133149
O'NEIL, JOHN	UNEIL, LOTELLE S	44 NELSON CIR	40000 48429	126002	174431
		44 NELSON CIR 41 PROSPECT ST			
	O'NEIL, MICHAEL D ONEILL, ELIZABETH J	97 LACY RD	48613	94805 125541	143418 185126
		8 LINDEN ST	59585		
OCONNOR, SHAUN J	ARD-OCONNOR, JAHNNIE K		41399	84565	125964
OGERT, AMY J	OGERT, WILLIAM J	514 DUBLIN RD	84068	127162	211230
OLDS, DEWEY	OLDS, KAREN T	69 PROSPECT ST	48579	125667	174246
OLFENE PROPERTIES LLC	STRICKHOLM TRUST, PHYLLIS H	290 TURNPIKE RD	63239	184820	248059
	OLIVER, SUZANNE L	10 MEETINGHOUSE RD	67990	329925	397915
OLSON SR REVOC. TRUST	OLSON SR, RICHARD H	7 SCHOOL ST	40928	147476	188404
OLSON, ERIC R		60 DEAN FARM RD	64033	225598	289631
OLSON, SHERRY LEE	OLSON, PETER A	300 NORTH ST	58545	156395	214940
ONEILL, JAMES L		171 DEAN FARM RD	89243	208611	297854
ONORATI, NANCY M	BLOOD, MATTHEW R	22 ADAMS ST	41034	84617	125651
ONORATI, NANCY M	ONORATI, DAVID B	26 ADAMS ST	40343	114613	154956
ORK, RETH	HEANG, LUN	22 CONTOOCOOK AVE	48500	85053	133553
OROURKE, MARY		35 WINDY FIELDS LN	49370	161628	210998
OSGOOD, KEVIN F		41 DUBLIN RD	104427	152274	256701
OSGOOD, MICHAELE SHEARER		763 GILMORE POND RD	109521	114485	224006
OSWALT, DAWN L		43 PROSPECT ST	62363	165754	228117
OUELLETTE JUDY L		33 NELSON CIR	56722	114264	170986
OUELLETTE, CHARLES E	OUELLETTE, DONNA L	20 FIRST TAVERN RD	58479	98168	156647
OUELLETTE, ELMO E		72 STRATTON RD	48178	104533	152711
OUELLETTE, MICHELE	OUELLETTE, PHILIP J	68 STRATTON RD	48482	165321	213803
OUELLETTE, PAUL R	HANSON, SANDRA L	52 FOREST PARK	0	30089	30089
OUELLETTE, RICHARD	OUELLETTE LINDA	4 HOWARD HILL RD	48890	101595	150485
OUELLETTE, TERRY A	OUELLETTE, JUDY C	23 SQUANTUM RD	50450	110331	160781
OWEN, VALERIE		13 FOREST PARK	0	18053	18053
OYSTERCATCHER TRUST	% STUART DAVIDSON	THORNDIKE POND RD	232869	0	232869
OYSTERCATCHER TRUST	% STUART DAVIDSON	346 THORNDIKE POND RD	91216	52149	143365
P & G FAMILY TRUST	% JOHN MORIN ET AL	47 HOWARD HILL RD	207663	1093364	1301027
PADENI, DAVID	PICKARD, LORNA M	22 LORNAS LN	73537	143475	217012
,	% B GREGORY	227 MOUNTAIN RD	79123	227052	306175
PALACHE LAND TRUST	% D GREGORI		10120		

Owner's Name	Property live	hassess A letaT	Total Assessed	hassess letoT	
	Co_grantee's Name	Location	Land Value		Parcel Value
PALMER TRUSTEE, PRISCILLA G	PALMER TRUSTEE, CHARLES	258 GILMORE POND RD	288974	244346	533320
	,	6 BLAKE ST	48299	108923	157222
PANAGIOTES, ARTHUR G	PANAGIOTES, ANTHONY V				
PANAGIOTES, MICHAEL G		104 FITCH RD	82509	253654	336163
PANAGOITES, ARTHUR G	PANAGOITES, ANTHONY	BLAKE ST	34771	2600	37371
PAPPAS, ARTHUR F	PAPPAS, MARTHA R	121 MCCOY RD	113094	431434	544528
PAPPAS, ARTHUR M	PAPPAS, MARTHA R	GIBBS RD	4350	0	4350
PAQUETTE, DIANE E	PAQUETTE, ROBERT JOSEPH	10 CHARLONNE ST	48575	101277	149852
PAQUETTE, PHILIP C	PAQUETTE, SANDRA L	30 SARA DR	83583	132251	215834
PARADISE, ALFRED R	MINER, ELSIE	185 RIVER ST	41244	86505	127749
PARADISE, ALFRED R	MINER, ELSIE	187 RIVER ST	0	5507	5507
PARADISE, JOHN A	PARADISE, BRENDA L	59 WEBSTER ST	41262	103594	144856
PARDOE, GUY E		16 CHARLONNE ST	47046	58097	105143
PARENT, ELIZABETH	PARENT, LORRAINE	11 HARLING ST	57886	98550	156436
PARENT, LUCILLE A		6 BIRCH ST	39913	80370	120283
PARKER, KENNETH P		450 SQUANTUM RD	56672	92173	148845
PARKER, PATRICK S	PARKER, BRANDEE R	40 FITZWILLIAM RD	86038	129353	215391
PARKERSON, JONATHAN J	PARKERSON, SHEILLA L	14 COOLIDGE ST	48457	144107	192564
PARKS, SCOTT A	PARKS, MIA C	12 BROOK ST	40343	115457	155800
PARLEE FAMILY TRUST, CHARLENE		30 TURNPIKE RD	68647	170527	239174
PARRY FAMILY REVOC. TRUST		198 BRYANT RD	75088	157257	232345
PARSONS TRUST, MARY HRONES		53 TROTTING PARK RD	21432	24643	46075
PAT PROPERTIES LLC		95 PERRY RD	51274	24043	51274
PAT PROPERTIES LLC		105 PERRY RD	52481	0	52481
	PATTEN, JUDY L	26 SHERWOOD LN	85857	220078	305935
PAYSON 1997 IRREV TRUST, MARY R		10 THORNDIKE POND RD	74503	213671	288174
PEAHL, ERIC C		7 HARRIET LN	57761	75884	133645
PEARD JR, JOHN M	PEARD, CYNTHIA M	84 NUTTING RD	48429	81421	129850
PEARD PROPERTIES LLC		12 RIVER ST	82049	239281	321330
PEARD PROPERTIES LLC		17 SCHOOL ST	41127	112507	153634
PEARD SR FAM REV TST, JOHN M		260 GREAT RD	63609	262023	325632
PEARD SR FAM REV TST, JOHN M		262 GREAT RD	102871	357175	460046
PEARD SR FAMILY REV TRUST, JOHN M	PEARD SR TRUSTEE, JOHN M	WITT HILL RD	5076	0	5076
PEARD SR FAMILY TRUST, JOHN M		WITT HILL RD	360	0	360
PEARD SR FAMILY TRUST, JOHN M		WITT HILL RD	360	0	360
PEARD SR, JOHN M		51 FITZGERALD DR	126456	254010	380466
PEARD SR, JOHN M	PEARD, LAUREN	25 MAIN ST	70000	89451	159451
PEARD SR, JOHN M	PEARD, LAUREN A	61 NUTTING RD	58820	170184	229004
PEARD, JOHN M		85 FITCH RD	93532	0	93532
PEARD, LAUREN A		13 ROWLEY CIR	56897	148234	205131
PEARD, MATTHEW J	PEARD, CHARMAINE D	43 DARCIE DR	57935	133134	191069
PEARSON QUALIFIED TRUST, CATHERINE A		27 POINT RD	333234	142113	475347
PECOR, FRANKLIN	PECOR ROSELYN	38 FOREST PARK	0	23116	23116
PEDERSEN REV TRUST, ELENORA		7 PIPER LN	52690	167157	219847
PEDERSEN, RONALD E		332 NORTH ST	70990	163226	234216
PEDERSEN, RUSSELL	PEDERSEN, ROSE	353 DUBLIN RD	83288	142675	225963
PEDOTT, RICHARD C	PEDOTT, CHRISTINE N	27 THORNDIKE POND RD	66550	273174	339724
PELISSIER SR, CLIFTON G	PELISSIER, DEBRA S	44 SAWTELLE RD	56280	220452	276732
PELKEY FAMILY TRUST, STEPHEN T	TEEISSIEN, DEBINAS	316 NUTTING RD	103191	508736	611927
		25 CHARLONNE ST #3	0		140958
PELKEY SR, ORIS P	MCDONALD, PENNY L	18 PINE ST	40577	81330	121907
PELKEY, ROBERT A	PELKEY REBECCA A	23 PARK VIEW LN	49005	45545	94550
PELKEY, ROBIN A		40 PROSPECT ST	47202		154150
PELLETIER, ANGELA M	PELLETIER, SCOTT B	532 NORTH ST	65803	107021	172824
PELLETIER, BRUCE A	PELLETIER, CHERYL	9 FORCIER WAY	47965	88704	136669
PELLETIER, BRUCE A		48 HOWARD HILL RD	54886	107322	162208
PELLETIER, BRUCE A		105 PETERBOROUGH ST	88440	223282	311722
PELLETIER, EDNA M		60 FOREST PARK	0	35052	35052
PENDLETON, DARIN T	PENDLETON, SHARI L	730 NORTH ST	70873	191831	262704

			Total Assessed	Total Assessed Total Assesse	
Owner's Name	Co_grantee's Name	Location		Improvements	Parcel Value
		168 INGALLS RD	74057	76004	140070
PENICK, JOSH D	LICKS, SANDRA A		71857	76221	148078
PENNY, PHILIP L	PENNY, LISA M	90 GILSON RD	333234	210906	544140
PERKINS, SCOTT	PERKINS, VICKI L	33 SARA DR	90599	186711	277310
PERO, STEPHEN M	PERO, DEBRA L	43 NUTTING RD	52820	124130	176950
PERREAULT, ROGER	PERREAULT, DONNA	110 FOREST PARK	0	31541	31541
PERRY, SHELDON R		306 MAIN ST	57450	126821	184271
PETERBOROUGH SAVINGS BANK	% CHITTENDON BANK	PETERBOROUGH ST	0	24000	24000
PETERBOROUGH SAVINGS BANK	% CHITTENDON BANK	62 PETERBOROUGH ST	87210	306166	393376
PETERSON, MARK	PETERSON, BEVERLY A	329 WOODBOUND RD	92196	220182	312378
PETERSON, R GLEN	PETERSON, SUSAN A	16 LIBBY CT	49924	126887	176811
PETERSON, THOMAS E		17 BALDWIN RD	39544	89258	128802
PETRY PATRICE A		87 HIGHLAND AVE	67805	195462	263267
PETTY, DAVID W	PETTY, LENA L	25 CRESTVIEW DR	59982	126069	186051
PFEIFFER, GARY L	PFEIFFER, CONNIE W	199 DEAN FARM RD	70123	221447	291570
PFEIFFER, SCOTT L		205 DEAN FARM RD	70243	146252	216495
PHILLIPS, DAVID W	PHILLIPS, DIANE E	1 DUVAL COOP MH PARK	0	38404	38404
PIBUS, HAROLD L		79 TOWN FARM RD	63052	50130	113182
PICKFORD, JAMES C		12 LAWRENCE ST	48860	75246	124106
PICKFORD, RENEE L		47-49 SQUANTUM RD	54020	217427	271447
PICUCCI TRST, THOMAS & CHARLENE		141 CRESTVIEW DR	89543	218338	307881
PIERCE, RODNEY J	PIERCE, PATRICIA P	29 DEAN FARM RD	68533	265411	333944
PIERCE, STEPHEN J	PIERCE, B NOEL	384 MAIN ST	66724	189903	256627
PIERSON JR, HARRY G	PIERSON, LOUISE M	72 FITCH RD	82539	262216	344755
PIKE, LESLIE L		19 FOREST PARK	0	17273	17273
PILGRIM BAPTIST CHURCH		388 NORTH ST	68977	454928	523905
PIMENTAL, MICHAEL P	PMENTAL, SYLVIA E	275 HADLEY RD	58824	134845	193669
PINEAULT REV TRUST, ALICE		49 NORTH ST	47782	154621	202403
PINEAULT, PETER J	PINEAULT, SUSAN A	35 SOUTH SHORE DR	59135	175018	234153
PINNACLE PROPERTIES LLC		85 STRATTON RD	49220	302624	351844
PINNEY, HELEN		4 BRENDAN LN	50300	140470	190770
PIPITONE, JOSEPH D	PIPITONE, NANCY B	16 LAKEWOOD DR	58685	196647	255332
PLANTE, MISTY	- , -	60 NORTH ST	50420	116897	167317
PLH, LLC		136 OLD SHARON RD	174626	863654	1038280
PLH-MAIN ST LLC		7 MAIN ST	70258	121004	191262
PLOUFFE, JAMES J	PLOUFFE, BONITA	17 BRENDAN LN	48701	134915	183616
PLOUFFE, JERRY A		80 RIVER ST	40577	86499	127076
POBIEGLO, RONALD A	COATES, SUSAN R	TURNER RD	39258	0	39258
POEGEL, WERNER H	POEGEL, SIEGLINDE E	28 NELSON CIR	53963	134252	188215
POIRIER, DONALD J	I OEGEL, OEGENDE E	31 SCHOOL ST	27380	107581	134961
POIRIER, THERESA M		8 ST JEAN ST	40139	88697	128836
POKORNY, MARGARET S		24 PARSONS LN	83736	340509	424245
POLIQUIN, MARTHA D	POLIQUIN BRUCE A	11 TURNPIKE RD	55202	66715	121917
POLLENDER, BERNARD J	FOLIQUIN BRUCE A				
		329-331 SQUANTUM RD	88175	120157	208332
		90 RIVER ST	58545	31224	89769
POMPONIO, ALBERT J	POMPONIO, VERA M	43 STRATTON RD	44578	146158	190736
POND JR TRUST, THOMAS T		TURNPIKE RD	4759	0	4759
POND JR TRUST, THOMAS T			3672	0	3672
POND JR TRUST, THOMAS T		TURNPIKE RD	4120	0	4120
POND TRUST, VIRGINIA		SQUANTUM RD	6051	0	6051
POOLE, DOROTHY COATES		21 CUTTER HILL RD	102230	153799	256029
POOR, DAMON E		176 NUTTING RD	46636	107333	153969
POPLIN, JAMES F	POPLIN, MARY E	233 CRESTVIEW DR	60984	218475	279459
POPPENGA JR, ROBERT R	POPPENGA, KAREN A	12 EASTWOOD DR	54886	181838	236724
PORTER, CASSANDRA M		76 SQUANTUM RD	48457	106127	154584
PORTER, RICHARD	PORTER, CONSTANCE R	38 WOODBURY HILL RD	91229	295223	386452
POTTER JR, ROBERT W	POTTER, BETSY C	10 WHEELER ST	48682	137638	186320
POTTER, DAVID R					
TOTTER, BRUBR	POTTER, DENISE L	27 WOLFS WAY	88544	278826	367370

	Property inventory - rear 2006		Total Assessed Total Assessed Total Asse		
Owner's Name	Co_grantee's Name	Location		Improvements	Parcel Value
POWER REVOC TRUST, MELVIN AND LILLIAN		13 SKYLINE DR	78313	137542	215855
POWERS, KATHLEEN M		130 TOWN FARM RD	70033	159811	229844
,		385 NUTTING RD	111039	158360	269399
PRATT, JAMES W	PRATT, JUNE E		48457		
PRATT, LAURA		60 STRATTON RD		113709	162166
PRATT, MICHAEL J	PRATT, ANN-MARIE	302 NORTH ST	59939	129668	189607
PRESNELL, MELANIE		124 FITZWILLIAM RD	75408	159816	235224
PRESS, FRED	PRESS, ALICE B	262 HADLEY RD	62720	165415	228135
PRESTON, EMILY		25 ANNETT RD	37610	82505	120115
PRICE, ROBERT	PRICE, PATRICIA	5 DUVAL COOP MH PARK	0	33285	33285
PRINDLE, DENNIS J	PRINDLE, CAROL A	10 LAKEWOOD DR	58805	126359	185164
PROPERTY VENTURES OF GREENVILLE, LLC		295 RIVER ST	52272	88395	140667
PROULX, JEFFREY	PROULX, PATRICIA A	11 PARKER RD	70123	141068	211191
PROULX, JEFFREY		TOWN FARM RD	70063	0	70063
PROULX, JOEL	PROULX, CATHY	508 NORTH ST	66193	146122	212315
PRYOR JR, WALTER V	PRYOR, CAROL A	16 ROWLEY CIR	60180	153503	213683
PSNH	DISTRIBUTION & TRANSMISSION	118 MAIN ST	4966	3767173	3772139
PSNH	DISTRIBUTION & TRANSMISSION	TRANSMISSION LINES	53974	0	53974
PUTNAM, KARL L	PUTNAM, JOY I	770 NORTH ST	77653	193966	271619
PUTNAM, ROBERT D	PUTNAM, ROSEMARY	110 SHERWOOD LN	130364	276510	406874
PUTNAM, ROBERT D	PUTNAM, ROSEMARY W	112 SHERWOOD LN	73900	182092	255992
PUTNAM, WILLIAM R	PUTNAM, ANNA L	72 WITT HILL RD	73037	197838	270875
QUEBEC FAMILY REV LIVING TRUST		427 NUTTING RD	44598	71285	115883
QUERFURTH, CARL	MCCAGG, DOROTHY	SANDERS RD	6054	0	6054
QUERFURTH, CARL A	MCCAGG, DOROTHY B	TURNER RD	16970	0	16970
QUICK, NANCY		314 FITZWILLIAM RD	70033	227601	297634
QUICK, PETER G	CASTLE, MARGARET M	FITZWILLIAM RD	10064	346	10410
QUICK, PETER G	CASTLE, MARGARET M	286 FITZWILLIAM RD	72058	231196	303254
QUICK, PETER G	CASTLE, MARGARET M	OLD COUNTY RD	296	0	296
QUINLAN, FRANCIS X		21 GOODNOW ST	72092	100850	172942
QUINLAN, VIRGINIA C		69 BRYANT RD	99311	496582	595893
	GRIFFIN, ANNE		41670	132270	
	GRIFFIN, ANNE	17 GOODNOW ST			173940
R.E.E. PROPERTIES LLC		13 TURNPIKE RD	42037	199719	241756
RABIDOU, KENNETH M		WOODBOUND RD	82017	0	82017
RABIDOU, KENNETH M		320 WOODBOUND RD	68062	6622	74684
RABIDOU, MARJORIE L		WOODBOUND RD	174	0	174
RABIDOU, MARJORIE L		349 WOODBOUND RD	128905	139583	268488
RADFORD, DELBERT L	RADFORD, LINDA L	13 PARKER RD	69070	292715	361785
RADIN, ROBERT F	MCGREGOR-RADIN, AMY	214 GILSON RD	418836	269654	688490
RALEIGH, PATRICK G	COURNOYER, STACY B	69 NORTH ST	46147	74793	120940
RAMEAU, JOAN	RAMEAU, LEONARD	8 DUVAL COOP MH PARK	0	20315	20315
RAMEAU, LEONARD W	RAMEAU, MICHELE E	9 SPRUCE ST	40139	90021	130160
RAMEY REV TRUST, ELVIN R		NORTH ST	4555	0	4555
RAMEY TRUST, LISA S		88 PROSPECT ST	101704	280432	382136
RANDALL, JAMES C	RANDALL, CANDICE	13 PROSPECT ST	56806	119398	176204
RANTA, REINO R	RANTA, KAREN B	5 BRENDAN LN	49155	152961	202116
RARED JAFFREY, LLC		14 PETERBOROUGH ST	98040	779688	877728
RATTRAY, DAVID G	RATTRAY, ROBIN M	31 LAKEWOOD DR	58295	117171	175466
RAVELLETTE, STACY		15 FOREST PARK	0	37284	37284
RAYNO, LAWRENCE L		GILMORE POND RD	10738	2838	13576
RE, JOHN	RE, LORRAINE	20 CUTTER HILL RD	82938	209347	292285
READ, PRUDENCE B		33 WARFIELD RD	147577	224158	371735
REAGAN, WALTER F		29 FOREST PARK	0	38675	38675
RECHINDA TRUST, MICHAEL T	% RECHINDA. MICHAEL T	87 MICHIGAN RD	57935	136940	194875
RECORD, JAMES S		21 KEVIN LN	48980	118315	167295
RECORD, LISA M		94 TOWN FARM RD	60984	116111	177095
NEOOND, LIGA IVI					
			40000		
RECORD, RAYMOND H	RECORD, BERTHA	15 RIVER ST	40928	174333	215261
RECORD, RAYMOND H RECORD, RAYMOND H RECORD, RAYMOND H	RECORD, BERTHA RECORD, BERTHA RECORD, BERTHA	15 RIVER ST 51 RIVER ST 5 TYLER HILL RD	40928 39117 45085	174333 81569 192565	215261 120686 237650

	Property inventory - Teal 2008		Total Assessed Total Assessed Total Asses		
Owner's Name	Co_grantee's Name	Location	Land Value		Parcel Value
RED HEN FARM LLC		CRESTVIEW DR	226	0	226
RED HEN FARM LLC		CRESTVIEW DR	326	0	326
RED HEN FARM LLC		DEAN FARM RD	563	0	563
RED HEN FARM LLC		149 DEAN FARM RD	86747	562794	649541
REDMOND ET AL, LAURA E		MAIN ST	1764	0	1764
REDMOND ET AL, LAURA E		MAIN ST	1332	0	1332
REDMOND ET AL, LAURA E		MAIN ST	2006	0	2006
REDMOND ET AL, LAURA E		MAIN ST	2006	0	2006
REDMOND, MICHAEL D	REDMOND, LAURA E	24 MATCHPOINT	110778	320924	431702
REED, ROSE M	,	103 MICHIGAN RD	57935	111315	169250
REED, TINKA R		416 GILMORE POND RD	261196	259715	520911
REENSTIERNA, JAMES	REENSTIERNA DIANE L	122 SQUANTUM RD	46400	121582	167982
REID, BRET W	REID, GLENNA A	380 NORTH ST	93676	136236	229912
REID, RONALD M	REID, CHRISTINE G	23 BRYANT RD	67972	116675	184647
REIDER, STEPHEN E	REIDER, MAUREEN A	11 AMBOY CIR	57935	120690	178625
REMILLARD, THOMAS R	REMILLARD, ADELE J	23 PROSPECT ST	49005	163177	212182
REMOLD TRUSTEE, EILEEN		GAP MOUNTAIN RD	600	0	600
REMOLD, HEINZ	REMOLD, EILEEN	GAP MOUNTAIN RD	2040	0	2040
REMOLD, HEINZ	REMOLD, EILEEN	166 GAP MOUNTAIN RD	27987	93389	121376
RENE REV TRUST, MARIE E	,	10 BROOK ST	40343	90912	131255
REYNOLDS, LLOYD G	REYNOLDS, MARGARET E	13 OLD COUNTY RD	65053	162661	227714
RICARD TRUST, PAULINE M		16-18 TURNPIKE RD	39913	212081	251994
RICARD, DAVID	RICARD CHRISTINA L	57 NUTTING RD	48800	184491	233291
RICHARD, JAMES J	RICHARD, JULIE A	158 BRYANT RD	85558	179258	264816
RICHARD, LINDA A	LABONTE, ROBERT J	446 SQUANTUM RD	46503	116359	162862
RICHARDSON, FREDERICK S		36 SPAULDING RD	75406	148814	224220
RICHARDSON, GARY W	RICHARDSON, MAUREEN F	122 SHERWOOD LN	79889	142224	222113
RICHEY, DAVID C		8 CONTOOCOOK AVE	48512	140717	189229
RIDER, FRANCIS G	RIDER, VIRGINIA G	34 COBURN WAY	0	150654	150654
RIERSON, HANNAH R	GENTER ET AL, ELIZABETH H	71 BRYANT RD	93188	116660	209848
RIGOPOULOS, STEVEN A	RIGOPOULOS, LISA M	40 MICHIGAN RD	59543	144407	203950
RITTENHOUSE, THOMAS L		38 DARCIE DR	58475	127123	185598
RITTER, NEIL G	RITTER, CATHY E	111 NUTTING RD	53150	102071	155221
RIVARD, ARTHUR H	RIVARD, ROSE M	9 LEHTINEN RD	61577	118022	179599
RIVARD, DAVID P	RIVARD, JAIME E	54 NUTTING RD	48589	112616	161205
RIVARD, MARGARET P		3 CROSS ST	43020	177766	220786
RIVARD, MARGARET P		83 NUTTING RD	53420	101877	155297
RIVARD, MARGARET P		95 NUTTING RD	51020	348891	399911
RIVARD, PETER A	RIVARD MARGARET	21 BLAKE ST	37950	291719	329669
RIVARD, WENDY L		25 FOREST PARK	0	32523	32523
RIVER ST MARKET LLC		60 RIVER ST	11604	0	11604
RIVER ST MARKET LLC		62 RIVER ST	115870	599650	715520
RIVET, COREEN G		13 BRADLEY CT	56454	148988	205442
RIZZITANO, MARSHA	RIZZITANO, VICTOR J	94 RIVER ST	40838	95778	136616
ROACH, JANET HRONES		53 TROTTING PARK RD	21432	24643	46075
ROBARGE, MARK G	ROBARGE, MARIE J	276 SQUANTUM RD	49153	140587	189740
ROBBINS, JOHN C	ROBBINS KATHRYN J	368 GREAT RD	71787	128439	200226
ROBERTS, BRYAN	ROBERTS, ADRIENNE	460 FITZWILLIAM RD	74415	201560	275975
ROBERTS, BRYAN E		BRIGHAM RD REAR	21288	0	21288
ROBERTS, DEBORAH T		FITZWILLIAM RD	31982	0	31982
ROBERTS, DEBORAH T		FITZWILLIAM RD	11320	0	11320
ROBERTS, DEBORAH T	ROBERTS, RICHARD B	476 FITZWILLIAM RD	67513	238177	305690
ROBERTS, GEORGE T		63 FOREST PARK	0	29502	29502
ROBERTS, JUDITH L		INGALLS RD	2439	0	2439
ROBERTS, JUDITH L		190 INGALLS RD	79638	131024	210662
DODEDTO DIOLINDO D	POPERTS DEPORALLT	FITZWILLIAM RD (REAR)	270	0	270
ROBERTS, RICHARD B	ROBERTS, DEBORAH T		210	-	=
ROBERTS, RICHARD B ROBERTS, SALLY ROBERTS, STEVEN A	ROBERTS, DEBORAN I	381 MAIN ST 10 PIPER LN	64796 57786	134539	199335 156624

	Property Inven				
Owner's Name	Co_grantee's Name	Location		Total Assessed Improvements	Total Assessed Parcel Value
ROBICHAUD, PAUL A	ROBICHAUD, CAROLYN P	63 DEAN FARM RD	54375	122711	177086
ROBINSON REV TST, GERMAINE E	% GERMAINE E ROBINSON	23-25 OAK ST	41556	80237	121793
ROBINSON, JOHN	ROBINSON, SHAY E	7 CARMELLA DR	57965	130929	188894
ROBINSON, LLOYD C	ROBINSON, KATHLEEN M	370 MAIN ST	65270		277769
ROBINSON, MARION H		26 AETNA ST	49702	111132	160834
ROBINSON, PAUL		52 WEBSTER ST	37157	58217	95374
ROBINSON, PETER A	ROBINSON, AMILBIA	29 RIVER ST	47398	151877	199275
ROCHFORD, MARY L		121 FOREST PARK	0	41486	41486
ROCKHILL, ADAM M	ROCKHILL, SAMANTHA E	29 STRATTON RD	48057	111953	160010
ROGERS, JEFFREY A	ROGERS, JENNIFER A	104 SQUANTUM RD	49010	152280	201290
ROGSTAD, RONALD H	ROGSTAD, JANYCE	GILMORE POND RD	939	0	939
ROGSTAD, RONALD H	ROGSTAD, JANYCE A	GILMORE POND RD	594	0	594
ROGSTAD, RONALD H	ROGSTAD, JANYCE A	439 GILMORE POND RD	79776	318640	398416
ROHDE REVOC TRUST, BRIAN E		ANNETT RD	540	0	540
ROHDE REVOC TRUST, BRIAN E		61 ANNETT RD	39194	78153	117347
ROLLINS, ARTHUR	ROLLINS, EVELYN J	10 JUNIPER ST	41244	114496	155740
ROMAN CATHOLIC BISHOP	% ST PATRICKS CHURCH	SAWTELLE RD (REAR)	1050	0	1050
ROMAN, KENNETH M	ROMAN, DIANE P	608 DUBLIN RD	377766	105725	483491
RONDEAU, RONALD A		6 KEVIN LN	58025	181951	239976
ROSE, JOYCE A	ROSE JR, WILLIAM	32 PINECREST RD	158086		318840
ROSE, TIMOTHY A	ROSE, TANIA M	58 PROSPECT ST	51050		136662
ROSS, DAVID A	ROSS, CYNTHIA J	21 WINDY FIELDS LN	48276		207156
ROTH, CHARLES	ROTH, SANDRA H	15 SKYLINE DR	78931	151365	230296
ROTH, JENNIFER		115 NUTTING RD	50270	115657	165927
ROTHERMEL THOMAS E	ROTHERMEL TERRA R	23 RED GATE RD	64843	201491	266334
ROUSSEAU. MICHAEL E	ROUSSEAU, DIANE E	124 MAIN ST	37129		138008
ROWE JOINT DECLARATION OF TRUST	ROWE, PATRICIA S & LYNN A	254 GREAT RD	58533		180049
ROWLAND, ERIKA K		21 PINECREST RD	48429	93292	141721
ROWLANDS TRUST, GERTRUDE W	%AL PHILIP RUNYON	280 GILSON RD	444775	172899	617674
ROY ET AL, KRISTINE H	HAYES, BRADFORD A	30 CHARLONNE ST	47628	129630	177258
ROY TRUST, MARY WILD		393 MAIN ST	81500	310046	391546
ROY TRUST, ROBERT & ADRIENNE		45 HIGHLAND AVE	45290	135438	180728
ROY, PHYLLIS E		20 PROCTOR RD	68220	205962	274182
ROY, ANITA L		51 CHARLONNE ST	47393		175930
ROY, ANTOINE E		322 SQUANTUM RD	60065	76085	136150
ROY, PHYLLIS E		PROCTOR RD	717	00000	717
ROY, STEVEN M	ROY, TINA M	73 FOREST PARK	0		29062
ROYCE REV TRUST, H CHARLES	ROYCE REV TRUST, ANN L	FITZWILLIAM RD	154		154
ROYCE REV TRUST, H CHARLES	ROYCE REV TRUST, ANN L	MOUNTAIN RD	67	0	67
ROYCE REV TRUST, H CHARLES	ROYCE REV TRUST, ANN L	296 MOUNTAIN RD	72496		243208
ROYCE REV TRUST, H CHARLES	ROYCE REV TRUST, ANN L	OLD KEENE RD (REAR)	7332		16433
ROYCE, KENT M	ROYCE, BETTY J	GREAT RD	2298	0	2298
ROYCE, KENT M	ROYCE, BETTY J	154 GREAT RD	58327	147463	205790
ROYCE, WILLIAM C	ROYCE, JUDITH	CHADWICK RD (REAR)	820	0	820
ROYCE, WILLIAM C	ROYCE, JUDITH	303 GILMORE POND RD	85861	280287	366148
ROYEA, MANDY L	KOTCE, JODITT	69 FOREST PARK	00001	29400	29400
RUBENSKAS, DIANA		455 GILMORE POND RD	89669		349106
RUFFLE, MARIE R		MAIN ST	2772		2772
	% TOWER, CROCKER & MULLINS				491356
RUSSELL 1981 MARITAL TRST, KEND. G RUSSELL TRUST, BAYARD W	10 TOWER, ONCOMER & MULLING	455 THORNDIKE POND RD 4 GILSON RD	397647 95608	350001	491356
RUTKA, ROBERT	RUTKA, PATRICIA A	55 GILMORE POND RD	48300	139502	445609 187802
	RYLL, REBECCA L	72-74 RIVER ST		91083	
RYLL, DANA J	RYLL, REBECCA L RYLL, REBECCA L		39987		131070
RYLL, DANA J	RILL, REDEUUAL	63 STRATTON RD 8 EASTWOOD DR	44270		151685
SAARI, CAROLYN	MAACK COLLEEND		54886		199805
SABASTIAN, KIRK D	MAACK, COLLEEN D	25 RIVER ST	40774		126569
	CALICOLIDY ANNETTE	7 PINE ST	41400		126559
SALISBURY, EVERETT D	SALISBURY, ANNETTE	93 STRATTON RD	47628		217289
SAMMONS, DEBORAH A	SOWA, MADDY F	158 NUTTING RD	48429	94457	142886

	Property inventory - Tear 2000		Total Assessed	Total Assessed	Total Assesse
Owner's Name	Co_grantee's Name	Location	Land Value		Parcel Value
SAN-KEN HOMES INC.		88 MAIN ST	43770	230761	274531
SANDS, HAROLD G	SANDS NORMA J	369 DUBLIN RD	105670	166599	272269
SANGERMANO, ANTONIO		7 HIGHLAND AVE	41396	201992	243388
SANGERMANO, ANTONIO		RIVER ST	7238	42120	49358
SANGERMANO, ANTONIO		233 RIVER ST	89285	226497	315782
SANTANGELO JR, ROBERT V	SANTANGELO, COLONY E	FITZWILLIAM RD	702	0	702
SANTANGELO, ROBERT V	SANTANGELO, COLONY E	FITZWILLIAM RD	172	0	172
SANTANGELO, ROBERT V	COLONY E SANTANGELO	FITZWILLIAM RD	978	0	978
SANTANGELO, ROBERT V	COLONY ELLIOTT SANTANGELO	552 FITZWILLIAM RD	58795	166779	225574
SANTORO, BERNARD J	SANTORO, SHIRLEY C	671 GILMORE POND RD	74040	108889	182929
SARCIONE, ANDREW M	SARCIONE, VICKIE L	9 CONTOOCOOK AVE	48893	114257	163150
SARGENT, DAVID L	SARGENT, TERESA T	PROCTOR RD	50965	0	50965
SARGENT, DAVID L	SARGENT, TERESA T	220 PROCTOR RD	72170	183051	255221
SAS REALTY CO		46 PETERBOROUGH ST	72723	124013	196736
SAUER, JONATHAN R	SAUER, ELIZABETH A	76 HOWARD HILL RD	47630	120611	168241
SAWTELLE TRUST, DONALD	SAWTELLE TRUST, PATRICIA	99 SAWTELLE RD	63635	206383	270018
SAWYER, ALFRED P	SAWTELLE INUST, FAINIOIA	19 MOORE PIKE	49550	144433	193983
SAWYER, HARVEY N	SAWYER, LEE S	190 TURNPIKE RD	51023	100242	151265
		204 TURNPIKE RD	55539	113945	169484
SAWYER, HARVEY N	SAWYER, LEE S		00000		
SAWYER, JANE L	SAMAVED HEATHEDI	21 FOREST PARK 272 TURNPIKE RD		22588 158444	22588 215591
SAWYER, KENT S			57147		
SAWYER, LEE A	SAWYER, JUDITH	391 NUTTING RD	65096	159950	225046
	SAWYER, JAMES	48 LACY RD	57995	115918	173913
SAWYER, RICHARD P	SAWYER, ANN	OLD SHARON RD	1240	0	1240
SAWYER, RICHARD P		OLD SHARON RD	12246	0	12246
SAWYER, RICHARD P		TURNPIKE RD	4080	0	4080
SAWYER, RICHARD P		TURNPIKE RD	9624	0	9624
SAWYER, RICHARD P			240	0	240
SAWYER, RICHARD P	SAWYER, ANN F	365 TURNPIKE RD	529228	353862	883090
SAWYER, RICHARD P		WITT HILL RD	2336	0	2336
SAWYER, RICHARD P		WITT HILL RD	654	0	654
SAWYER, RICHARD P		12-18 WITT HILL RD	72215	41983	114198
SCANLON, MAUREEN A		348 DUBLIN RD	86909	198262	285171
SCANNELL TRUSTEE, JOSEPH		67 TROTTING PARK RD	87719	101772	189491
SCARINGE, ANTHONY P	SCARINGE, GEORGIA J	23 CRESTVIEW DR	61332	123404	184736
SCHAUMANN, ROBERT C	SCHAUMANN, DIANE	43 FITCH RD	91312	0	91312
SCHINDLER, JOHN J	SCHINDLER, JANE WISSMAN	76 NORTH ST	48890	96479	145369
SCHINK, HOWARD C	SCHINK, HELEN G	32 PROSPECT ST	51920	112443	164363
SCHLICHER, JILL B		89 GILSON RD	87449	60485	147934
SCHLIM, ERIC C	SCHLIM, MONIKA J	19 SARA DR	82790	124245	207035
SCHMALTZ, EUNICE D		105 HOWARD HILL RD	62171	103783	165954
SCHMALTZ, EUNICE D		MICHIGAN RD	1065	0	1065
SCHMALTZ, EUNICE D		MICHIGAN RD	180	0	180
SCHMALTZ, EUNICE D		166 SQUANTUM RD	102312	170905	273217
SCHMALTZ, HENRY J		MICHIGAN RD	780	0	780
SCHMALTZ, HENRY J		PARKER RD	1650	0	1650
SCHMITT, JAMES B		CRESTVIEW DR	82113	0	82113
SCHMITT, JAMES B		111 CRESTVIEW DR	76822	131375	208197
SCHMOOCK, UWE	SCHMOOCK, JODY A	21 JENNIFER LN	51920	143642	195562
SCHOFIELD, WILLIAM K		27 DUBLIN RD	103404	412744	516148
SCHOLL, ELEANOR M		117 FOREST PARK	0	43952	43952
SCHOLL, PATRICIA C		THORNDIKE POND RD	39204	0	39204
SCHOLL, PATRICIA C		357 THORNDIKE POND RD	280313	186673	466986
SCHRAMM, MARTIN		16 STRATTON RD	31674	12408	44082
SCHUG, STEVEN P	SCHUG, MAUREEN P	337 WOODBOUND RD	85154	172567	257721
SCHULTE FAMILY LTD PRTNRSHIP	% NANCY CORNELIUS	309 THORNDIKE POND RD	291455	99572	391027
SCM ASSOCIATES, INC		MOUNTAIN RD	54802	0	54802
SCM ASSOCIATES, INC		MOUNTAIN RD	55552	0	55552
			33332	0	55552

	Property Inver				
Owner's Name	Co_grantee's Name	Location		Total Assessed Improvements	Total Assessed Parcel Value
SCORZELLI, ROBERT J	SCORZELLI, ANN M	162 PROCTOR RD	71438	170823	242261
SCRAGGS, THOMAS W	SCRAGGS, KAREN L	109 FOREST PARK	0	28888	28888
SEARS, STEVEN J	SEARS, DIANE L	122 CRESTVIEW DR	61289	318063	379352
SEARS, STEVEN J	SEARS, DIANE L	384 GILMORE POND RD	172884	298144	471028
SEDGWICK, THOMAS E		188 PEABODY HILL RD	78948	99947	178895
SEGALINI, CESARE J		12 RIDGECREST RD	55712	127222	182934
SELBY, KATY M	MARKIS, JUSTIN S	35 RED GATE RD	64033	183740	247773
SELMER, KENNETH S	SELMER, COLLEEN H	69 DEAN FARM RD	61441	112591	174032
SELMER, STEPHEN K	SELMER, ANGELA G	20 LAWRENCE ST	48890	118407	167297
SENECAL, CHRISTOPHER L	SENECAL, MELISSA A	3 PARENT ST	36802	79739	116541
SHACKETT, MARK W		362 GREAT RD	88018	153415	241433
SHAFFER ET AL, SANDERS J	BLAKE, ANDREW B	125 GREAT RD	85888	151417	237305
SHAMPINE, JAMES C	SHAMPINE, DEBRA J	107 STRATTON RD	49250	160150	209400
SHANNON, RAYMOND D	SHANNON, MARSHA	333 SQUANTUM RD	58115	130488	188603
SHARKEY, DENNIS T		RED GATE RD	29329	0	29329
SHATTTUCK JR, DANIEL C	SHATTUCK, TRAVIS	474 GREAT RD	82330	278308	360638
SHATTUCK JR, DANIEL C	SHATTUCK, TRAVIS A	GREAT RD	4450	0	4450
SHATTUCK JR, DAVID K	SHATTUCK, KELLI M	495 DUBLIN RD	98349	73685	172034
SHAVER, PAUL A	SHAVER, CHARLENE M	25 RIDGECREST RD	48840	163699	212539
SHAW, DAVID A	SHAW, DORIS G	CRESTVIEW DR	77899	0	77899
SHAW, DAVID A	SHAW, DORIS G	197 CRESTVIEW DR	83933	166863	250796
SHAW, GLEN W	SHAW, ANN T	24 TYLER HILL RD	64925	232161	297086
SHAY, DENNIS	SHAY, JOANNE	103 LORD VIEW DR	75576	238235	313811
SHAY, MICHAEL S	SHAY, JENNIFER L	190 NUTTING RD	50450	182471	232921
SHEA TRUSTEE, ELIZABETH B	SHEA TRUSTEE, EDWARD J	366 GILMORE POND RD	298255	234634	532889
SHEA, MATTHEW H		212 INGALLS RD	42842	351760	394602
SHEA, MATTHEW J		4 BURRINGTON ST	58179	141647	199826
SHEA, MICHAEL J		255 GREAT RD	74134	320438	394572
SHEA, MICHAEL J	SHEA, KENDRA L	RED GATE RD	2175	0	2175
SHEA, MICHAEL J	SHEA, KENDRA L	RED GATE RD	11541		11541 178723
SHEA, THOMAS SHEEHY, MICHAEL K	SHEA, ALLISON L SHEEHY, DIANE M	43 CHARLONNE ST 14 PIPER LN	48682 49763	130041 138868	188631
SHELLEY, SCOTT	SHELLEY, DEBRA D	63 SQUANTUM RD	49703	101738	151408
SHELLEY-BLANCHARD, JOCELYN	BLANCHARD, SCOTT P	125 FOREST PARK	43070	44114	44114
SHEMET, MARK S	SHEMET, ELISA B	255 TURNPIKE RD	60008	238520	298528
SHEPARD, BETH C		33 CONTOOCOOK AVE	48809	138900	187709
SHERMAN, ROBERT F	CRESCI, PAMELA O	62 OLD COUNTY RD	95298	186286	281584
SHERWOOD SECTION II	% DOUGLAS EVANS	SHERWOOD LN	44785	0	44785
SHIREY, NATHAN E	SHIREY, JANET	18 CARRIAGE HILL DR	58050	119471	177521
SHOLL TRUST, CALVIN K	- , -	SANDERS RD	5236	0	5236
SHOTTON, KITTRIDGE A	ROYCE-SHOTTON, ELIZABETH J	102 MAIN ST	38892	79552	118444
SIECZKOWSKI, ANDREW M	SIECZKOWSKI, DEBORAH L	13 PARENT ST	48000	188684	236684
SILBERT, PATRICIA ALLOTT		GILSON RD	48500	0	48500
SILBERT, PATRICIA ALLOTT		56 MCCOY RD	61899	174077	235976
SILVER RANCH AIRPARK INC		5 AIRPARK	0	124352	124352
SILVER RANCH AIRPARK INC		AIRPORT	9924	7449	17373
SILVER RANCH AIRPARK INC		HANGER #4	0	148680	148680
SILVER RANCH AIRPARK INC		HANGER #9	0	91279	91279
SILVER RANCH INC		BLAKE ST	3441	0	3441
SILVER RANCH INC		DARCIE DR	128	0	128
SILVER RANCH INC		181-183 TURNPIKE RD	80455	275973	356428
SILVER RANCH INC		184 TURNPIKE RD	79055	148670	227725
SILVER RANCH INC		197 TURNPIKE RD	49550	74907	124457
SIMARD, ALENA D	ROBICHAUD, DONALD J	84 SQUANTUM RD	49070	93953	143023
SIMMONS, BRIAN WESLEY	SIMMONS, GAIL ANN	FITZWILLIAM RD	65254	0	65254
SIMMONS, KEVIN R	SIMMONS, CHERYL L	52 MICHIGAN RD	66455	111404	177859
SIMPSON, CHARLES T	SIMPSON, JANE E	4-6 PINE ST	39913	180593	220506
SIROIS, MARK J		42 HILLCREST RD	49097	149424	198521

	riopenty inventory - real 2000		Total Assessed	Total Assessed	Total Assessed
Owner's Name	Co_grantee's Name	Location	Land Value	Improvements	Parcel Value
SIROIS, MICHAEL P		7 TYLER HILL RD	63935	133157	197092
SISK, RODNEY K	SISK, MICHELLE A	5 PROSPECT ST	48103	117483	165586
SISOMBATH, RICHIE	SISOMBATH, PHOUKHAM	24 LACY RD	45629	144779	190408
SITES, RYAN J	SITES, DONNA J	234 INGALLS RD	69055	162245	231300
SKOG, WILLIAM L	SKOG, MARY L	466 SQUANTUM RD	57499	101703	159202
SKOPETZ, ALEXANDER	SKOPETZ, LOUISE M	3 EVERGREEN LN	62177	129538	191715
SKOWRONEK, VICTORIA L	,	96 FOREST PARK	0	34401	34401
SLEYZAK, STEVEN M		246 SQUANTUM RD	58309	56778	115087
SLIVIAK, WALTER C	SLIVIAK, LISA M	107 FITZWILLIAM RD	59461	133578	193039
SMALLWOOD JR, DARRELL	SMALLWOOD, CARRIE M	16 FELCH LN	58295	144363	202658
SMITH REVOC TRUST, DOUGLAS	, -	12 CHRISTIAN CT	39117	58117	97234
SMITH, BARRY J		24 WHEELER ST	48830	114113	162943
SMITH, DANIEL P	SMITH, DONNA L	108 SAWTELLE RD	63886	277519	341405
SMITH, ELIZABETH A	- , -	THORNDIKE POND RD	55000	135	55135
SMITH, ELIZABETH A		400 THORNDIKE POND RD	82764	1600	84364
SMITH, FRANKLIN H	SMITH, LUANN M	20 COBURN WAY	0	182460	182460
SMITH, JAMIE J	SMITH, PATRICIA A	32 SCHOOL ST	41113	136832	177945
SMITH, JOEL P		20 AETNA ST	48128	136117	184245
SMITH, JOHN F	HEAFY, MARY	71 SHAKER FARM RD SOUTH	80443	184132	264575
SMITH, RICHARD A		MONADNOCK VIEW DR	88373	0,102	88373
SMITH, RITA J		36 SQUANTUM RD	50150	87939	138089
SMITH, RONALD	SMITH, KELLEY A	21 CROSS ST	39782	123886	163668
SMITH, THOMAS R	SMITH, MARGARET AYRES	97 PEABODY HILL RD	75138	81634	156772
SNITKO, WALTER J	SMITH, MARGARET ATTES	10 PINE ST	39576	110328	149904
SNOW, ARTHUR W	SNOW, RENEE L	32 SOUTH SHORE DR	60485	176134	236619
SNOW, ELLEN M	SNOW, RENEE E	64 FITCH RD	82449	249337	331786
SOCIETY FOR PROTECTION	OF NEW HAMPSHIRE FORESTS	COBLEIGH HILL RD	3486	243557	3486
SOCIETY FOR PROTECTION	OF NEW HAMPSHIRE FORESTS	DUBLIN RD	1485	0	1485
SOCIETY FOR PROTECTION	OF NEW HAMPSHIRE FORESTS	DUBLIN RD	195703	0	195703
SOCIETY FOR PROTECTION	OF NEW HAMPSHIRE FORESTS	DUBLIN RD	133703	0	1357.05
SOCIETY FOR PROTECTION	OF NEW HAMPSHIRE FORESTS	DUBLIN RD (REAR)	130560	0	130560
SOCIETY FOR PROTECTION	OF NEW HAMPSHIRE FORESTS	FITZWILLIAM RD	7131	0	7131
SOCIETY FOR PROTECTION	OF NEW HAMPSHIRE FORESTS	GAP MOUNTAIN RD	385	0	385
SOCIETY FOR PROTECTION	OF NEW HAMPSHIRE FORESTS	GAP MOUNTAIN RD	441	0	441
SOCIETY FOR PROTECTION	OF NEW HAMPSHIRE FORESTS	GAP MOUNTAIN RD	7743	0	7743
SOCIETY FOR PROTECTION	OF NEW HAMPSHIRE FORESTS	GREAT RD	1836	0	1836
SOCIETY FOR PROTECTION	OF NEW HAMPSHIRE FORESTS	HALFWAY HOUSE RD	226033	0	226033
SOCIETY FOR PROTECTION	OF NEW HAMPSHIRE FORESTS	MILLIKEN RD	958	0	958
SOCIETY FOR PROTECTION	OF NEW HAMPSHIRE FORESTS	MOUNT MONADNOCK (REAR)	1098000	0	1098000
SOCIETY FOR PROTECTION	OF NEW HAMPSHIRE FORESTS	MOUNTAIN RD	258279	0	258279
			236279	0	
SOCIETY FOR PROTECTION SOCIETY FOR PROTECTION		MOUNTAIN RD MOUNTAIN RD	307800	0	2416
	OF NEW HAMPSHIRE FORESTS			0	307800
SOCIETY FOR PROTECTION	OF NEW HAMPSHIRE FORESTS	MOUNTAIN RD (REAR)	172800	-	172800
SOCIETY FOR PROTECTION	OF NEW HAMPSHIRE FORESTS	MOUNTAIN RD (REAR)	103320	0	103320
SOCIETY FOR PROTECTION	OF NEW HAMPSHIRE FORESTS		342	0	342
SOCIETY FOR PROTECTION	NEW HAMPSHIRE FORESTS	116 POOLE RD	657299	0	657299
SOCIETY FOR PROTECTION	OF NEW HAMPSHIRE FORESTS	SHAKER FARM RD SOUTH	77576	0	77576
SOCIETY FOR PROTECTION	OF NEW HAMPSHIRE FORESTS	SHAKER FARM RD SOUTH	34170	0	34170
SOCIETY FOR PROTECTION	OF NEW HAMPSHIRE FORESTS	SHAKER FARM RD SOUTH	117644	0	117644
SOCIETY FOR PROTECTION	OF NEW HAMPSHIRE FORESTS	SHAKER FARM RD SOUTH	108000	0	108000
SOCIETY FOR PROTECTION	OF NEW HAMPSHIRE FORESTS	THORNDIKE POND RD	8122	0	8122
SOCIETY PROTECTION OF NH FORESTS		MOUNTAIN RD REAR	12250	0	12250
SODERBERG, LLOYD R	SODERBERG, BEVERLY H	12 PROSPECT ST	48665	164274	212939
SOLER, KAREN M	CUNNINGHAM, THOMAS M	28 JENNIFER LN	48950	102665	151615
SONEY TRUST, NORMAN L & SARA J		63 MAIN ST	40661	151951	192612
SONEY TRUST, NORMAN L AND SARA J		WOODBURY HILL RD	64789	0	64789
SONEY, ALAN W	SONEY, RACHEL R GALLUP	11 DUBLIN RD	76558	143526	220084
SORBY, CARL E	SORBY, PATRICIA	16 SKYLINE DR	67082	123471	190553

Owner Name Co.grantes's Name Location Land Value Improvements Parts SOREYT TMOTHY C SOREYT TAMIY A 21 ERNLAR 4915 124588 SOREYT TMOTHY C SOREYT TAMIY A 21 ERNLAR 4915 124588 SOREYT TMOTHY C SOREXT TAMIY A 21 ERNLAR 4915 124588 SOREXT TMOTHY C SOREXT TAMIY A 27 ECHOOL STET 39888 143511 SPAND, DORENT T SOREXT TAMIY A 220557 37835 27843 SPRANC, DORENT T SPERDEL FEGORY A 52 MEWONDY CX VIEW DR 20263 27853 SPRENT, TMOTHY C SPERDEL FEGORY A 50 DUBLIN RD 39840 38845 SPRENT, TMOTHY C SPERDEL FEGORY A 50 DUBLIN RD 39840 38845 SPRENT, TMOTHY C SPERDEL FEGORY A 50 DUBLIN RD 59840 38845 SPRENT, TELS, CHIRST PARK SOURS AN R SOURS AN R 300400 38845 SPRENT, TELS, CHIRST PARK SOURS AN R SOURS AN R 300471 38460 SPRENT, SERAN R SOURS AN R		Topenty Invento	Total Assessed	Total Assessed	Total Assessed	
SOULIERE, FRANCES A MALANT, MICHELE S BE FOREST PARK 0 36312 SOULAR DE, FODD A SOURAS, FEVEN C 27 SCHOOL ST 3898 141311 SOULAR STEVEN C 27 SCHOOL ST 3898 141311 SOULAR STEVEN C 27 SCHOOL ST 3898 141311 SOULAR STEVEN C ERGERON, SHELA K 53535 NORTH ST 6553 98755 SPEIDEL, FEDWARD O SPEREN, FLOREY A 62 MANADONCK VEW DR 7364 38463 SPEREN, FLOREY A 63 MANATINE NEW DR 39840 38453 3855 SPEREN, FLOREY A 63 MANATINE NEW DR 39840 38453 3855 SPEREN, FLOREY A 64 MARTELIN N 65643 224374 SPEREN, FLOREY ALL STATE AND NO N 98700, MARSHAN Y T 16 HARRETIN N 80500 ATTINE N 39850 SPEREN, FLOREY ALL STATE AND NO N SPEREN, FLOREY ALL STATE NO NO N 80500 ATTINE NO NO N 10532 SPEREN, FLOREY ALL STATE AND NO	Owner's Name	Co_grantee's Name	Location			Parcel Value
SOLUEER, FRANCES A MALATI, MICHELE S BETOREST PARK 0 36312 SOLUEER, FRANCES A DUMORT, MONQUE M 3005 SOLUARTUM RD 77864 142439 SOLUE R, TODD A SOLUS, CHERY 27 SCHOOL ST 32892 14131 SOLUE R, TODD A SOLUS, CHERY 27 SCHOOL ST 32952 27833 SPEIDEL, EDWARD O SPERDEL, EDWARD O SPERDEL, EDWARD O 36404 36435 SPEIDEL, EDWARD O SPERDEL, EDWARD O SPERDEL, EDWARD O 36443 36443 SPEIDEL, EDWARD O SPERDEL, EDWARD O SPERDEL, EDWARD O 36464 24437 SPEIDEL, EDWARD O SPERDEL, EDWARD O 36450 24437 SPERDEL, EDWARD O SPERDEL, EDWARD O 365768 116333 SPERDEL, EDWARD O SPERDEL,		SORBY TAMMY A	21 ERIN I N	49155	124688	173843
SOULER, TODD A DUMONT, MONDUE M 380 SQLANUR ROD 73664 142469 SPLAN, STEVPL C SOULS, CHERN L 15 MULL RAN RD 5776 SC 21144 SPLAN, STEVPL C SOULS, CHERN RD 5776 SC 21144 SPLAN, STEVPL C SOULS, CHERN RD 5776 SC 21144 SPLAN, STEVPL C SSLAN, STEVPL C SSLAN, STEVPL C 2766 SC 2766 SC SPERENCY, LED, KARD O SPERENCY, SLANUR RD, STEVPL A SSLANUR RD, STEVPL C 2766 SC 2766 SC SPERENCY, TOBY W SPERENCY, SLANUR RD, STEVPL A SSLANUR REGENON TRUSTER 39640 SC 39635 SPERENCY, TOBY W SPERENCY, SLANUR REGENON TRUSTER 494 SOLINTIVI RD 5578 SC 25887 SOLINTIL ROADEL, DAWDA SPERENCY, SLANUR REGENON TRUSTER 494 SOLINTIVI RD 5574 SC 25887 SOLINTIL ROADEL, MARCH N SCANUR REGENON TRUSTER 494 SOLINTIVI RD 5574 SC 25887 SOLINTIL ROADEL, MARCH N SCANUR REGENON TRUSTER 496 SOLINTIVI RD 5574 SC 25887 SOLINTIL ROADEL, MARCH N SCANUR SCANUR NT 2584 MOLINTIAN RD 5696 SC <td< td=""><td></td><td></td><td></td><td></td><td></td><td>36312</td></td<>						36312
SOUBA, STEVEN G SOUBA, STEVEN G 27 SCHOOL ST 39889 141311 SPAND, DOREN T III MULLEN RO 57835 21944 SPAND, DOREN T III MULLEN RO 2052 27635 SPAND, DOREN T III MULLEN RO 2052 2763 SPEDEL, EDWARD O SPEREY, TOS MANDO CY USEN RATION 39840 39353 SPEREY, TOS W SPEREY, TOS MANDO CY USEN RATION 39840 39353 SPEREY, TOS W SPEREY, TOS MAN R 500 MULLIN RD 39840 39353 SPEREY, TOS W SPEREY, TOS MANDO CY USEN RATION THUST 42 SHEWYOO LIN 8002 220607 SPEREY, TOS WA SPEREY, TOS MANDO CY USEN RATION THUST 8000 MULLIN RD 60024 220607 STATANDALIZATION MANDO CHALTYNEY SPEREY, TOS MANDO CHALTYNEY 8000 MULLIN RD 60024 220607 STATANDALIZATION MANDO CHALTYNEY SUBANDANTUN RD 60024 220607 2000000 STATANDALIZATION MANDO CHALTYNEY TERERDOUCH STAT RATION RD 60024 60024 STATANDALIZATION MANDO CHALTYNEY TERERDOUCH STAT RATION RD 60024 60024						216123
SPIND, DOREEN T 93 MILLIKEN RD 5783 21944 SPAND, DOREEN T 101 MILLIKEN RD 2052 27693 SPEIDEN, FLUCKNE M BERGERON, SHEILA K 533-535 NORMAN ST 59553 39575 SPEIDEN, FLUCKNE M SPEIDEN, FLUCKNE M 630 NIN ST 59560 39563 39573 SPEIDEN, FLUCKNE M SPEIDEN, FLUCKNE MARCY J 42 SHEWKODD N 79830 13430 SPERS, TOBY W SPERS, NARCY J 42 SHEWKODD N 79863 224574 SPERS, TOBY W SPERS, NARCY J 43 SULARTON NO BORT 79863 11533 SPERS, TOBY W SPERS, NARCY J 43 SULARTON NO BORT 79863 11533 SPERS, TOBY W JEAN MERCEND TRUSTEE 35 UARTON NO BORT 99860 5947 ST PATRICS SPARISH TOTAT TASKS STOCK PETERSPOUND STOCK NO STO						181300
SPAND, DOREEN T 101 MILLIK ND 20982 27683 SPEENPY, LUCENE MA BERGERON, SHELA K 62.000.ADICK VIEW DR 7201 28.4430 SPEENPY, LUCENE MA SPEENPK, UCLENE MARD 30940 90335 90575 SPEENPK, UCLENE MARD SPEENPK, UCLENE MARD 30940 90335 90575 SPEENPK, UCLENE MARD SPEENPK, UCLENE MARD 142 SHEEWROOD UN 60643 224374 SPENDLIGED, NANCY J 142 SHEEWROOD UN 60643 224374 SOUNTUM ROAD REALTY TRUST SPENDLIGED, NANSHA 16 HARRIET UN 60643 224374 SOUNTUM ROAD REALTY TRUST SPENDL, MARSHA 1034200 170176 82286 25157 ST PATRICKS PARISH TPATRICKS PARISH 204300, MINTUR RO 1702 170176 170176 170176 1701766 170176 170166		Second, Sherre				79879
SPEEDEL, EURAPE M BERGERON, SHELLAK Statass North ST BESS3 9875 SPEEDEL, EDRARD O SPEEDERE, FAREL O, EDRARD O SPEEDEL, EDRARD O						48645
SPEIDEL, EDWARD O SPEIDEL, PECGY A 62 MONADOCK VIEW DR 7.001 28/403 SPERRY, CND J SPERRY, SUSAN R 30 JULIN ND 73870 133430 SPERRY, TOBY W SPERRY, SUSAN R 50 JULIN ND 73870 133430 SPERRY, FLAND SPERRY, SUSAN R 50 JULIN ND 73870 133430 SPERRY, FLAND SPERRY, SUSAN R 50 JULIN ND 6906 225607 SPERRY, FLAND SPERRY, SUSAN R 10 PARMET LIN 6906 225175 SPERRY, FLAND SPERRY, SUSAN R 50 JULIN ND 6908 2026 26175 SPERRE, FARCK PAREH THERRE, FARCK PAREH 10 SPERRE, FARCK PAREH 5022 26175 SPERRE, FARE, FAREH COB, SONYA M 254 MULINTAIN RD 6984 103522 SPERRE, PAREH, PAREH, FARER, PAREH, PARE, PARE		BERGERON SHELLAK				165108
SPERRY, CHAD J SPERRY,						336681
SPERRY, TOBY W SPERRY, SUSAN R 50 JUSIN PD 79820 134380 SPRNOFELD, NANCY J 14 SAFENYOODL N 80643 224374 SUNNTUR KON DREALTY TRUST SPRNOFELD, NANCY J 16 JARRY MRD 5757 STROMER, LOND REALTY TRUST SPRNOFELD, NANCY J 16 JARRY MRD 5753 STROMER, DAVIS SPRNOFELD, NANCY J 16 JARRY MRD 5753 STROMER, DAVIS SPRNOFELD, NANCY J 16 JARRY MRD 5753 STROMER, PHUD TRUSTE STROMER, CARLEY TRUSTE 16 JARRY MRD 5767 STROMER, PHUD TRUSTE STROMER, CARLEY TRUSTE 48060 94710 STROMER, PHUD TRUSTE STROMER, CARLEY TRUSTE 49060 94710 STROMER, PHUD TRUSTE STROMER, CARLEY TRUSTE 49060 94710 STROMER, PHUD TRUSTE STROMER, CARLEY TRUSTE 49060 94710 <td< td=""><td></td><td></td><td></td><td></td><td></td><td>133575</td></td<>						133575
SPRINGPIELD, DAVID A SPRINGPIELD, NANCY J 142 SHERWOOD LN 80987 228687 SPROLU, GEORGE SPROLU, MARSHA 161 HARRIET LN 6564.3 22374 SQUANTUM ROD REALTY TRUST %-LEAN M BERGERON TRUSTEE 307 AQUANTUM RD 55766 115553 ST PATRICKS PARISH PETEROPOUGH ST 69500 5347 5447 ST PATRICKS PARISH COBE, SONYA M MENDA 115254 1464624 1 ST PATRICKS PARISH COBE, SONYA M SMENDA 1152640 1 164640 1 ST PATRICKS PARISH COBE, SONYA M SMENDA 1152640 36470 3 36466 ST PATRICKS PARISH STACA, MANCY A 28 MIN ST 48000 36066 374070 ST ACK PAR, RICK A STACA, MANCY A 28 MIN ST 49005 84465 374070 STACY JR, WILLMM M STACY, NANCY A 28 MIN ST 49005 120664 STACY AR, MURCINA J TARCHER, CAROL S 38 TARCHER NCK A 100 INTRONON IN ST 500 120644 STACY AR, WILLMM M STA						214180
SPROUL, GEORGE SPROUL, MARSHA 14 ARRIET. IN 66643 224374 ST PATRICKS PARISH 80 SQUANTUM ROD REALTY TRUST 80 SQUANTUM ROD REALTY TRUST 80228 82157 ST PATRICKS PARISH 70 MAIN ST 80228 82157 ST PATRICKS PARISH 70 MAIN ST 80228 82157 ST PATRICKS PARISH 70 MAIN ST 113243 1646744 7 ST PATRICKS PARISH 00BB, SONYA M 224 MOUNTAIN RD 60064 10522 ST PATRICKS PARISH 48000 94710 94710 94700 94700 ST PATRICKS PARISH 9700C MANCY A 254 MOUNTAIN RD 65673 11080 STACY, R. WILLIAM M 37ACY, NANCY A 370 TRUACRES RD 6573 106894 STACY, R. WILLIAM M 390 BURRINGTON ST 46461 11714 STARE, PATRICK RA 390 BURRINGTON ST 46463 11714 STARE, PATRICK RA 390 BURRINGTON ST 46463 11714 STARE, PATRICK RA 390 BURRINGTON ST 46463 11714 STARE, PATRICK RA 390 BURRINGTON S						310684
SQUANTUM ROAD REALTY TRUST % JEAN M BERGERON TRUSTE SOUANTUM ROAD REALTY TRUST 5778 ST PATRICKS PARISH PTENDOR SOUANTUM RO 5778 ST PATRICKS PARISH PTENDOR SOUANTUM RO 5047 ST PATRICKS PARISH PTENDOR SOUANTUM RO 50467 ST PATRICKS PARISH COBB SONYA M 200 MOUNTAR RD 60084 ST PATRICKS PARISH STACK NAM TRUSTEE 51 MOUNTAR RD 60084 ST PATRICKS PARISH STACK NAM TRUSTEE 51 MOUNTAR RD 60084 STACY LAWUTLAM M STACK, NAMCY A 50 MOUNTAR RD 60086 STACY LAWUTLAM M STACK, NAMCY A 50 MOUNTAR RD 60086 STACK LAR RICK A STACK NAMCY A 50 MOUNTAR RD 60 RESTACK STACK LAR RICK A STARCHER, RICK A 10 BRENDAN LN 50 OI T22465 STAR PARISH, NURDINA J STARET, PATRICK A 10 BRENDAN LN 11717 STARET, PATRICK A STARET, PATRICKA 26 GILSON RD 26 GILSON RD STACK PARISH MUNARIO, LISA M 26 GILSON RD 26 GILSON RD 272485 STARET, FARLER R MUNARIO, LISA M<						290017
ST PATRICKS PARISH 87 PATRICKS PARISH 70 PATRICKS PARISH 113243 11646744 70 PATRICKS PARISH 10 PATRICKS PARISH <						172139
ST PATRICKS PARISH PTETRBOROUGH ST 8996 0.047 ST PATRICKS SOLGOL 70 MAIN ST 113243 1646744 1 ST PIERRE, ALRED R COBB, SONYA M 254 MOUNTAIN RD 60984 103222 ST PIERRE, PAUL J ST PIERRE, CARLOYN J 54 MELER ST 48800 94710 ST PIERRE, PAUL J STACY, NANCY A 13 FOREST PARK 0 36066 STACY, R, WILLIAM M STACY, NANCY A 254 MAIN ST 48073 115080 STACY R, WILLIAM M STACY, NANCY A 37 MOTELER ST 86738 115080 STACY R, WILLIAM M STACY, NANCY A 37 MATELER ST 86738 115080 STARTON, JEAN H TO CONTON DR 55970 172485 STARTON, STACY R, WILLIAM M 10 DERDNAN IN 10 DERDNAN IN 126688 STARK, DATIEL W 30 SURRINGTON ST 46613 11174 STARK, DATIEL W 30 SURRINGTON ST 46613 11174 STARK, DATIEL W 30 SURGK FILLEN N 30 SOLGAN 305344 275830 STERMER, ROLLING SON F JANUARIO, LISA M 20 SOLOL ST 46613 11744 S		% JEAN W BERGERON TRUSTEE				
ST PATRICKS SCHOOL T12428 164674 112428 164674 1 ST PIERRE, PAUL J ST PIERRE, CARLOYN J 254 MOUNTAIN RD 60984 103522 ST PIERRE, PAUL J ST PIERRE, CARLOYN J 54WHEELER ST 4800 94710 ST PIERRE, PAUL J STACY R, WILLIAM M STACY, NANCY A 256 MAIN ST 49005 84465 STACY R, WILLIAM M STACY, NANCY A SAWTELER PAR 49005 84465 STACY R, WILLIAM M STACY, NANCY A SAWTELER PAR 49005 84465 STACK R, RICK A STACHER, CAROL S 41TCLER HILL RD 5272 0 0 172485 STARCHER, RICK A STARCHER, RICK A 10 BRENDAU LN 55100 126868 1111114 STARE, DANIEL W STARCHER, RICK RA STARCHER, RICK RA 40461 1111114 1111114 111111111111111111111111111111111111						901803
ST PIERRE, ALFRED R COBB. SONYA M 254 MOUNTAIN RD 60984 103522 ST PIERRE, PAULJ ST PIERRE, PAULJ STRERRE, CARLOYN J 5WHELER ST 49800 94710 ST PIERRE, PAULJ FARRE, CARLOYN J STACY R, WILLAM M STACY, R, WILLAM M 36008 36008 STACY R, WILLAM M STACY, NANCY A 255 MAIN ST 49005 84465 STATOY R, WILLAM M STACY, NANCY A 265 MAIN ST 49005 84768 STATOY R, WILLAM M STACY, RANCY A 87737 4000 172485 STATOY R, WILLAM M STACK K, RARE N 10 D BRENDAN LIN 55100 172685 STARE, SHIAN, NIGRINI J 11 COTN DR 0 172685 111114 STARE, STARE, RANCK R 30 BLARENDATIN N 46613 111114 STARE, NARO F JANUARIO, USA MAREN N 26 SCHOOL ST 40440 7577 STARE, STARE, TROHARD HENRY 30 HARKNESS RD 78980 307741 STEINER, TROHARD HENRY 30 HARKNESS RD 78956 56444 STEINER, STREME ANDER 14 CARRIAGE PAND RD 256176 <td></td> <td></td> <td></td> <td></td> <td></td> <td>94997</td>						94997
ST PIERRE, PAUL J STACY R. WILLIAM M STACY, NANCY A 285 MAIN ST 49005 84465 STACY R, WILLIAM M STACY, NANCY A 285 MAIN ST 49005 86738 115080 STACY R, WILLIAM M STACY, NANCY A 285 MAIN ST 49005 86738 115080 STACHER, RICK A STACHER, CAROL S 48 TUEH HILL RD 89795 108694 STARCHER, RICK A STARCHER, CAROL S 48 TUEH HILL RD 5100 126868 STARCHER, RICK A STARCHER, RICK A 10 RENDAN LN 5510 126868 STARK, PATRICK R STARK, KAREN M 00 BURRNOTON ST 48613 111714 STARK, DANIEL W STARCHER, RAREN M 256 GLSON ROT ST 4040 75377 START, JASOL F JANUARIO, LISA M 256 GLSON ROT ST 4050 27674 START, RER, RANKIN W STEINER, KAREN R 126 GLSON ROT ST 4040 75377 STERING COLF LC 575 THORNOR POND RD 259475 250707 STERLING, KATHLEEN A 630 MONADNOCK VIEW DR 78137 20721						1759987
ST PIERRE, PHILIP TRUSTEE STRAM, ANN TRUSTEE 113 FOREST PARK 0 36008 STACY R, WILLIAM M STACY, NANCY A 255 MAIN ST 4005 84476 STACY R, WILLIAM M STACY, NANCY A 255 MAIN ST 4005 84738 11500 STATCO, IR, WILLIAM M STACY, RANCY A 8474E RD 86738 11500 STARCO, IR, NURGNIA J 11 CLON DR 0 172485 STARE, KARE M 30 BURNIN ST 49613 111114 STARE, NAN, NIGNIA J 30 BURNIN ST 49613 111114 STARE, NANN, NIGNIA J 30 BARKINST 49613 111114 STARE, NANN TR, RCHARD HENRY 30 BARKNESS RD 7868 27573 STEIN REV TR, RICHARD HENRY 31 HARKNESS RD 7868 307741 STEIN REV TR, RICHARD HENRY 31 HARKNESS RD 7868 307741 STEINER T, RICHARD HENRY 31 HORN RD 25000 RD 25475 15007 STEINER, TRANCHAN HENRY STEINER, KAREN R 12 GARRING RD 160649 140633 25710 STEINER, RAREN HENS, MARON I						164506
STACY JR, WILLIAM MSTACY, NANCY A295 MAIN ST4900564465STACY JR, WILLIAM MTATCY, NANCY A73 TENACRES RD86738115080STARCHER, RICK ASTARCHER, CAROL S48 TYLER HILL RD89738106894STARCHER, RICK A, NIRSINIA J11 COLTON DR0172485STARC, DANIEL W10 BURRINGTON ST48613111714STARC, DANIEL W30 BURRINGTON ST48613111714STARC, BARDAN DE256 GLSON RD365364275530STARCH, RINGVARD E12 CARRIAGE HILL DR57377376741STEDMAN II, HOWARD E13 ARRETT, PATRICIA256 GLSON RD365364275530STEIDAN ST, HOWARD E14 CARRIAGE HILL DR57370397741STEIDAN ST, HOWARD E12 ARREN R39 HARKNESS RD3656565046STEINER, ROLLIN E57 TORNING RE POND RD26356565046STEINER, ROLLIN E00 BULIN RD283310290100STERLING GOLF LC57 DUBLIN RD283310290100STERLING GOLF LC57 DUBLIN RD24373260721STERLING GOLF LC57 DUBLIN RD4138263572STERLING GOLF LC57 DUBLIN RD4138263572STERLING GOLF LC57 DUBLIN RD104486210660STERLING GOLF LC57 DUBLIN RD104486210660STERLING GOLF LC57 DUBLIN RD104486210660STERLING GOLF LC57 DUBLIN RD64 GT37373STERLING GOLF LC57 DUBLIN RD64 GT37373<						143510
STACY, JR, WILLIAM M STACY, ANCY A SAWTELLE RD 5227 0 STARTON, JEAN H THACREE RD 8678 11508 STARTON, JURGINIA J 10 59795 106894 STARESHIM, VIEGNIA J 0 BRENDAN IN 55100 126888 STARE, PATRICK R 0 0 126898 1126898 STARE, MARIN, VIEGNIA J 0 BRENDAN IN 55100 126898 STARE, PATRICK R 0 0 85304 27507 STARE, MARONE B JANUARIO, LISA M 26 SCHOOL ST 40440 75377 STERINER, TRUCHAR D HENRY 314 ARRINES SD D 7888 39906 STEINER, TRUCHAR D HENRY 575 THORNIUE POND RD 45707 287707 STEINER, TRUCHAR D HENRY 575 THORNIUE POND RD 29530 20100 STERLING GOLF LIC 50 DIBLIN RD 205475 18037 STERLING GOLF LIC 53 DUBLIN RD 234973 868976 27512 STEWART 1989 TRUST, MARINI 5142 16973 37712 3712 ST						36086
STARCHER, RICK A STARCHER, RICK ASTARCHER, CAROL S8673811508STARCHER, RICK A, VIRGINA J11 COLTON DR0172485STARCHER, RICK A, VIRGINA J10 BERDAN LIN5000126688STARK, KAREN M30 BURINGTON ST46613111714STARK, PARLET, PALL DSTARK, KAREN M30 BURINGTON ST46613111714STARK, SARDN FJANUARIO, LISA M265 GLISON RD365364275830STEINERT, PALL DSTARRETT, PATRICIA266 GLISON RD365364275830STEINAR J, HOWARD E39 HARKNESS RD78685307741STEINER, ROLLINE F, KAREN R39 HARKNESS RD7868565046STEINER, ROLLINE RUTTING RD556565046275110STEINER, ROLLIN E, SCOLLINE RUTTING RD293310290100293101STERLING, GOLF LLCJUBLIN RD293310290100293101STERLING, GOLF LLCJUBLIN RD293310290100293101STERLING, GULF LLCJUBLIN RD293310290100293101STERLING, KATHLEEN A63 MONADNOCK VIEW DR78373202212STERLING, KATHLEEN A63 MONADNOCK VIEW DR78373202212STEWART, JORNA DBSTEWART, SANDRANUTTING RD6667335976STEWART, SONDA DBSTEWART, SANDRANUTTING						133470
STARCHER, RICK A STARCHER, CAROL S 48 TVLER HILL RD 59756 108694 STARESHINA, VIRGINIA J 11 COLTON DR 0 172485 STAREK, PATRICK R STARK, KAREN M 10 BRENDAN LN 55100 126688 STARE, PATRICK R JANUARO, LISA M 26 SCHOOL ST 40440 75377 STARESHINA, NEL W 26 SCHOOL ST 40440 75377 STARESHINA, STER, RICHAR DENRY 14 CARRINGE HILL DR 57830 99906 STEIN REV TRS, RICHAR DENRY 578100 457807 227707 STEINER, STER, RICHAR DENRY 578100 457807 28707 STEINER, STER, RICHAR DENRY STEINER, KAREN R 182 NUTTING RD 26856 65046 STEINER, GOLF LLC 578 THORNIKE POND RD 226475 186037 STERLING GOLF LLC 53 DUBLIN RD 249073 26876 1 STERLING GOLF LLC 53 DUBLIN RD 78147 149793 STEWART 1988 TRUST, MARION 1 STERLING, KATHLEEN A 63 MONADNOCK VIEW DR 78373 207212 STEWART 1988 TRUST, MARION 1 STEWART, DEBORAH J 470 DUBLIN RD 149736 24973 269761		STACY, NANCY A				5227
STARE, PATRICK R STARK, KAREN M 11 COLTON DR 0 172485 STARK, PATRICK R STARK, KAREN M 10 BRENDAN LN 55100 12688 STARR, PANIEL W 30 BURRINGTON ST 49613 111714 STARR, ASON F JANUARIO, LISA M 26 SCHOOL ST 49404 75377 STARR, ASON F JANUARIO, LISA M 26 SCHOOL ST 49404 75377 STERLIN R, HOWARD E 31 HARKNESS RD 75930 99906 STEIN REV TRST, RICHARD HENRY 31 HARKNESS RD 7888 30771 STEINER, KOLIN E STEINER, KAREN R 182 NUTTING RD 65056 66046 STEINING LIN E STEINER, KAREN R 182 NUTTING RD 29970 297707 STERLING GOLF LLC STERLING R, KATHLEEN A 63 MONADNCK VIEW DR 78373 20721 STERLING R, FRANKLIN W STERLING, KATHLEEN A 63 MONADNCK VIEW DR 78373 20721 STERLING R, KATHLEEN A 53 MONADNCK VIEW DR 78373 20721 200010 STERLING R, FRANKLIN W STERLING R, KATHLEEN A 58 MONADNCK VIEW DR 7837						201818
STARR, PATRICK R STARR, KAREN M 10 BERNDAN LN 55100 126688 STARR, DANNEL W 30 BURRNDON ST 44613 11171 STARR, DANNEL W 28 SCHOOL ST 44040 75377 STARR, DANNEL W 28 SCHOOL ST 44040 75377 STARR, DANNEL W 28 SCHOOL ST 44040 75377 STEMAN II, HOWARD E 14 CARRIAGE HILL DR 57330 93906 STEINAR IN, HOWARD E 14 CARRIAGE HILL DR 57330 93906 STEINER, ROLLINE E 39 HARNNESS RD 75377 287707 STEINER, ROLLINE SON 575 THORNING FPOND RD 457397 287707 STEINER, ROLLINE SON 575 THORNING FPOND RD 293910 209100 STERLING GOLF LLC DUBLIN RD 234931 26685 66046 STERLING JR, FRANKLIN W STERLING, NATHLEEN A 63 MONADNOCK VEW DR 78137 249010 STEWART 1989 TRUST, MARION I 289 SQUANTUM RD 43132 33572 STEWART 1989 TRUST, MARION I 58 STEVART, SANDRA 7010BLIN RD 66673 59790		STARCHER, CAROL S				168489
STARR, JANSON F JANUARIO, LISA M 26 SCHOOL ST 4040 77377 STARR, JASON F, JANUARIO, LISA M 26 SCHOOL ST 4040 77377 STARR, JASON F, JAULARIO, LISA M 26 SCHOOL ST 4040 77377 STEDMAN II, HOWARD E 14 CARRIAGE HILL DR 57380 9906 STEINER, REV TRST, RICHARD HENRY 30 HARKNESS RD 78858 307741 STEINER, ROLLIN E STEINER, KAREN R 112 NUTTING RD 58866 66046 STEINER, ROLLIN E STEINER, KAREN R 112 NUTTING RD 28370 23010 STERLING GOLF LLC JUBLIN RD 283673 207212 STERLING GOLF LLC STERLING, KATHLEEN A 63 MONADNOCK VIEW DR 78147 149739 STERLING, KEVIN F STERLING, NANCY J 38 BLACKBERRY I.N 78147 149739 STEWART 1988 TRUST, MARION I TEWART 1989 TRUST, MARION I 98 START TON RD 54620 196185 STEWART 1989 TRUST, MARION I STEWART, SANDRA N NUTTING RD 2664 0 STEWART 1998 TRUST, MARION I STEWART, SANDRA N NUTTING RD 2660						172485
STARR, JASON F JAUARIO, LISA M 26 SCHOOL ST 40440 7537 STARRETT, PAUL D STARRETT, PATRICIA 266 (LSON RD 365844 275830 STEDMAN II, HOWARD E 14 CARRIAGE HILL DR 57930 9996 STEIN REV TRST, RICHARD HENRY 39 HARNESS RD 78858 307741 STEIN REV TRST, RICHARD HENRY STEINREN, ROLLIN E 39 HARNESS RD 287707 STEINREN, ROLLIN E STEINREN, KAREN R 182 NUTTING RD 58666 66946 STEINIEL, JOSEPH 406 (LMORE POND RD 203475 136037 STERLING GOLF LLC DUBLIN RD 293310 29010 STERLING JK, FRAMKLIN W STERLING, KATHLEEN A 63 MONADNOCK VIEW DR 78373 20721 STERLING, K, FRAMKLIN W STERLING, KATHLEEN A 63 MONADNOCK VIEW DR 78373 20721 STEWART 1998 TRUST, MARION I 299 SQUANTUM RD 1414739 20721 STEWART 1998 TRUST, MARION I 299 SQUANTUM RD 149439 20572 STEWART, DONALD B STEWART, SANDRA NUTTING RD 6779 13060 STEWART,		STARK, KAREN M				181788
STARRETT, PAUL D STARRETT, PAUL D \$66,USON RD \$66,364 276,303 STEDMAN IL, HOWARD E 14 CARNAGE HILL DR \$79,30 99906 STEIN REV TRST, RICHARD HENRY 39 HARKNESS RD 78858 307741 STEIN REV TRST, RICHARD HENRY 39 HARKNESS RD 78858 307741 STEINER, ROLLIN E 39 HARKNESS RD 78858 307741 STEINER, ROLLIN E 162 AUTTING RD \$5656 66046 STEINER, ROLLIN E 162 AUTTING RD 29330 209100 STERLING GOLF LLC DUBLIN RD 234973 868876 1 STERLING KEVIN F STERLING, KATHLEEN A 63 MONADNOCK VIEW DR 78147 1493793 STEWART 1988 TRUST, MARION I 298 SOLANTUM RD 78147 1493793 STEWART 1988 TRUST, MARION I 96 STRATTON RD 54620 196185 STEWART 1988 TRUST, MARION I 97 STRATTON RD 54620 196185 STEWART, DONALD B STEWART, SANDRA NUTTING RD 6673 59790 STEWART, DONALD B STEWART, SANDRA M NUTTING RD 6674						160327
STEDMAN II, HOWARD E 14 CARRIAGE HILL DR 5730 99906 STEIN REV TRST, RICHARD HENRY 39 HARKNESS RD 755 THORNDIKE POND RD 457907 287707 STEIN REV, RULL E STEINRE, ROLLINE E 575 THORNDIKE POND RD 45565 65046 STEINRER, ROLLINE E 406 GLMORE POND RD 29310 290100 STEINRE, ROLLINE E 50 DUBLIN RD 293310 200100 STERLING GOLF LLC 53 DUBLIN RD 293310 200712 STERLING, ROLF LLC 53 DUBLIN RD 78147 149739 STERLING, REVIN F STERLING, NANCY J 38 BLACKBERRY LN 78147 149739 STERLING, KEVIN F STERLING, NANCY J 38 BLACKBERRY LN 78147 149739 STEWART 1998 TRUST, MARION I 299 SQUANTUM RD 41382 83572 STEWART, SANDRA NIL 96 STRATTON RD 54620 9660 STEWART, DEBRA A 35 MONADNCK VIEW DR 67939 133010 STEWART, DONALD B STEWART, SANDRA NUTTING RD 6673 60673 STEWART, DONALD B STEWART, SANDRA M NUTTING RD 66673 59790 STEWART, DONALD B						115817
STEINREV TRST. RICHARD HENRY 39 HARKNESS RD 78658 307741 STEINBERG, PENNY NESSON 575 THORNOIKE POND RD 4570 (28770) STEINBERG, PENNY NESSON 575 THORNOIKE POND RD 256475 136037 STEINBERG, OLF LLC DUBLIN RD 293310 29010 (1900) 293310 29010 29010) 29118 29118 29118 29118 29118 29118 29118 29118 29118 29118 29118 29118 29118		STARRETT, PATRICIA				641194
STEINBERG, PENNY NESSON 575 THORNDIKE POND RD 457907 287707 STEINER, ROLLIN E 182 NUTTING RD 58565 65046 STEINFIELD, JOSEPH DUBLIN RD 293310 290100 STERLING GOLF LLC DUBLIN RD 234373 266876 1 STERLING SOLF LLC STERLING, KATHLEEN A 63 MONADNOCK VIEW DR 78373 207212 STERLING JR, FRANKLIN W STERLING, NANCY J 38 BLACKBERRY LN 78373 207212 STEWART 1998 TRUST, MARION I 299 SQUANTUM RD 78373 207212 STEWART 1998 TRUST, MARION I 299 SQUANTUM RD 41382 83572 STEWART 1998 TRUST, MARION I 299 SQUANTUM RD 41382 83572 STEWART DEBRA A 50 MONADNOCK VIEW DR 67979 133010 STEWART, DONALD B STEWART, SANDRA NUTTING RD 66797 133010 STEWART, DONALD B STEWART, SANDRA NUTTING RD 6674 0 STEWART, DONALD B STEWART, SANDRA NUTTING RD 60673 59790 STEWART, DONALD B STEWART, SANDRA	STEDMAN II, HOWARD E		14 CARRIAGE HILL DR			157836
STEINER, ROLLINE STEINER, KAREN R 182 NUTTING RD 58565 65046 STEINFIELD, JOSEPH 406 GILMORE POND RD 29310 290100 STERLING GOLF LLC 53 DUBLIN RD 293473 868876 1 STERLING, RFANKLIN W STERLING, KATHLEEN A 63 MONADNOCK VIEW DR 7833 207212 STERLING, KEVIN F STERLING, NANCY J 38 BLACKBERRY LN 78147 149739 STEWART 1998 TRUST, MARION I 299 SQUANTUM RD 78147 149739 STEWART 1998 TRUST, MARION I 299 SQUANTUM RD 54666 210660 STEWART 1998 TRUST, MARION I 5470 NRD 54666 210660 STEWART 1998 TRUST, MARION I 5470 NRD 54666 210660 STEWART 1998 TRUST, MARION I 5467 NO RD 5466 210660 STEWART, DONALD B STEWART, SANDRA NUTTING RD 7602 148936 STEWART, DONALD B STEWART, SANDRA NUTTING RD 60673 59790 STEWART, DONALD B STEWART, SANDRA NUTTING RD 60673 59790 STEWART, DONALD B						386599
STEINFIELD_JOSEPH 406 GILMORE POND RD 205475 136037 STERLING GOLF LLC DUBLIN RD 293310 293100 STERLING GOLF LLC 53 DUBLIN RD 293310 298100 STERLING, R, FRANKLIN W STERLING, KATHLEEN A 63 MONADNOCK VIEW DR 78373 207212 STERLING, KEVIN F STERLING, NANCY J 38 BLACKBERRY LNN 78147 149739 STEWART 1998 TRUST, MARION I 299 SOUANTUM RD 41382 83572 STEWART 1998 TRUST, MARION I 96 STRATTON RD 54620 19660 STEWART SR, WILLIAM C STEWART, DEBORAH J 470 DUBLIN RD 67979 133010 STEWART, DONALD B STEWART, SANDRA NUTTING RD 766 0 STEWART, DONALD B STEWART, SANDRA NUTTING RD 2667 0 STEWART, DONALD B STEWART, SANDRA NUTTING RD 2665 0 STEWART, DONALD B STEWART, SANDRA NUTTING RD 2665 0 STEWART, DONALD B STEWART, SANDRA NUTTING RD 2665 0 STEWART, DONALD B STEWART, SANDRA 100 ANTUM RD 2665 0	STEINBERG, PENNY NESSON		575 THORNDIKE POND RD	457907	287707	745614
STERLING GOLF LLC DUBLIN RD 293301 290100 STERLING GOLF LLC 53 DUBLIN RD 234973 88676 1 STERLING, RF, RANKLIN W STERLING, KATHLEEN A 63 MONADNOCK VIEW DR 78373 20721 STERLING, KE VIN F STERLING, NANCY J 38 BLACKBERRY LN 78173 20721 STEWART 1998 TRUST, MARION I 299 SQUANTUM RD 1482 83572 STEWART 1998 TRUST, MARION I 96 STRATTON RD 54620 196185 STEWART 1998 TRUST, MARION I 35 MONADNOCK VIEW DR 673979 133010 STEWART, DOBRA A 35 MONADNOCK VIEW DR 67679 148936 STEWART, DONALD B STEWART, SANDRA NUTTING RD 60673 59790 STEWART, DONALD B STEWART, SANDRA NUTTING RD 2655 0 STEWART, DONALD B STEWART, SANDRA SQUANTUM RD 2655 0 STEWART, DONALD B STEWART, SANDRA SQUANTUM RD 2655 0 STEWART, DONALD B STEWART, SANDRA SQUANTUM RD 2655 0 STEWART, DONALD B STEWART, SANDRA SQUANTUM RD 26550 0	STEINER, ROLLIN E	STEINER, KAREN R	182 NUTTING RD	58565	65046	123611
STERLING GOLF LLC 53 DUBLIN RD 234973 868876 1 STERLING JR, FRANKLINW STERLING, KATHLEEN A 63 MONADNOCK VIEW DR 78373 207212 STERLING, KEVIN F STERLING, NARLOCY J 38 BLACKBERRY LN 78147 149739 STEWART 1998 TRUST, MARION I 299 SQUANTUM RD 78142 88572 STEWART 1998 TRUST, MARION I 299 SQUANTUM RD 54620 196185 STEWART 1998 TRUST, MARION I 54620 196185 10660 STEWART 1998 TRUST, MARION I 54620 10660 106486 210660 STEWART SR, WILLIAM C STEWART, DEBCA H 470 DUBLIN RD 106486 210660 STEWART, DONALD B STEWART, SANDRA M NUTTING RD 76025 148936 STEWART, DONALD B STEWART, SANDRA M NUTTING RD 66673 59990 STEWART, DONALD B STEWART, SANDRA M NUTTING RD 2665 0 STEWART, DONALD B STEWART, DEBORAH J SQUANTUM RD 1708 0 STEWART, DONALD B STEWART, DEBORAH J SQUANTUM RD 1708 0 STEWART, DONALD B STEWART, DEBORAH J SQUANTUM	STEINFIELD, JOSEPH		406 GILMORE POND RD	205475	136037	341512
STERLING, K, FRANKLIN W STERLING, KATHLEEN A 63 MONADNOCK VIEW DR 78373 20721 STERLING, KEVIN F STERLING, NANCY J 38 BLACKBERRY LN 78147 149739 STEWART 1998 TRUST, MARION I 299 SQUANTUM RD 41322 83572 STEWART 1998 TRUST, MARION I 96 STRATTON RD 54620 196185 STEWART, DEBRA A 96 STRATTON RD 54620 196185 STEWART, DEBRA A 35 MONADNOCK VIEW DR 67979 133010 STEWART, DONALD B STEWART, SANDRA 75025 148936 STEWART, DONALD B STEWART, SANDRA NUTTING RD 2674 0 STEWART, DONALD B STEWART, SANDRA M NUTTING RD 2667 0 STEWART, DONALD B STEWART, SANDRA M NUTTING RD 2667 0 STEWART, DONALD B STEWART, SANDRA M NUTTING RD 2665 0 STEWART, SANDRA M STEWART, SANDRA 10 NARD 2550 0 STEWART, SANDRA M STEWART, SANDRA M 10 PARADISE LN 0 10 STEWART, SANDRA M S	STERLING GOLF LLC		DUBLIN RD	293310	290100	583410
STERLING, KÉVIN F STERLING, NANCY J 38 BLACKBERRY LN 78147 149739 STEWART 1998 TRUST, MARION I 299 SQUANTUM RD 41382 83572 STEWART 1998 TRUST, MARION I 96 STRATTON RD 54620 196185 STEWART SR, WILLIAM C STEWART, DEBORAH J 470 DUBLIN RD 108486 210660 STEWART, DEBRA A 35 MONADNOCK VIEW DR 67979 138910 STEWART, DONALD B 31 HUNT RD 766 0 STEWART, DONALD B STEWART, SANDRA NUTTING RD 66673 59790 STEWART, DONALD B STEWART, SANDRA M NUTTING RD 2664 0 STEWART, DONALD B STEWART, SANDRA M NUTTING RD 2665 0 STEWART, DONALD B STEWART, SANDRA M 117 NUTTING RD 2665 0 STEWART, DONALD B STEWART, SANDRA M 149739 2650 0 STEWART, DONALD B STEWART, SANDRA M 1000000000000000000000000000000000000	STERLING GOLF LLC		53 DUBLIN RD	234973	868876	1103849
STEWART 1998 TRUST, MARION I 299 SQUANTUM RD 41382 83572 STEWART 1998 TRUST, MARION I 96 STRATTON RD 54620 196185 STEWART 1998 TRUST, MARION I 96 STRATTON RD 108486 210660 STEWART, DEBRA A 35 MONADNOCK VIEW DR 67979 133010 STEWART, DONALD B STEWART, SANDRA NUTTING RD 766 0 STEWART, DONALD B STEWART, SANDRA NUTTING RD 2674 0 STEWART, DONALD B STEWART, SANDRA NUTTING RD 2667 59790 STEWART, DONALD B STEWART, SANDRA NUTTING RD 2665 0 STEWART, DONALD B STEWART, SANDRA 37 NUTTING RD 60673 59790 STEWART, DONALD B STEWART, DONALD B 30 QUANTUM RD 2550 0 STEWART, WILLIAM C STEWART, DEBORAH J SQUANTUM RD 1708 0 STEWART, WILLIAM C STEWART, DEBORAH J SQUANTUM RD 48613 24120 STONE, ROY G STEWART, DANCY A 10 PARADISE LN 49267 123693 STONE, ROY	STERLING JR, FRANKLIN W	STERLING, KATHLEEN A	63 MONADNOCK VIEW DR	78373	207212	285585
STEWART 1998 TRUST, MARION I 96 STRATTON RD 54620 196185 STEWART SR, WILLIAM C STEWART, DEBCA A 108486 210660 STEWART, DEBRA A 35 MONADNOCK VIEW DR 67979 133010 STEWART, DONALD B 43 HUNT RD 75025 148936 STEWART, DONALD B STEWART, SANDRA NUTTING RD 2674 0 STEWART, DONALD B STEWART, SANDRA M NUTTING RD 60673 59790 STEWART, DONALD B STEWART, SANDRA M NUTTING RD 60673 59790 STEWART, DONALD B STEWART, DONALD B SULVART, DONALD B 300 NOT NUTTING RD 2865 0 STEWART, SANDRA M STEWART, DONALD B SULVART, DEBORAH J SQUANTUM RD 10 2865 0 STEWART, SANDRA M SULVART, DEBORAH J SQUANTUM RD 10 324120 STEWART, SANDRA M SULVART, DEBORAH J SQUANTUM RD 48613 24120 STONE, ROY G STONE, NANCY A 10 PARADISE LN 49267 123693 STONE, ROY G STONE, NANCY A 10 MAIN ST	STERLING, KEVIN F	STERLING, NANCY J	38 BLACKBERRY LN	78147	149739	227886
STEWART SR, WILLIAM CSTEWART, DEBORAH J470 DUBLIN RD108486210660STEWART, DEBRA A35 MONADNOCK VIEW DR67979133010STEWART, DONALD BSTEWART, SANDRA43 HUNT RD7502148936STEWART, DONALD BSTEWART, SANDRA MNUTTING RD26740STEWART, DONALD BSTEWART, SANDRA MNUTTING RD266740STEWART, DONALD BSTEWART, SANDRA MNUTTING RD28650STEWART, DONALD BSTEWART, SANDRA MSUQANTUM RD28650STEWART, SANDRA MSTEWART, SANDRA M43 HUNT RD25500STEWART, SANDRA MSTEWART, DEBORAH JSQUANTUM RD17080STEWART, SANDRA MSTEWART, DEBORAH JSQUANTUM RD12.689324120STEWART, SANDRA MSTEWART, DEBORAH J10 PARADISE LN4861324120STONE REVOC TRUST, JOHN AND HELEN10 PARADISE LN49267123693STONE, ROY GSTONE, NANCY A10 PARADISE LN49267123693STONE, ROY GSTONE, NANCY A10 MAIN ST0146060STONE, ROY GSTONE, NANCY A255 MOUNTAIN RD63525132922STOWELL REALTY LP% JAMES N STROWELLSHAKER FARM RD SOUTH REAR2380STOWELL REALTY LP% JAMES S FREDERICKSHAKER FARM RD SOUTH REAR2380STRAIGHT, CHAD ASTRAIGHT, RACHEL D18 HIGHLAND AVE4298287613	STEWART 1998 TRUST, MARION I		299 SQUANTUM RD	41382	83572	124954
STEWART, DEBRA A35 MONADNOCK VIEW DR67979133010STEWART, DONALD B43 HUNT RD75025148936STEWART, DONALD BSTEWART, SANDRANUTTING RD26740STEWART, DONALD BSTEWART, SANDRA MNUTTING RD26740STEWART, DONALD BSTEWART, SANDRA M317 NUTTING RD6067359790STEWART, DONALD BSTEWART, SANDRA317 NUTTING RD26550STEWART, SANDRA MSQUANTUM RD265500STEWART, WILLIAM CSTEWART, DEBORAH JSQUANTUM RD17080STILL BROTHERS CONTRACTING LLC67 SQUANTUM RD4861324120STONE, RAVGSTONE, NANCY A10 PARADISE LN49267123693STONE, ROY GSTONE, NANCY A10 MAIN ST0146060STONE, ROY GSTONE, NANCY A255 MOUNTAIN RD63525132922STOWELL, JOSEPH% JAMES S FREDERICKSHAKER FARM RD SOUTH REAR5280STRAIGHT, CHAD ASTRAIGHT, RACHEL D18 HIGHLAND AVE4298287613	STEWART 1998 TRUST, MARION I		96 STRATTON RD	54620	196185	250805
STEWART, DONALD B43 HUNT RD75025148936STEWART, DONALD BSTEWART, SANDRANUTTING RD7660STEWART, DONALD BSTEWART, SANDRA MNUTTING RD26740STEWART, DONALD BSTEWART, SANDRA317 NUTTING RD6067359790STEWART, DONALD BSTEWART, SANDRA317 NUTTING RD28650STEWART, SANDRA MSQUANTUM RD286500STEWART, SANDRA MSQUANTUM RD286500STEWART, SANDRA MSQUANTUM RD286500STEWART, SANDRA MSQUANTUM RD4861324120STEWART, SONDRA MSSTEWART, DEBORAH J67 SQUANTUM RD4861324120STONE REVOC TRUST, JOHN AND HELEN10 PARADISE LN49267123693STONE, ROY GSTONE, NANCY A10 MAIN ST0117106STONE, ROY GSTONE, NANCY A255 MOUNTAIN RD63525132922STOWELL, JOSEPH% JAMES S FREDERICKSHAKER FARM RD SOUTH REAR293240STRAIGHT, CHAD ASTRAIGHT, RACHEL D18 HIGHLAND AVE4298287613	STEWART SR, WILLIAM C	STEWART, DEBORAH J	470 DUBLIN RD	108486	210660	319146
STEWART, DONALD BSTEWART, SANDRANUTTING RD7660STEWART, DONALD BSTEWART, SANDRA MNUTTING RD26740STEWART, DONALD BSTEWART, SANDRA M317 NUTTING RD6067359790STEWART, DONALD BSTEWART, SANDRA317 NUTTING RD28650STEWART, DONALD BSTEWART, SANDRA43 HUNT RD25500STEWART, SANDRA M43 HUNT RD255000STEWART, WILLIAM CSTEWART, DEBORAH JSQUANTUM RD17080STILL BROTHERS CONTRACTING LLCSTEWART, DEBORAH J67 SQUANTUM RD4861324120STONE REVOC TRUST, JOHN AND HELEN10 PARADISE LN4861324120STONE, MARK10 PARADISE LN54967117106STONE, ROY GSTONE, NANCY A10 MAIN ST0146060STONE, ROY GSTONE, NANCY A255 MOUNTAIN RD4350STONE, ROY GSTONE, NANCY A555 MOUNTAIN RD63525132922STOWELL, JOSEPH% JAMES S FREDERICKSHAKER FARM RD SOUTH REAR5280STRAIGHT, CHAD ASTRAIGHT, RACHEL D18 HIGHLAND AVE4298287613	STEWART, DEBRA A		35 MONADNOCK VIEW DR	67979	133010	200989
STEWART, DONALD BSTEWART, SANDRANUTTING RD7660STEWART, DONALD BSTEWART, SANDRA MNUTTING RD26740STEWART, DONALD BSTEWART, SANDRA M317 NUTTING RD6067359790STEWART, DONALD BSTEWART, SANDRA317 NUTTING RD28650STEWART, DONALD BSTEWART, SANDRA43 HUNT RD28650STEWART, SANDRA M43 HUNT RD25500STEWART, WILLIAM CSTEWART, DEBORAH JSQUANTUM RD17080STILL BROTHERS CONTRACTING LLCSTEWART, DEBORAH J67 SQUANTUM RD4861324120STONE REVOC TRUST, JOHN AND HELEN10 PARADISE LN4861324120STONE, MARK10 MAIN ST0146060STONE, ROY GSTONE, NANCY A10 MAIN ST0146060STONE, ROY GSTONE, NANCY A255 MOUNTAIN RD450STONE, ROY GSTONE, NANCY ASHAKER FARM RD SOUTH REAR23240STOWELL, JOSEPH% JAMES S FREDERICKSHAKER FARM RD SOUTH REAR5280STRAIGHT, CHAD ASTRAIGHT, RACHEL D18 HIGHLAND AVE4298287613			43 HUNT RD			223961
STEWART, DONALD BSTEWART, SANDRA MNUTTING RD26740STEWART, DONALD BSTEWART, SANDRA317 NUTTING RD6067359790STEWART, DONALD BSQUANTUM RD28650STEWART, SANDRA M43 HUNT RD25500STEWART, WILLIAM CSTEWART, DEBORAH JSQUANTUM RD17080STILL BROTHERS CONTRACTING LLC67 SQUANTUM RD4861324120STONE REVOC TRUST, JOHN AND HELEN10 PARADISE LN49267123693STONE, MARK12 AMBOY CIR449267117106STONE, ROY GSTONE, NANCY A10 MAIN ST0146060STONE, ROY GSTONE, NANCY A2555 MOUNTAIN RD450STONE, ROY GSTONE, NANCY A2555 MOUNTAIN RD450STONE, ROY GSTONE, NANCY ASHAKER FARM RD SOUTH REAR293240STOWELL REALTY LP% JAMES S FREDERICKSHAKER FARM RD SOUTH REAR293240STOWELL, JOSEPH% JAMES S FREDERICKSHAKER FARM RD SOUTH REAR5280STRAIGHT, CHAD ASTRAIGHT, RACHEL D18 HIGHLAND AVE4298287613		STEWART, SANDRA	NUTTING RD	766		766
STEWART, DONALD BSTEWART, SANDRA317 NUTTING RD6067359790STEWART, DONALD BSQUANTUM RD28650STEWART, SANDRA M43 HUNT RD25500STEWART, WILLIAM CSTEWART, DEBORAH JSQUANTUM RD17080STILL BROTHERS CONTRACTING LLC67 SQUANTUM RD4861324120STONE, REVOC TRUST, JOHN AND HELEN10 PARADISE LN49267123693STONE, MARK12 AMBOY CIR54976117106STONE, ROY GSTONE, NANCY A10 MAIN ST0146060STONE, ROY GSTONE, NANCY A255 MOUNTAIN RD450STONE, ROY GSTONE, NANCY A255 MOUNTAIN RD3292232922STONE, ROY GSTONE, NANCY A255 MOUNTAIN RD3292232922STOWELL REALTY LP% JAMES S FREDERICKSHAKER FARM RD SOUTH REAR293240STOWELL, JOSEPH% JAMES S FREDERICKSHAKER FARM RD SOUTH REAR5280STRAIGHT, CHAD ASTRAIGHT, RACHEL D18 HIGHLAND AVE4298287613					0	2674
STEWART, DONALD BSQUANTUM RD28650STEWART, SANDRA M43 HUNT RD25500STEWART, WILLIAM CSTEWART, DEBORAH JSQUANTUM RD17080STILL BROTHERS CONTRACTING LLC67 SQUANTUM RD170824120STONE, REVOC TRUST, JOHN AND HELEN10 PARADISE LN49267123693STONE, MARK12 AMBOY CIR54976117106STONE, ROY GSTONE, NANCY A10 MAIN ST0146060STONE, ROY GSTONE, NANCY A255 MOUNTAIN RD450STONE, ROY GSTONE, NANCY A255 MOUNTAIN RD450STONE, ROY GSTONE, NANCY ASHAKER FARM RD SOUTH REAR293240STOWELL REALTY LP% JAMES S FREDERICKSHAKER FARM RD SOUTH REAR293240STOWELL, JOSEPH% JAMES S FREDERICKSHAKER FARM RD SOUTH REAR5280STRAIGHT, CHAD ASTRAIGHT, RACHEL D18 HIGHLAND AVE4298287613					59790	120463
STEWART, SANDRA M43 HUNT RD25500STEWART, WILLIAM CSTEWART, DEBORAH JSQUANTUM RD17080STILL BROTHERS CONTRACTING LLC67 SQUANTUM RD4861324120STONE REVOC TRUST, JOHN AND HELEN10 PARADISE LN49267123693STONE, MARK12 AMBOY CIR54976117106STONE, ROY GSTONE, NANCY A10 MAIN ST0146060STONE, ROY GSTONE, NANCY A01460600STONE, ROY GSTONE, NANCY A255 MOUNTAIN RD63525132922STOWELL REALTY LP% JAMES M STOWELLSHAKER FARM RD SOUTH REAR293240STOWELL, JOSEPH% JAMES S FREDERICKSHAKER FARM RD SOUTH REAR5280STRAIGHT, CHAD ASTRAIGHT, RACHEL D18 HIGHLAND AVE4298287613	,					2865
STEWART, WILLIAM CSTEWART, DEBORAH JSQUANTUM RD17080STILL BROTHERS CONTRACTING LLC67 SQUANTUM RD4861324120STONE REVOC TRUST, JOHN AND HELEN10 PARADISE LN49267123693STONE, MARK12 AMBOY CIR54976117106STONE, ROY GSTONE, NANCY A10 MAIN ST0146060STONE, ROY GSTONE, NANCY A014606014000STONE, ROY GSTONE, NANCY A0142001000000000000000000000000000000000000						2550
STILL BROTHERS CONTRACTING LLC67 SQUANTUM RD4861324120STONE REVOC TRUST, JOHN AND HELEN10 PARADISE LN49267123693STONE, MARK12 AMBOY CIR54976117106STONE, ROY GSTONE, NANCY A10 MAIN ST0146060STONE, ROY GSTONE, NANCY A0146060STONE, ROY GSTONE, NANCY A255 MOUNTAIN RD450STONE, ROY GSTONE, NANCY A255 MOUNTAIN RD3525132922STONE, ROY GSTONE, NANCY ASTAMES M STOWELLSHAKER FARM RD SOUTH REAR293240STOWELL REALTY LP% JAMES S FREDERICKSHAKER FARM RD SOUTH REAR5280STRAIGHT, CHAD ASTRAIGHT, RACHEL D18 HIGHLAND AVE4298287613		STEWART DEBORAH			-	1708
STONE REVOC TRUST, JOHN AND HELEN 10 PARADISE LN 49267 123693 STONE, MARK 12 AMBOY CIR 54976 117106 STONE, ROY G STONE, NANCY A 10 MAIN ST 0 146060 STONE, ROY G MOUNTAIN RD 45 0 STONE, ROY G STONE, NANCY A 255 MOUNTAIN RD 3525 132922 STONE, ROY G STONE, NANCY A SHAKER FARM RD SOUTH REAR 29324 0 STOWELL REALTY LP % JAMES M STOWELL SHAKER FARM RD SOUTH REAR 2528 0 STOWELL, JOSEPH % JAMES S FREDERICK SHAKER FARM RD SOUTH REAR 528 0 STRAIGHT, CHAD A STRAIGHT, RACHEL D 18 HIGHLAND AVE 42982 87613		oremati, beboroarto			v	72733
STONE, MARK 12 AMBOY CIR 54976 117106 STONE, ROY G STONE, NANCY A 10 MAIN ST 0 146060 STONE, ROY G MOUNTAIN RD 45 0 STONE, ROY G STONE, NANCY A 255 MOUNTAIN RD 36325 132922 STONEL REALTY LP % JAMES M STOWELL SHAKER FARM RD SOUTH REAR 29324 0 STONELL, JOSEPH % JAMES S FREDERICK SHAKER FARM RD SOUTH REAR 528 0 STRAIGHT, CHAD A STRAIGHT, RACHEL D 18 HIGHLAND AVE 42982 87613						172960
STONE, ROY GSTONE, NANCY A10 MAIN ST0146060STONE, ROY GMOUNTAIN RD450STONE, ROY GSTONE, NANCY A255 MOUNTAIN RD63525132922STOWELL REALTY LP% JAMES M STOWELLSHAKER FARM RD SOUTH REAR293240STOWELL, JOSEPH% JAMES S FREDERICKSHAKER FARM RD SOUTH REAR5280STRAIGHT, CHAD ASTRAIGHT, RACHEL D18 HIGHLAND AVE4298287613						172082
STONE, ROY GMOUNTAIN RD450STONE, ROY GSTONE, NANCY A255 MOUNTAIN RD63525132922STOWELL REALTY LP% JAMES M STOWELLSHAKER FARM RD SOUTH REAR293240STOWELL, JOSEPH% JAMES S FREDERICKSHAKER FARM RD SOUTH REAR5280STRAIGHT, CHAD ASTRAIGHT, RACHEL D18 HIGHLAND AVE4298287613		STONE NANCY A				146060
STONE, ROY GSTONE, NANCY A255 MOUNTAIN RD63525132922STOWELL REALTY LP% JAMES M STOWELLSHAKER FARM RD SOUTH REAR293240STOWELL, JOSEPH% JAMES S FREDERICKSHAKER FARM RD SOUTH REAR5280STRAIGHT, CHAD ASTRAIGHT, RACHEL D18 HIGHLAND AVE4298287613						45
STOWELL REALTY LP% JAMES M STOWELLSHAKER FARM RD SOUTH REAR293240STOWELL, JOSEPH% JAMES S FREDERICKSHAKER FARM RD SOUTH REAR5280STRAIGHT, CHAD ASTRAIGHT, RACHEL D18 HIGHLAND AVE4298287613		STONE NANCY A				45 196447
STOWELL, JOSEPH% JAMES S FREDERICKSHAKER FARM RD SOUTH REAR5280STRAIGHT, CHAD ASTRAIGHT, RACHEL D18 HIGHLAND AVE4298287613						
STRAIGHT, CHAD A STRAIGHT, RACHEL D 18 HIGHLAND AVE 42982 87613					•	29324
						528
3/U SOLANDUM RD 5/00/ 1666/0		SIRAIGHI, RACHEL D				130595
	STRAITIFF REV TRST, HELEN C		349 SQUANTUM RD	57924	166640	224564

	r operty invent		Total Assessed		
Owner's Name	Co_grantee's Name	Location	Land Value	Improvements	Parcel Value
STRAITIFF, ALFRED R	STRAITIFF, DOROTHY E	50 CHARLONNE ST	47791	199756	247547
STRATTON PLACE CONDOMINIUM	UNIT OWNERS ASSOC	13 STRATTON RD	0	0	0
STRATTON, ALBERT G		3 MARK ST	41610	23531	65141
STRATTON, FREDRICK	STRATTON, NANCY	141 MAIN ST	42430	119352	161782
STRATTON, KERMITA		16 NORTH LOT RD	49114	116261	165375
STRATTON, RICHARD C	STRATTON, PATRICIA M	362-364 MAIN ST	4253	0	4253
STREICHER, GEORGE W	STREICHER, JEAN A	7 WINDING BROOK RD	54472	100143	154615
STRICKLAND, DONALD W	STRICKLAND, ELISE M	577 THORNDIKE POND RD	375623	176465	552088
STRIGLE, MATTHEW R	,,,	9 WHITE RD	39913	89232	129145
STRONG JR, TRUST, ROBERT K		SANDERS RD (REAR)	210	0	210
STRUBE, OLIVER C		377 GREAT RD	71691	193271	264962
STUART, ANNE		THORNDIKE POND RD	13329	8184	21513
STUART, ANNE		517 THORNDIKE POND RD	84681	173509	258190
STURGES, PAUL	STURGES, SUSAN	3 WINDY FIELDS LN	48163	139603	187766
SULLIVAN REV TRUST, DAVID B	SULLIVAN REV TRUST, ELIZABETH B	438 GILMORE POND RD	275213	413495	688708
SULLIVAN, EDWARD J	SULLIVAN, JANET A	159 CRESTVIEW DR	74538	176522	251060
SULLIVAN, JOANNE	SULLIVAN, GILLIAN S	21 RIVER ST	41988	158854	200842
SULLIVAN, LAURENCE E	SULLIVAN, ROBIN L	21 SCOTT POND RD	67273	187172	254445
SUPERINTENDENT OF SCHOOLS	SOLLIVAN, ROBIN L	18 SCHOOL ST	202131	2674034	2876165
			68833		
SUPRENANT, EDWARD J SWENSEN LIVING TRUST	SUPRENANT, JULIA	53 MILLIKEN RD 13 STRATTON RD #D	000000	116042 169469	184875 169469
	SWENSON, KARISSA L			127173	
SWENSON, ERIK J		68 MICHIGAN RD	58265		185438
SWENSON, PAUL R	SWENSON, ELAINE M	DUBLIN RD	367	0	367
SWENSON, PAUL R	SWENSON, ELAINE M	DUBLIN RD	346		346
SWINGLE, PATRICIA		399 FITZWILLIAM RD	76963	153032	229995
SWITTER, DOANLD J	SWITTER, STELLA S	RIVER ST	6000	0	6000
SWITTER, DONALD J		MOWER RD	148920	0	148920
SWORDS, ROBERT W	SWORDS, BELINDA	12 ST JEAN ST	41141	84255	125396
SYMONOWICZ, THEODORE J	SYMONOWICZ, CAROL A	177 DEAN FARM RD	70603	133287	203890
SYRJANEN, BARRY W	SYRJANEN, CYNTHIA G	36 MELISSA CR	0	153305	153305
SZMYT, JOSEPH A	SZMYT, RUTH L	99 FOREST PARK	0	39608	39608
TAAFFE, PAUL K	TAAFFE, DEBRA P	86 TOWN FARM RD	60984	155165	216149
TABOR, YVONNE M		95 PETERBOROUGH ST	51113	175879	226992
TAC PROPERITES INC		79 TURNPIKE RD	38768	87651	126419
TAC PROPERTIES INC		7 KNIGHT ST	76120	567634	643754
TAC PROPERTIES INC		TURNPIKE RD	608	0	608
TAFT, HOWLAND G	EXECUTOR TO H G TAFT ESTATE	20-22 TAFT RD	104631	97958	202589
TANNER, W BARRY	TANNER, MONIQUE	371 MAIN ST	63674	192088	255762
TAPPLY, JODI		37 FIRST TAVERN RD	67082	187473	254555
TARR JR, WESLEY R		577 FITZWILLIAM RD	70033	158492	228525
TAYLOR IRREVOCABLE TRUST, MARION A		355 RIVER ST	54352	61692	116044
TAYLOR, DONOVAN G	TAYLOR, CAROLE A	8 AETNA ST	54249	110122	164371
TAYLOR, RONALD	TAYLOR, SANDRA	114 FOREST PARK	0	30262	30262
TAYLOR, VERNON P	TAYLOR, BEVERLY A	66 SQUANTUM RD	47791	92951	140742
TEBO, SHARON MARIE	SLIWOSKI, ELLEN & W.R PUTNAM	362 WOODBOUND RD	54784	6912	61696
TEIXEIRA, ANDREW L	TEIXEIRA, RACHAL R	3 ST JEAN ST	40658	113093	153751
TELEFLEX INC		48 PLANTATION DR	125496	276557	402053
TELEFLEX INC		50 PLANTATION DR	312486	1098209	1410695
TEMPONE JR, JOHN F	TEMPONE, KATHERINE H	35 HOWARD HILL RD	49070	124085	173155
TENCATI, ALLEN P	NIELSEN, GLADYS M	339-341 WOODBOUND RD	125273	134833	260106
TENTERS, MICHAEL C	TENTERS, NICOLLE R	374 SQUANTUM RD	43560	165310	208870
TENTERS, PETER P	TENTERS, SHIRLEY J	79 HIGHLAND AVE	49700	143374	193074
THE PARK THEATRE		19 MAIN ST	43700	78202	78202
THE PARK THEATRE		19 MAIN ST	71736	15640	87376
THEPLAMA SR, JIRASAK M	THEPLAMA, ALISA N	14 BETH CR	94799	165258	260057
THEPLAMA SK, JIKASAK M THIBAUDEAU ET AL, MICHAEL H		62 HIGHLAND AVE	50780	148718	199498
	THIBEAULT, STEVEN				
	I MIDEAULI, SIEVEN	39 WEBSTER ST	440510	788876	1229386
THOIN REV TRST, ROLAND & LENA		261 NUTTING RD	66625	185234	251859

	Property Invent				
Owner's Name	Co_grantee's Name	Location	Total Assessed Land Value	Total Assessed Improvements	Total Assessed Parcel Value
THOIN, JAMES R	THOIN, MARIA M	79 GREAT RD	71438	163228	234666
THOIN, JAMES R	GETTY, GORDON A	RED GATE RD	6334	0	6334
THOMAS, DENISE M		10-12 ADAMS ST	41244	58879	100123
THOMAS, ROBERT C		299 MAIN ST	50360	119180	169540
THOMAS, SELINA J		15 GIBBS RD	48299	78663	126962
THOMPSON 2004 TRUST, DENNIS F	THOMPSON 2004 TRUST, CAROL J	38 FROST POND RD	9912	8218	18130
THOMPSON 2004 TRUST, DENNIS F	THOMPSON 2004 TRUST, CAROL J	102 SHERWOOD LN	130842	211011	341853
THOMPSON, ROSARIA		90 FOREST PARK	0	30210	30210
THOMSON, J GARRET		92 FOREST PARK	0	32160	32160
THORLEY, RAYMOND E	THORLEY, JEAN E	393 NORTH ST	64903	22574	87477
THORNDIKE CLUB	SUSAN FERBER TREASURER	86 GILSON RD	398076	73379	471455
THORNDIKE POND POINT RD LLC	% ROBERT MELZER	POINT RD	16335	0	16335
THORNDIKE TRUST	C/O ROBERT BANKER	22 POINT RD	294	0	294
THORNDIKE TRUST	% ROBERT BANKER	453 THORNDIKE POND RD	380723	448355	829078
THORON, LOUISA		139 HARKNESS RD	92080	303343	395423
THURBER, STEVEN A	THURBER, DEBORAH S	13 CUTTER HILL RD	101831	75428	177259
THURBER, STEVEN A	THURBER, DEBORAH S	51 HARKNESS RD	81408	370837	452245
THURSTON, TINA M	THURSTON SR, DAVID P	153 MAIN ST	49658		196343
TIBBETTS, KERRY L		10 OAK ST	40928		153262
TIDD, NILSON R	TIDD, JUDITH S	83 PRESCOTT RD	56372	282967	339339
TIEGER REVOC TRUST, MARC P AND JUDITH L	,	18 BRADLEY CT	56991	134543	191534
TIEGER REVOC TRUST, MARC P AND JUDITH L		25 TURNPIKE RD	43020	122813	165833
TILLIT, RICHARD P		44 SQUANTUM RD	47791	104603	152394
TILTON, LEONARD A	TILTON. JOYCE	5 BRADLEY CT	56592		275053
TODD, WILLIAM R	TODD, CATHERINE M	15 BETH CR	86340	232210	318550
TONYAI, PATTAMA B	TONYAI, GAWMANEE	10 CHRISTIAN CT	31259		111608
TORRANCE, SUSAN SHELBY	,	360 WOODBOUND RD	56335	62874	119209
TORREY, JANE		B/O MOUNTAIN RD	0		25650
TORREY, JANE W		401 MAIN ST	67420	138760	206180
TORREY, JANE W		MOUNTAIN RD (REAR)	382		382
TORSEY, DAVID L	TORSEY, MELINDA	35 GILMORE POND RD	48178		96383
TOTHEROW, JAMES T)	603 GILMORE POND RD	66243	77287	143530
TOWN OF JAFFREY		BLAKE ST	3000		3000
TOWN OF JAFFREY		4 LAUNDRY RD	21717		26164
TOWN OF JAFFREY		6 LAUNDRY RD	36256		69550
TOWN OF JAFFREY		10 LAUNDRY RD	20498	0	20498
TOWN OF JAFFREY		38 PETERBOROUGH ST	51897	32229	84126
TOWN OF JAFFREY		15 UNION ST	85360	0	85360
TRAFFIE, ALVAN A		94 FITCH RD	82559		82559
TRAMMELL, PATRICIA L	TRAMMELL, JON C	8 BROOK ST	40343		97411
TRANIELLO, JAMES F A		INGALLS RD	413		413
TRANIELLO, JAMES F A	TRANIELLO, DINA A	112 INGALLS RD	70154	161496	231650
TREMBLAY, CHRISTOPHER V	RHODES-TREMBLAY, SHANNON C	400 NUTTING RD	61289	232954	294243
TREMPE, RICHARD R	TREMPE, SUSAN M.	10 CONTOOCOOK AVE	48512		168150
TREMPE, THOMAS L	TREMPE, LISA M	5 CONTOOCOOK AVE	48893		133886
TRIMBLE, DAVID D	TRIMBLE, ELIZABETH P	55 THORNDIKE POND RD	90169		194281
TRIPP LIV TRUST, WALLACE & MARCIA	% MARCIA TRIPP	426 NUTTING RD	77319		83819
TRIPP, WALLACE W	% TRIPP, MARCIA B	426 NUTTING RD	0		202693
TRIPP, WALLACE W	% TRIPP, MARCIA B	PETERBOROUGH ST	77319		77319
TROVATO, FRANCIS		116 SQUANTUM RD	48701	110893	159594
TROY WATER WORKS		898 MOUNTAIN RD	207900		207900
TRUST, OYSTERCATCHER	% STUART P DAVIDSON	THORNDIKE POND RD	97669		97669
TRUST, OYSTERCATCHER		337 THORNDIKE POND RD	352181	354976	707157
TUGGLE. MICHAEL B	TUGGLE, FITRIANI K	68 PERRY RD	51775		256643
TULLIO FAMILY REVOC TRUST		259 TURNPIKE RD	66959		271973
TUMBLIN, SHERYLL LEE		22 PEACE DR	67954		158133
TURGEON, RAYMOND E	TURGEON. MICHELAINE	74 TOWN FARM RD	61441	143273	204714
TURILLI, RAYMOND	TURILLI, DONNA	19 CARMELLA DR	58325	136184	194509
	I ONILLI, DOMNA		00325	130184	194009

	Property Inv				
Owner's Name	Co_grantee's Name	Location		Total Assessed Improvements	Total Assessed Parcel Value
TURILLI, RAYMOND	TURILLI, DONNA M	51 FOREST PARK	0	27069	27069
TURILLI, RAYMOND	TURILLI, ROBIN D	30 NELSON CIR	58075	118718	176793
TUTTLE REVOC TRUST, RICHARD R	- , -	4 FOREST PARK	0	15882	15882
TWADDELL JR, EDWARD S	TWADDELL, MARY L	105 LACY RD	63845	140737	204582
TWOMBLY, JEFFREY S	TWOMBLY, JILL M	36 PETERBOROUGH ST	40388	113866	154254
TYLER, JOHN L	TYLER, SHARON G	23 PINECREST RD	48429	131788	180217
UEDA TRUST, PEGGY LLYNN	,	267 OLD SHARON RD	58760	69558	128318
ULRICH REALTY LLC		89 PETERBOROUGH ST	40139	218633	258772
UNDERWOOD FAMILY LAND TRUST		22 DUNSHEE RD	83779	260454	344233
UNDERWOOD FAMILY LAND TRUST		225 GREAT RD	64289	113820	178109
UNDERWOOD, CHRISTOPHER		GILMORE POND RD	242686	144	242830
UNG, CHHUN	UNG, SAROM	6 DUVAL COOP MH PARK	0	25284	25284
UNITED CHURCH OF JAFFREY		54 MAIN ST	79560	695699	775259
UPTON, DONALD A	UPTON, DORIS S	MOUNTAIN RD REAR	940	0	940
UPTON, DONALD A	STEARNS UPTON, DORIS	MOUNTAIN RD REAR	547	0	540
VAIANI, CHRISTOPHER	VAIANI, JOANNE M	7 MEADOW LN	44105	119412	163517
VAILAN, CHINGTOFHER VAILLANCOURT, PHYLLIS M		623 GILMORE POND RD	74655	109622	184277
VAN BLARCOM, EDWARD J		113 HADLEY RD	57391	208054	265445
VAN BLARCOM, EDWARD J					
,	VAN BLARCOM, CARMEN C	PETERBOROUGH ST	4871	0	4871
VAN DYKE, ROBERT	VAN NESS, JOHN H		128850	0	128850
VAN NESS, PATRICIA W		11 JAQUITH RD	63245	347730	410975
	VAN NESS, JOHN H	25 JAQUITH RD	63155	109252	172407
VAN VOOREN JR, WILLIAM		19 PINE ST	40577	101308	141885
VANHOUTEN, STEVEN L	VANHOUTEN, KAREN H	369 GREAT RD	71438	153565	225003
VEAR, BRADLEY T		8 CHRISTIAN CT	39576	151552	191128
VFW AMBULANCE GARAGE	JAFFREY, TOWN OF	119 MAIN ST	58175	56326	114501
VIGNEAULT, MILDRED E		46 TOWN FARM RD	60984	192129	253113
VILLA, BRIAN L		371 MOUNTAIN RD	69283	276938	346221
VISCEGLIE, NANCY		8 HAMILTON CT	41891	182835	224726
VISCEGLIE, STEPHEN M	VISCEGLIE, CAROLINE	100 FOREST PARK	0	38297	38297
VITELLO, JARED S	VITELLO, ALICIA M	98 SAWTELLE RD	58272		237491
VITELLO, JONATHAN P	VITELLO, SARAH E	361 NORTH ST	61015	105774	166789
VORCE, REGINA G		482 GILMORE POND RD	201357	157285	358642
VORCE, WILLIAM H	VORCE, GEORGETTE A	157 RIVER ST	49223	23691	72914
WA-KLO INC		587 THORNDIKE POND RD	502175	515032	1017207
WAEGER, DOROTHY H		32 FOREST PARK	0		31158
WAGNER JR, RICHARD R	PUCELLI, JANET K	10 GREAT RD	106734	285288	392022
WAKEMAN, PRESTON G	WAKEMAN, LINDA M	9 CHARLONNE ST	47173	87254	134427
WALKER, BARBARA J		32 ERIN LN	51140	123905	175045
WALKER, HAMILTON T	WALKER, KATHLEEN	30 LAKEWOOD DR	58205	122149	180354
WALKER, ROBERT M	WALKER, MEREDITH A	43 LAKEWOOD DR	59590	158758	218348
WALKER, STEVEN J		GREAT RD	3086	0	3086
WALKONEN, PAUL F	WALKONEN, ROSALIE M	11 PINE ST	41034	92870	133904
WALL REVOCABLE TRUST, MICHAEL T		30 FIRST TAVERN RD	91540	137911	229451
WALL, DEBORAH J		25 COBURN WAY	0	175451	175451
WALLACE, DENNIS M	WALLACE, LAURA A	203 INGALLS RD	60376	234040	294416
WALLACE, RAYMOND J	WALLACE, CLARISSA A	119 FOREST PARK	0	41467	41467
WALLACE, ROBERT E		80 FOREST PARK	0	32398	32398
WALLEN, WAYNE	WALLEN, CLARITA	41 LETOURNEAU DR	46654	124819	171473
WALLENSTEIN, ANDREW P	WALLENSTEIN, LINDA A	135 MAIN ST	41850	95161	137011
WALLING TRUST, JANE ANN WILSON		222 GILSON RD	377338	135948	513286
WALTER, DALE J	WALTER, TRACEY A	50 SOUTH SHORE DR	96353	185910	282263
WAMBOLDT III, STANLEY J		213 NUTTING RD	56192		222120
WARD, ROBERT P	WARD, LISA	161 NUTTING RD	63335	90553	153888
WARREN, SHEILA A	WARREN, ALAN B	67 MONADNOCK VIEW DR	93306	197292	290598
WASHBURN, JANE E	% LILLIAN WASHBURN	17 BRADLEY CT	56732		194487
WATSON, ROBERT C	MCCLELLAN, AGATHE M	2 DUVAL COOP MH PARK	0	17928	17928

	Property Inven				
Owner's Name	Co_grantee's Name	Location	Total Assessed Land Value	Total Assessed Improvements	Total Assessed Parcel Value
WE SERVE HIM, LLC		17 MAIN ST	48296	177000	225296
WEBB, ANNE S N	WEBB, RICHARD C L	43 THORNDIKE POND RD	91051	191585	282636
WEBB, CYNTHIA S	,	15 PARSONS LN	68320	110759	179079
WEBB, LEIGH H		240 GILSON RD	366970	287395	654365
WEBBER, ANDREW L	WEBBER, RUTH Q	19 HIGHLAND AVE	41347	108153	149500
WEBBER, RUTH Q	WEBBER, ANDREW L	43 AMOS FORTUNE RD	54050	115750	169800
WEBER TRUST, PAUL		12 EVERGREEN LN	73997	148743	222740
WECHSLER, THERESA MCDONOUGH		239-243 SQUANTUM RD	58240	165840	224080
WEEKS JR, JOSEPH E		63 TURNER RD	43776	12410	56186
WEIBEL REV LIV TRUST, KATHLEEN S		35 MAIN ST	40821	161691	202512
WEIBEL REV LIV TRUST, KATHLEEN S		8 SCHOOL ST	39080	249654	288734
WEIMANN, JAMES A	WEIMANN, CINDY C	243 GREAT RD	74788	214100	288888
WEINER, STEPHEN M	WEINER, PATRICIA T	42 FIRST TAVERN RD	70875	231426	302301
WEISS REYNOLD		17 TURNPIKE RD	67202	133683	200885
WEISSMAN, JOEL		25 CHARLONNE ST #6	0		139114
WEISSMAN, JOEL	WEISSMAN, DEBORAH S	388 GREAT RD	74488	227467	301955
WENDELBOE LIV TRUST, EDWARD G	WENDELBOE LIV TRUST, JOAN M	304 GREAT RD	72378	293485	365863
WENTWORTH, PETER A	WENTWORTH, ANNE W	96 SQUANTUM RD	49580	127718	177298
WESTHEIMER, ELLEN	WEINTWORTH, ANNE W	55 TENACRES RD	96726	91227	187953
WHALEN, WILLIS	WHALEN, DARLENE	TURNER RD	49416	91227	49416
WHEELER TRUST, ELW	WHALEN, DARLENE	GILSON RD	52500	720	53220
WHEELER TRUST, ELW		145 GILSON RD	85830	313197	399027
WHEELER, BENJAMIN J	WHEELER, ANN C	DEAN FARM RD	959	0	959
WHEELER, BENJAMIN J	WHEELER, ANN C	103 DEAN FARM RD	56638	211256	267894
WHEELER, DANIEL A	WHEELER, LAURA A	26 GILMORE POND RD	41893	106386	148279
WHEELER, JANET B	WHEELER, CHARLES O	77 TENACRES RD	85073	140452	225525
WHICKER, HEATHER L	NORRIS, EDWARD J	90 NORTH ST	49220	143626	192846
WHICKER, HEATHER L WHIPPEN JR, JOSEPH E	NORRIS, EDWARD J	127 FITZWILLIAM RD	49220		
WHIFFEN JR, JOSEFH E WHITE REV TRUST, PAMELA G		EMERY RD	49750	136485 0	186235 1429
WHITE REV TRUST, PAMELA G		75 EMERY RD	88684	558720	647404
WHITE REV TRUST, PAMELA G		FISKE RD	4606	0	4606
WHITE REV TRUST, PAMELA G		FROST POND RD	7926	0	7926
	JOHNSON, MELINDA C	88 GILSON RD	294878	85012	379890
	JOHNSON, MELINDA C				
		44 FOREST PARK	0	32480	32480
		31 DARCIE DR	57935	115622	173557
	WHITE, JANET	51 GILMORE POND RD GILMORE POND RD	48939 78088	115806 0	164745 78088
		40 LAKEWOOD DR	58385 58545	138076	196461 242644
WHITESEL, STEPHEN H	WHITESEL, JENNIFER S	739 NORTH ST		184099	
	WHITMAN, KATHLEEN M	353 NORTH ST	63709	112835	176544
		62 FOREST PARK	0	28674	28674
		115 NORTH ST	50420	172436	222856
		54 FITCH RD	82539	250276	332815
	WHITON, KENNETH T	64 LACY RD	43831	69370	113201
WIESENAUER, ROBERT F	WIESENAUER, MARY ANN	178 BRYANT RD	80758	192991	273749
WIESENAUER, ROBERT W	WIESENAUER, SUSAN E	61 PRESCOTT RD	56741	218258	274999
WILE, ARNOLD	WILE, VIRGINIA M	21 POINT RD	336009	40590	376599
		12 STRATTON RD	31295	157315	188610
		22 SCHOOL ST	36318	132737	169055
WILLIAMS, FRANCIS H		489 THORNDIKE POND RD	102777	220624	323401
WILLIAMS, KATHLEEN N		26 CONTOOCOOK AVE	48500	81993	130493
WILLIAMS, ROBERT W	WILLIAMS, JANICE M	425 GREAT RD	80308	194467	274775
WILLIAMS, STANLEY D	WILLIAMS, MARY E	12 RED GATE RD	65533	126769	192302
WILLIS, GEORGE A	WILLIS, VICTORIA C	283 SQUANTUM RD	62806	206347	269153
WILLIS, JANE	CROWTHER, SCOTT R	45 LAKEWOOD DR	58597	112509	171106
WILSON, H STANLEY	WILSON, LINDA B	9 ERIN LN	50870	141557	192427
WILSON, H STANLEY WILTZ, ANGELA	WILSON, LINDA B	6 RIVER ST 77 NORTH ST	57938 52100	53651 98423	111589 150523

Owner's Name Co_grante's Name Location Intel Assessed Intel Assessed Name Total Assessed Name	Property Inventory - Year 2008								
MUMPORY ET AL, ROBERT L BEAL, DAVID B 40 NORTH ST 39246 124842 18608 WIMPORY, ROBERT L HAYDEN, KELLY A 38 NORTH ST 49928 286049 306977 WIMPORY, ROBERT L HAYDEN, KELLY A 42 NORTH ST 39989 179482 219481 WIMPORY, ROBERT L HAYDEN, KELLY A 42 NORTH ST 39989 179492 219481 WINCK, MARLENE R HIGH, AND AVE 30468 0 0 30486 0 30486 WINCK, MARLENE R HIGH, AND AVE 30468 0 149461 29481 29481 29481 29481 29481 29481 29481 29481 29481 29481 29481 29481 29481 29481 29481 30483 20620 321943 20000 321943 20000 319441 31970E 31942 31943 31943 31943 31943 31944 31944 31944 31944 31944 31944 31944 31944 31944 31944 31944 31944 31944 31944				Total Assessed Total Assessed Total Assessed					
WIMPORY, ROBERT L 38 07EH ST 40928 266049 30697 WIMPORY, ROBERT L HAYDEN, KILLY 105 NURER ST 36808 151281 19780 WIMCK, MARLENE R 11 UHLADA VIE 36608 0 30468 WINCK, MARLENE R 19 LAWRENCE ST 44969 144961 194452 WINSOR, ANW WITTER 12 AURTER HILL BD 44681 18202 266713 WINSOR, ANW WITTER 43989 39504 139602 13970 WINSOR, ANW WITTER WITSOE, CATHERINE L 42 BMERY RD 43989 39504 139602 WODD RS, JAMES WOLFINGER, ITAMAS 00 JENDANT 28123 20020 11574 WOOD RS, JAMES WOOD, RAJARES WOOD RAJARES 0 37771 3771 WOOD RS, JAMES WOOD, RAJARES WOOD RAJARENA 0 31562 31562 WOOD RS, JAMES WOOD RAJARES WOOD RAJARES 154997 88120 243171 WOOD RAJARES WOOD RAJARES 160 FOREST PARK 0 31562 31562 <tr< th=""><th>Owner's Name</th><th>Co_grantee's Name</th><th>Location</th><th>Land Value</th><th>Improvements</th><th>Parcel Value</th></tr<>	Owner's Name	Co_grantee's Name	Location	Land Value	Improvements	Parcel Value			
WIMPORY, ROBERT L 38 07EH ST 40928 266049 30697 WIMPORY, ROBERT L HAYDEN, KILLY 105 NURER ST 36808 151281 19780 WIMCK, MARLENE R 11 UHLADA VIE 36608 0 30468 WINCK, MARLENE R 19 LAWRENCE ST 44969 144961 194452 WINSOR, ANW WITTER 12 AURTER HILL BD 44681 18202 266713 WINSOR, ANW WITTER 43989 39504 139602 13970 WINSOR, ANW WITTER WITSOE, CATHERINE L 42 BMERY RD 43989 39504 139602 WODD RS, JAMES WOLFINGER, ITAMAS 00 JENDANT 28123 20020 11574 WOOD RS, JAMES WOOD, RAJARES WOOD RAJARES 0 37771 3771 WOOD RS, JAMES WOOD, RAJARES WOOD RAJARENA 0 31562 31562 WOOD RS, JAMES WOOD RAJARES WOOD RAJARES 154997 88120 243171 WOOD RAJARES WOOD RAJARES 160 FOREST PARK 0 31562 31562 <tr< td=""><td></td><td>BEAL DAVID B</td><td>40 NORTH ST</td><td>39246</td><td>124842</td><td>164088</td></tr<>		BEAL DAVID B	40 NORTH ST	39246	124842	164088			
WIMPORY, ROBERT L HAYDEN, KILLY A 42 NORTH ST 39889 179432 219431 WIMPORY, ROBERT L HAYDEN, KILLY A 105 RVFR ST 46699 15/261 197805 WINCK, MARLEN R 19 LAWRENCE ST 494490 144861 1844361 WINCK, MARLEN R 20 CUTTER HILL RD 84681 18202 22673 WINCK, MARLEN R SPARENT ST 48599 39304 113361 WINCK, RARLEN R WINGER, LOAN T 23 WOLF WART ST 6664 106737 113361 WOLFNERT, FHOMAS J WINGER, JOAN T 23 WOLF WART ST 6664 10667 113361 WOOD R, ALFRED W PERRY, DONAA M 105 FOREST PARK 0 48849 48849 WOOD SR, JAMES WOOD ANALMA M 105 FOREST PARK 0 31771 31771 WOOD SR, JAMES WOOD ANAL DANIELLE 16 FOREST PARK 0 31843 WOOD SR, JAMES WOOD MAN, DANIELLE 16 FOREST PARK 0 31243 312431 WOOD MAN, DANIELLE 16 FOREST PARK 0 3124									
WIMPORY, ROBERT L HAYDEN-WIMPORY, KELLY 106 RIVER ST 46698 15128 197800 WINCK, MARLENE R 1914WERNCE ST 49480 144861 194815 WINCK, MARLENE R 28 CUTTER HILL RD 49480 144861 194815 WINSCR, ANN WHITTER 28 CUTTER HILL RD 45599 93604 19602 WITSCP, ENNIS L WITSCP, CATHERINE L 42 EMERT ST 45599 93604 19602 WOLFINGER, NUESTINETS LC WITSCP, CATHERINE L 42 EMERT ST 46593 93604 13602 WOLFINGER, THOMAS J WOLFINGER, JOAN T 23 WOLFINGER, THOMAS J 90771 137371 137371 WOOD SR, JAMES PERPONENT 33 FOREST PARK 0 3167 151371 WOOD SR, JAMES WOOD, PAULINE A 316 FOREST PARK 0 3167 151371 WOOD JILI WOOD MAN D, RANCEST PARK 0 3167 231431 31141 30142 30142 WOOD JILI WOOD MAN D, BARCLAY J 151877 15319 11617 10677 247722 11527 <td>,</td> <td>HAYDEN KELLY A</td> <td></td> <td></td> <td></td> <td></td>	,	HAYDEN KELLY A							
WINCK, MARLENE R HIGHLAND AVE 30468 0 30468 WINCK, MARLENE R HIGHLAND AVE 49460 144661 19451 WINCK, MARLENE R BARKENCE ST 49460 144661 19451 WINCK, MARLENE R BARKENT ST 4569 93604 139603 WITSCK, GLENNS L 3556 HADLEY RD 428415 97703 1133451 WOLF, REEK KINESTIMENTS LC 3556 HADLEY RD 228412 907031 1133451 WOOD SR, JAMES WOOD, PAULINE A 106 FOREST PARK 0 37771 37771 WOOD SR, JAMES WOOD, PAULINE A 31 FOREST PARK 0 4884 4884 WOOD SR, JAMES WOOD MAN, DANIELLE 35 FOREST PARK 0 39124 243117 WOOD WAN, DANEALA D 68 FOREST PARK 0 39124 243117 WOOD WAN, DANEALA D 68 FOREST PARK 0 39124 243117 WOODWAN, DANEALE 68 FOREST PARK 0 39124 243117 WOODWAN, DANEALE 68 FOREST PARK 0 39124	,								
WINKOK, MARLENE R. 19 LAWRENCE ST 49490 1144961 1944961 WINSOR, ANN WHTTIER 28 CUTTER HILL RD 84681 182032 286713 WITSAW, CHRISTNE S. WITSAW, BRINNE E. 25 Sh FADLEY RD 48951 49390 93904 139903 WITSCE, CENNIS L WITSCE, CATHERINE L. 22 WOLFNOER, HAMS 81323 240820 223943 WOOD, R., LIFRED W PERRY, DONNA M 183 MAIN ST 505.48 108574 159122 WOOD, R., LIFRED W PERRY, DONNA M 183 FOREST PARK 0 3777 37771 WOOD, S., JAMES WOOD, RALLY LLC 30 WOODBOUND RALLY LLC 16 FOREST PARK 0 3162 31562 WOODBURY, BAREARA D WOODMAN, DANIELLE 16 FOREST PARK 0 30124 30142 WOODBURY, BARCLAY J 16 FOREST PARK 0 30124 31562 WOODBURY, BARCLAY J 16 FOREST PARK 0 30124 31562 WOODBURY, BARCLAY J 16 FOREST PARK 0 30124 31562 WOODBURY, BARCLAY J 16 FOREST	*	· · · · · <u>·</u> · · · · · · · · · · · · ·							
WINSOR, ANN WHITTIER 28 CUTTER, HILL RD 94881 12032 28671 WITAMA, CHRISTINE S WITAMA, BRIANE PE 5A RARENT ST 4599 39640 195903 WITSOE, DENNIS L 3556 PADLEY RD 226412 90739 1133451 WOLF OREEK INVESTIMENTS LLC 3556 PADLEY RD 228412 90739 1133451 WOOD RS, JAMES WOOL, PALLINE A 106 FOREST PARK 0 37771 37771 WOOD RS, JAMES WOOD, PALLINE A 316 FOREST PARK 0 38644 48894 WOOD RS, JAMES WOODMAN, DANIELLE 86 FOREST PARK 0 3162 31562 WOODBUND REALTY LLC WOODMAN, DANIELLE 66 FOREST PARK 0 3163 101110 WOODBUND, BARLAY J WOODMAN, DANIELLE 66 FORCER WAY 47791 53319 101110 WOODWARD IV, BARCLAY J WOODSTER, RIS, ROBERT P WOOSTER, RIS, ROBERT P 800 SOTER, LINDA M 300 SOLANTUM RD 53669 177091 220462 WOOSTER, RIS, ROBERT P WOOSTER, RIS, ROBERT P WOOSTER, RIS, ROBERT P 5300 SOLANTUM RD									
WITHAM, RENISTINE S WITHAM, RENAME S PARENT ST 45999 93604 198000 WITSOE, DENNS L WOERNS L 226412 907039 113451 WOLFINGER, INDMAS J WOERNENTS LUC 53-55 HADLEY RD 226412 907039 113451 WOOD R, ALFRED W PERRY, DONNA M 188 MAIN ST 50548 106574 159122 WOOD SR, JAMES WOOD R, ALFRED W 0 37771 37771 WOOD SR, JAMES WOOD ROLD RELTY LUC 31 FOREST PARK 0 48584 48584 WOODBURY, BARBARA D 16 FOREST PARK 0 31662 31562 31562 WOODBURY, BARBARA D WOODMAN, DANIELLE 65 FOREST PARK 0 30124 31247 WOODWARD IV, BARCLAY J 18 STANTON RD 48099 173171 224702 WOODWARD IV, BARCLAY J 16 EFOREST PARK 0 30124 2171741 22482 WOODSTER, R., ROBERT P WOOSTER, ELINOR M 39 WINDING BROOK RD 53669 177031 220700 WOOSTER, R., ROBERT P WOOSTER, RUNDA									
WITSDE, DENNIS L WTSDE, CATHLERINE L 42 EMERY RD 48515 47200 99715 WOLF, FINDEK INVESTMEINTS LLC 55 HADLEY RPD 23 WOLFS WAY 81323 240620 313461 WOOD JR, ALPRED W PERRY, DONNA M 184 MAIN ST 50.64 10574 159122 WOOD SR, JAMES WOOD, PAULINE A 105 FOREST PARK 0 37771 37771 WOOD, RALTY LLC 301 WOODBOUND RD 154997 88120 24117 WOODDUR, RALTY LLC 301 WOODBOUND RD 154997 88120 24117 WOODDUR, RALTY LLC 800DMAN, DANIELLE 65 FOREST PARK 0 30124 30124 WOODDWARD IN, BARCLAY J 18 STRATTON RD 48022 199700 247722 WOODWARD IN, BARCLAY J 18 STRATTON RD 48023 19701 220300 WOODSTER, R.R, ROBERT P WOOSTER, R.R, ROBERT P 89 AMOS FORTUNE RD 5288 96841 149829 WOOSTER, R.R, ROBERT P WOOSTER, R.R, ROBERT P S0 SOLANTUM RD 54965 12751 185936 WOOSTER, R.R, ROBERT P <t< td=""><td></td><td>WITHAM, BRIAN E</td><td></td><td></td><td></td><td></td></t<>		WITHAM, BRIAN E							
WOLF ROER, INVESTINUEST 55-86 HADLEY RD 226412 907039 1133451 WOLFINGER, IDOMA J WOLFINGER, JOAN T 23040FS WAY 81323 240620 321943 WOOD JR, ALFRED W PERRY, DONNA M 188 MAIN ST 50548 108574 159723 WOOD SR, JAMES WOOD, PAULINE A 15 FOREST FARK 0 387771 37771 WOOD SR, JAMES WOOD SR, JAMES 0 38120 231171 WOOD SR, JAMES 0 98120 231171 WOOD SR, JAREST PARK 0 31582 31582 WOODDWAR ALTY LLC 15 FOREST PARK 0 31124 231171 WOODMAN, SCOTT D WOODMAN, DANIELLE 65 FOREST PARK 0 30124 30124 WOODWARD IV, BARCLAYJ 12 TURPINEK ERD 450970 17312 213171 WOODSTER, R. R. ROBERT P WOOSTER, R. ELINOR R 39 WINDING BROCK RD 53698 177051 220462 WOOSTER, R. ROBERT P WOOSTER, R. ROBERT P WOOSTER, R. ROBERT P 303 SOUANTUM RD 54976 0 54976 <									
WOLFINGER, THOMAS J. WOLFINGER, JOAN T 23 WOLFS WAY 81323 240620 321943 WOODD SR, JAMES WOOD, PAULINE A 105 FOREST PARK 0 37771 37771 WOODD SR, JAMES WOOD, PAULINE A 105 FOREST PARK 0 4888 44884 WOODDBOUND REALTY LLC 301 WOODDBURD RD 154997 88120 243117 WOODDBUR, BARARA D 68 FOREST PARK 0 3152 31110 WOODDBUR, BARARA D 16 FORCIER WAY 47791 53319 101110 WOODDWAN, SCOTT D WOODMAN, DANIELLE 68 FOREST PARK 0 30124 30124 WOODWARD IV, BARCLAY J 12 TURNPIKE RD 4902 199700 247723 WOODWARD IV, BARCLAY J 12 TURNPIKE RD 45998 17731 220700 WOOSTER, R.R. ROBERT P WOOSTER, RUNA M 39 WINDING BROK RD 55609 177091 230700 WOOSTER, RUNA M 39 SUNDING BROK RD 56865 127251 158996 WOOSTER, RUNA M 300 SQUANTUM RD 56467 0 5884									
WOOD JR, ALFRED W PERRY, DONNA M 188 MAIN ST 5048 108172 WOOD SR, ALFRED W WOOD, PAULINE A 05 FOREST PARK 0 33777 37771 WOOD, JILL I 33 FOREST PARK 0 154997 88120 243117 WOODDBURN REALTY LLC 68 FOREST PARK 0 31562 31562 WOODDMAN, SCOTT D WOODMAN, DANIELLE 65 FOREST PARK 0 30124 30124 WOODWARD IV, BARCLAY J WOODSTER, INS ARCLAY J 12 TURNPIKE RD 46909 173312 21311 WOODSTER, IR, ROBERT P WOOSTER, R. ROBERT P WOOSTER, R. ROBERT P 8000 STER, R. ROBERT P 300 SOULANT MRD 58696 127251 158936 WOOSTER, R. ROBERT P WOOSTER, R. ROBERT P 300 SOULANT MRD 58685 127251 158936 WOOSTER, R. ROBERT P WOOSTER, R. ROBERT P 300 SOULANT MRD 58685 127251 158936 WOOSTER, R. ROBERT P WOOSTER, R. NORA 93 AMOS FORT VINE RD 58696 127251 158936		WOLEINGER JOAN T							
WOOD SR, JAMES WOOD, PAULINE A 105 FOREST PARK 0 37771 37771 37771 WOODDOUIND REALTY LLC 31 WOODBOUND RD 154997 88120 243117 WOODDUIND REALTY LLC 31 WOODBOUND RD 68 FOREST PARK 0 31562 31562 WOODDUIND REALTY LLC 68 FOREST PARK 0 30124 231562 WOODDUND REALTY LLC 16 FORCIER WAY 47791 53319 101110 WOODMAN, SCOTT D WOODMAN, DANIELLE 65 FOREST PARK 0 30124 30124 WOODWARD N, BARCLAY J 12 TURNPIKE RD 48099 17731 220482 WOODSTER, R.R, ROBERT P WOOSTER, ELINDR R 30 WINDING BROOK RD 52686 147718 230482 WOOSTER, R, ROBERT P WOOSTER, RINDA M 30 SOUANTUM RD 56865 127251 18893 WOOSTER, RLANCHE 30 SOUANTUM RD 56865 127251 18893 WOOSTER, RLANCHE 30 SOUANTUM RD 56965 206765 292861 WOOSTER, RLANCHE 500 SOTEN UNE RD 56065 206765									
WOOD, JILL I 33 FOREST PARK 0 48884 48884 WOODBOUND REALTY LLC 301 WOODBOUND REALTY LLC 68 FOREST PARK 0 31682 31582 WOODBURY, BARBARA D 68 FOREST PARK 0 311582 31582 WOODBURY, BARBARA D 65 FOREST PARK 0 30124 30124 WOODBURY, BARBARA D 18 STRATTOR ND 48022 199700 247725 WOODBURY, BARBARA D 48022 199700 247725 WOODBURY, BARBARA D 68 FOREST PARK 0 30124 23082 WOODBURY, BARCLAY J 12 TURNPIKE RD 45999 17312 21311 WOOSTER, R, ROBERT P WOOSTER, R, ROBERT P WOOSTER, R, ROBERT P 800 SQUANTUM RD 56865 127251 185936 WOOSTER, BLANCHE D WOOSTER, LINDA M 30 AMOS FORTUNE RD 5888 66665 206796 20584 WOOSTER, ROBERT P WOOSTER, LINDA M 4005 FORTUNE RD 58665 206796 292861 WOOSTER, ROBERT P WOOSTER, LINDA M 30 ANOS FORTUNE RD 586065 206	,								
WOODBOUND REALTY LLC 301 WOODBOUND RD 15497 18120 24317 WOODBURY, BARBARA D 68 FOREST PARK 0 31562 31562 WOODBURY, BARBARA D 16 FORCIER WAY 47791 53319 101110 WOODBWAN, SCOTD WOODMAN, DANIELLE 68 FOREST PARK 0 30124 30124 WOODBWAN, IV, BARCLAY J 12 TURNPIKE RD 48599 173312 21331 WOODBKAN, SCOTD WOOSTER, BLANCHAY 12 TURNPIKE RD 48599 173312 21331 WOODSTER, JR, ROBERT P WOOSTER, ELINOR R 39 WINDING BROOK RD 53609 177791 230482 WOOSTER, BLANCHE 500 SOUANTUM RD 56865 127251 18586 WOOSTER, ROBERT P WOOSTER, LINDA M 30 SOUANTUM RD 56865 127251 18586 WOOSTER, ROBERT P WOOSTER, LINDA M AMOS FORTUNE RD 56865 127251 18589 WOOSTER, ROBERT P WOOSTER, LINDA M AMOS FORTUNE RD 56865 127251 18589 WOOSTER, ROBERT P WOOSTER, LINDA M AMOS FORTUNE RD <td></td> <td>WOOD, I NOEINE /</td> <td></td> <td></td> <td></td> <td></td>		WOOD, I NOEINE /							
WOODBURY, BARBARA D 68 FOREST PARK 0 31562 31562 WOODDURA, PARTICIAA 16 FORCIER WAY 4771 53319 101110 WOODWARD IV, BARCLAY J 18 STRATTON RD 48022 199700 247722 WOODWARD IV, BARCLAY J 12 TURMPIKE RD 45999 177312 219310 WOODSTER, R, ROBERT P WOOSTER, LINDA M 95 AMOS FORTUNE RD 52988 96841 149829 WOOSTER, R, ROBERT P WOOSTER, LINDA M 95 AMOS FORTUNE RD 52988 96841 149829 WOOSTER, BLANCHE 300 SQUANTUM RD 56865 127251 189336 WOOSTER, ROBERT P WOOSTER, LINDA M AMOS FORTUNE RD 56865 127251 WOOSTER, ROBERT P WOOSTER, LINDA M AMOS FORTUNE RD 56865 127251 WOOSTER, ROBERT P WOOSTER, LINDA M AMOS FORTUNE RD 56065 206796 292861 WOOSTER, ROBERT P WOOSTER, LINDA M AMOS FORTUNE RD 66065 206796 292861 WRIGHT, DAVID MIGHT ET AL, ELLEN D. 450 RIVER ST 764241									
WOODLIFF, PATRICIA A 16 FORCIER WAY 47791 53319 10110 WOODMAR, IV, BARCLAY J 65 FOREST PARK 0 30124 WOODWARD IV, BARCLAY J 18 STRATTON RD 48022 199700 247722 WOODWARD IV, BARCLAY J 12 TURNPIKE RD 45099 177312 210311 WOODSTER, SR, ROBERT P WOOSTER, LINDR R 39 WINDING BROOK RD 53609 177701 230700 WOOSTER, SR, ROBERT P WOOSTER, LINDR M 93 MONS FORTURE RD 52988 96841 149829 WOOSTER, BLANCHE 300 SQUANTUM RD 58685 127251 185936 WOOSTER, ROBERT P WOOSTER, LINDA M 300 SQUANTUM RD 58685 100576 WOOSTER, ROBERT P WOOSTER, LINDA M AMOS FORTUNE RD 50884 0 50884 WOOSTER, ROBERT P WOOSTER, LINDA M AMOS FORTUNE RD 50884 0 50884 WOOSTER, ROBERT P WOOSTER, LINDA M AMOS FORTUNE RD 50884 0 50884 WOOSTER, ROBERT P WOOSTER, LINDA M AMOS FORTUNE RD 50884 0									
WOODMAN, SCOTT D WOODMAN, DANIELLE 65 FOREST PARK 0 30124 30124 WOODWARD IV, BARCLAY J 18 STRATTON RD 48022 199700 247722 WOODWARD IV, BARCLAY J 12 TURNPIKE RD 45999 173312 21311 WOOLEY, PAUL J 6 BETH CR 82764 147718 230420 WOOSTER, ROBERT P WOOSTER, ELINOR R 39 WINDING BROK RD 53809 177031 2300470 WOOSTER, ROBERT P WOOSTER, LINDA M 95 AMOS FORTUNE RD 58865 127251 18858 WOOSTER, BLANCHE D 300 SQUANTUM RD 58965 127251 18859 20854 WOOSTER, ROBERT P WOOSTER, LINDA M AMOS FORTUNE RD 58685 127251 18859 WOOSTER, ROBERT P WOOSTER, LINDA M AMOS FORTUNE RD 58665 216796 22861 WOOSTER, ROBERT P WOOSTER, LINDA M AMOS FORTUNE RD 58665 216893 136565 216893 WRIGHT, DAVID J WRIGHT, DAVID J AMOS FORTUNE RD 58043 35573 151599 201466 <									
WOODWARD IV, BARCLAY J 18 STRATTON RD 44022 199700 247722 WOODWARD IV, BARCLAY J 12 TURNPIKE RD 4599 117312 219311 WOODWARD IV, BARCLAY J 6 BETH CR 82764 147718 230482 WOOSTER SR, ROBERT P WOOSTER, LINDA R 39 WINDING BROOK RD 53609 177091 230700 WOOSTER, BLANCHE WOOSTER, LINDA M \$5400S FORTUNE RD 5988 9841 149829 WOOSTER, BLANCHE D S00 SQUANTUM RD 56865 127251 155976 0 554976 WOOSTER, ROBERT P WOOSTER, LINDA M AMOS FORTUNE RD 50884 0 50884 WOOSTER, ROBERT P WOOSTER, LINDA M S0 SQUANTUM RD 58085 20795 292861 WOOSTER, LINDA M S0 SORTUNE RD 89085 20795 292861 203177 279418 WOOSTER, LINDA M S0 SORTUNE RD 89085 20795 292861 20353 21285 20353 21285 20353 21685 201466 1124 PROCTOR RD 13655 216456 <	,								
WOODWARD IV. BARCLAY J 12 URNPIKE RD 45999 17312 21311 WOOLLEY, PAUL J 6 BETH CR 82764 147718 23042 WOOSTER JR, ROBERT P WOOSTER, LINDA M 55 AMOS FORTUNE RD 52988 96841 148929 WOOSTER, ROBERT P WOOSTER, LINDA M 56 AMOS FORTUNE RD 52988 96841 148929 WOOSTER, ROBERT P WOOSTER, LINDA M 50 SQUANTUM RD 58685 1271 18989 WOOSTER, ROBERT P WOOSTER, LINDA M 30 SQUANTUM RD 5084 0 59496 WOOSTER, ROBERT P WOOSTER, LINDA M 33 AMOS FORTUNE RD 80665 206796 292861 WOOSTER, ROBERT P WOOSTER, LINDA M 33 AMOS FORTUNE RD 80665 206796 292861 WORSTER, ROBERT P WOOSTER, LINDA M 33 AMOS FORTUNE RD 80625 206796 292861 WORSTER, ROBERT P WOOSTER, LINDA M 33 AMOS FORTUNE RD 8065 206796 292861 WRIGHT, DAVID J WRIGHT, DAVID M 81412 (PROCOR RD 81325 216978 20385 216		WOODMAN, DANIELLE							
WOOLLEY, PAULJ 6 BETH CR 82764 147718 230482 WOOSTER JR, ROBERT P WOOSTER, LINDA M 39 WINDING BROCK RD 53609 177091 230700 WOOSTER SR, ROBERT P WOOSTER, LINDA M 39 SAMOS FORTUNE RD 52988 96841 149829 WOOSTER, BLANCHE 300 SQUANTUM RD 58665 127251 185936 WOOSTER, ROBERT P WOOSTER, LINDA M AMOS FORTUNE RD 50884 0 50884 WOOSTER, ROBERT P WOOSTER, LINDA M 330 AMOS FORTUNE RD 86065 206796 292861 WORKSPACESE LLC 300 RUKER ST 76241 203177 279418 WRIGHT, DAVID J WRIGHT ET AL, ELLEN D. 8 HILLCREST RD 49867 151599 201466 WRIGHT, DAVID J WRIGHT, DAVID J WRIGHT, DAVID J 49867 15159 201466 WRIGHT, RAPY 28 FOREST PARK 0 23385 23385 WRIGHT, MARY 28 FOREST PARK 0 32225 32225 YAMFANIS, ANDREW J YAMPANIS, ANNEMARIE 18 FITZ'WILLAM RD 64	,								
WOOSTER JR, ROBERT P WOOSTER, ELINOR R 39 WINDING BROCK RD 53609 177091 203700 WOOSTER SR, ROBERT P WOOSTER, LINDA M 95 AMOS FORTUNE RD 52998 96841 149829 WOOSTER, BLANCHE D SQUANTUM RD 56865 127251 185936 WOOSTER, ROBERT P WOOSTER, LINDA M AMOS FORTUNE RD 56865 206796 292861 WOOSTER, ROBERT P WOOSTER, LINDA M 93 AMOS FORTUNE RD 68065 206796 292861 WOOSTER, ROBERT P WOOSTER, LINDA M 93 AMOS FORTUNE RD 68065 206796 292861 WORSTER, ROBERT P WOOSTER, LINDA M 93 AMOS FORTUNE RD 68065 206796 292861 WORSTER, JDAVID J WRIGHT, DAVID J WRIGHT, STEV C 76241 203177 279418 WRIGHT, DAVID J WRIGHT, DAVID J WRIGHT, DAVID J 49867 151599 201466 WRIGHT, DAVID J WRIGHT, DONNA L 8 HILLCREST RD 49867 151632 206025 YAMPANIS, ANDREW J YAMPANIS, ANDEREW J YAMPANIS, ANDEREW J 32225									
WOOSTER SR. ROBERT P WOOSTER, LINDA M 95 AMOS FORTUNE RD 52988 96841 149829 WOOSTER, BLANCHE 300 SQUANTUM RD 56665 127251 185936 WOOSTER, BLANCHE D SQUANTUM RD 54976 0 554976 WOOSTER, ROBERT P WOOSTER, LINDA M AMOS FORTUNE RD 50884 0 50884 WOOSTER, ROBERT P WOOSTER, LINDA M 34MOS FORTUNE RD 86065 206796 292861 WORKSPACES LLC S0 RIVER ST 76241 20177 279418 WRIGHT, TRUST, DENNIS & TUESDAY 124 PROCTOR RD 81238 135655 216893 WRIGHT, JEFFREY C WRIGHT, ET AL, ELLEN D. 81HILCREST RD 49667 15159 201466 WRIGHT, SEVE W 28 FOREST PARK 0 23285 232825 YAMPANIS, ANDREW J YAMPANIS, ANNEMARIE 218 FITZWILLIAM RD 49393 141632 206025 YAMPANIS, ANNEMALE 218 FITZWILLIAM RD 510331 161316 161316 YEAGE, PID 70 MARINE, ANNEMARIE 23 SHERWOOD LN 86969		WOOSTED ELINOR D							
WOOSTER, BLANCHE 300 SQUANTUM RD 58685 127251 185936 WOOSTER, BLANCHE D SQUANTUM RD 54976 0 54976 WOOSTER, ROBERT P WOOSTER, LINDA M AMOS FORTUNE RD 58685 206796 292861 WOOSTER, ROBERT P WOOSTER, LINDA M 93 AMOS FORTUNE RD 86065 206796 292861 WORKSPACES LLC 500 RIVER ST 76241 203177 279418 WRIGHT, TUST, DENNIS & TUESDAY 124 PROCTOR RD 81282 2135655 216893 WRIGHT, DAVID J WRIGHT ET AL, ELLEN D. 8 HILLCREST RD 49867 151599 201466 WRIGHT, MARY 28 FOREST PARK 0 23385 23385 23385 WRIGHT, MARY 218 FITZWILLIAM RD 49397 107744 157141 WRIGHT, MARY 218 FITZWILLIAM RD 64393 141632 206025 YAMPANIS, ANDREW J YAMPANIS, ANNEMARIE 218 FITZWILLIAM RD 63193 141632 206025 YEAGLE, PID 41217 55050 966267 90150 0 510 0 510 0 510 0 510 <td></td> <td>,</td> <td></td> <td></td> <td></td> <td></td>		,							
WOOSTER, BLANCHE D SQUANTUM RD 54976 0 54976 WOOSTER, ROBERT P WOOSTER, LINDA M AMOS FORTUNE RD 50884 0 50884 WOOSTER, ROBERT P WOOSTER, LINDA M 93 AMOS FORTUNE RD 86065 206796 292861 WORKSPACES LLC 350 RIVER ST 76241 203177 279418 WRIGHT, DAVID J WRIGHT ET AL, ELLEN D. 8 HILLCREST RD 49867 151599 201466 WRIGHT, JEFFREY C 7411LCREST RD 49867 151599 201466 20335 23385 WRIGHT, MARY 28 FOREST PARK 0 32225 32225 32225 32225 32225 32225 32225 32225 32385 23385 23385 23385 23385 23385 23385 33381 151741 157141 157141 157141 206025 32225 32225 32225 32225 32225 32225 32225 32225 32225 32225 32225 32225 32225 32225 32225 32225 32225 </td <td></td> <td>WOOSTER, LINDA M</td> <td></td> <td></td> <td></td> <td></td>		WOOSTER, LINDA M							
WOOSTER, ROBERT P WOOSTER, LINDA M AMOS FORTUNE RD 50884 0 50884 WOOSTER, ROBERT P WOOSTER, LINDA M 93 AMOS FORTUNE RD 86665 206796 229281 WORKSPACES LLC 350 RIVER ST 76241 203177 279418 WRIGHT TRUST, DENNIS & TUESDAY 124 PROCTOR RD 81238 135655 216893 WRIGHT, DAVID J WRIGHT ET AL, ELLEN D. 8 HILLCREST RD 49667 151599 201466 WRIGHT, DAVID J WRIGHT, DAVID J 7 HILLCREST RD 49687 35573 81202 WRIGHT, MARY 28 FOREST PARK 0 22325 23385 WRIGHT, MARY 36 FOREST PARK 0 32225 23265 YAMPANIS, ANDREW J YAMPANIS, ANNEMARIE 218 FITZWILLIAM RD 64393 141632 206025 YEAGLE, PID 76 MICHIGAN RD 57935 103381 161316 YOST, JOHN E 30 WHITE RD 500 0 510 510 YOST, JOHN E 30 WHITE RD 30 WHITE RD 510 510 510 <td></td> <td></td> <td></td> <td></td> <td></td> <td></td>									
WOOSTER, ROBERT P WOOSTER, LINDA M 93 AMOS FORTUNE RD 86065 206796 292861 WORKSPACES LLC 350 RIVER ST 76241 203177 279418 WRIGHT TRUST, DENNIS & TUESDAY 124 PROCTOR RD 81238 135655 216893 WRIGHT, DAVID J WRIGHT ET AL, ELLEN D. 8 HILLCREST RD 49867 151599 201466 WRIGHT, JEFREY C 7 HILLCREST RD 49867 33585 23885 WRIGHT, STEVE W 28 FOREST PARK 0 32225 32225 YAMPANIS, ANNEMARIE 218 FITZVILLIAM RD 643937 141632 206025 YEAGLE, PID 76MICHIGAN RD 57935 103381 161316 YITZCHAK, DANIELLA L 23 SHERWOOD LN 86969 211519 298488 YOST, JOHN E 33 WHITE RD 510 0 5107 926478 YOUNG, R, GORDON C YOUNG, DEBORAH A 79 LACY RD 63785 135572 199357 YOUNGS, TRACY YOURK, MARY 50 JUSTIN LN 0 5610 61611 0 1611									
WORKSPACES LLC 350 RIVER ST 76241 203177 279418 WRIGHT TRUST, DENNIS & TUESDAY 124 PROCTOR RD 81238 135655 216893 WRIGHT, JEFFREY C 7HILLCREST RD 49667 151599 201466 WRIGHT, MARY 28 FOREST PARK 0 23385 23385 WRIGHT, STEVE W 34 TYLER HILL RD 49397 107744 157141 WRIGHT, STEVE W 34 TYLER HILL RD 49397 107744 157141 WRIGHT, STEVE W 86 FOREST PARK 0 23225 23255 YAMPANIS, ANDREW J YAMPANIS, ANNEMARIE 218 FITZWILLIAM RD 64393 141632 206025 YEAGLE, PID 76 MICHIGAN RD 57935 103381 161316 YITZCHAK, DANIELLA L 23 SHERWOOD LN 86969 211519 298488 YOST, JOHN E 31 WHITE RD 41217 55050 96267 YOUNG, JR, GORDON C YOUNG, DEBORAH A 79 LACY RD 63785 135572 199357 YOUNGS, TRACY FITZWILLIAM RD 1611 0 1611 0 1611 YURENK, KATRINA TOA		,							
WRIGHT TRUST, DENNIS & TUESDAY 124 PROCTOR RD 81238 135655 216893 WRIGHT, DAVID J WRIGHT ET AL, ELLEN D. 8 HILCREST RD 49867 151599 201466 WRIGHT, MARY 7 HILLCREST RD 49629 35573 81202 WRIGHT, STEVE W 28 FOREST PARK 0 23385 23385 WRIGHT, WALTER L WRIGHT, DONNA L 86 FOREST PARK 0 32225 32225 YAMPANIS, ANDREW J YAMPANIS, ANNEMARIE 218 FITZWILLIAM RD 64393 141632 206025 YEAGLE, PID 76 MICHIGAN RD 539 103381 161316 YITZCHAK, DANIELLA L 23 SHERWOOD LN 86969 211519 298488 YOST, JOHN E 30 WHITE RD 510 0 510 0 510 0 510 0 510 0 510 0 510 0 510 0 510 0 510 0 510 0 510 0 510 0 510 0 510 0 510		WOOSTER, LINDA M							
WRIGHT, DAVID J WRIGHT ET AL, ELLEN D. 8 HILLCREST RD 49867 151599 201466 WRIGHT, JEFFREY C 7 HILLCREST RD 45629 35573 81202 WRIGHT, MARY 28 FOREST PARK 0 23385 23385 WRIGHT, STEVE W 34 TYLER HILL RD 49397 107744 157141 WRIGHT, WALTER L WRIGHT, DONNA L 86 FOREST PARK 0 32225 32225 YAMPANIS, ANDREW J YAMPANIS, ANNEMARIE 218 FITZWILLIAM RD 64393 141632 206025 YEAGLE, PID 76 MICHIGAN RD 57935 103381 161316 YITZCHAK, DANIELLA L 23 SHERWOOD LN 86969 211519 294888 YOST, JOHN E 3WHITE RD 31 WHITE RD 510 0 5101 YOUNG, DEBORAH A 79 LACY RD 63785 135572 199357 YOUNGS, TRACY FITZWILLIAM RD 1611 0 1611 YOURK, ALEXANDER E YOURK, MARY 5 DUSTIN LN 0 154873 YURENKA, KATRINA 70 PARKER RD									
WRIGHT, JEFFREY C 7 HILLCREST RD 45629 35573 81202 WRIGHT, MARY 28 FOREST PARK 0 23385 23385 WRIGHT, STEVE W 34 TYLER HILL RD 49397 107744 157141 WRIGHT, WALTER L WRIGHT, DONNA L 86 FOREST PARK 0 32225 32225 YAMPANIS, ANDREW J YAMPANIS, ANNEMARIE 218 FITZWILLIAM RD 64393 141632 206025 YEAGLE, PID 76 MICHIGAN RD 57935 103381 161316 YIZCHAK, DANIELLA L 23 SHERWOOD LN 86969 211519 298488 YOST, JOHN E 3 WHITE RD 510 0 510 YOUNG, JR, GORDON C YOUNG, DEBORAH A 79 LACY RD 63785 135572 199357 YOUNGS, TRACY FITZWILLIAM RD 1611 0 1611 0 1611 YURENK, ALEXANDER E YOURK, MARY 5 DUSTIN LN 0 154873 154873 YURENK, KATRINA 70 DARCIE DR 57935 121063 178998 ZIMARDO, JOHN W									
WRIGHT, MARY 28 FOREST PARK 0 23385 23385 WRIGHT, STEVE W 34 TYLER HILL RD 49397 107744 157141 WRIGHT, WALTER L WRIGHT, DONNA L 86 FOREST PARK 0 32225 32225 YAMPANIS, ANDREW J YAMPANIS, ANNEMARIE 218 FITZWILLIAM RD 64393 141632 206025 YEAGLE, PID 76 MICHIGAN RD 57935 103381 161634 YITZCHAK, DANIELLA L 23 SHERWOOD LN 86969 211519 298468 YOST, JOHN E 3 WHITE RD 510 0 510 YOUNG, JR, GORDON C YOUNG, DEBORAH A 79 LACY RD 63765 135572 199357 YOUNGS, TRACY FITZWILLIAM RD 1611 0 1611 YOURS, TRACY FITZWILLIAM RD 1611 0 1611 YOURK, ALEXANDER E YOURK, MARY 5 DUSTIN LN 0 154873 YURENKA, KATRINA 70 DARCIE DR 57935 121063 176998 ZIMARDO, JOHN W SMITH, ELIZABETH A 77 PARKER RD 82733 324451 407184	,	WRIGHT ET AL, ELLEN D.							
WRIGHT, STEVE W 34 TYLER HILL RD 49397 107744 157141 WRIGHT, WALTER L WRIGHT, DONNA L 86 FOREST PARK 0 32225 32225 YAMPANIS, ANDREW J YAMPANIS, ANNEMARIE 218 FITZWILLIAM RD 64393 141632 206025 YEAGLE, PID 76 MICHIGAN RD 57935 103381 161316 YITZCHAK, DANIELLA L 23 SHERWOOD LN 86969 211519 298488 YOST, JOHN E 33 WHITE RD 510 0 510 YOUNG JR, GORDON C YOUNG, DEBORAH A 79 LACY RD 130572 199357 YOUNGS, TRACY FITZWILLIAM RD 1611 0 1611 YOURK, ALEXANDER E YOURK, MARY 5 DUSTIN LN 0 154873 YURENKA, KATRINA 7 DARCIE DR 57935 121063 17898 ZIMARDO, JOHN W SMITH, ELIZABETH A 77 PARKER RD 82733 324451 407184									
WRIGHT, WALTER L WRIGHT, DONNA L 86 FOREST PARK 0 32225 32225 YAMPANIS, ANDREW J YAMPANIS, ANNEMARIE 218 FITZWILLIAM RD 64393 141632 206025 YEAGLE, PID 76 MICHIGAN RD 57935 103381 161316 YITZCHAK, DANIELLA L 23 SHERWOOD LN 86969 211519 298488 YOST, JOHN E 3 WHITE RD 510 0 510 0 510 0 510 0 510 0 510 0 510 96267 9010G JR, GORDON C YOUNG, DEBORAH A 79 LACY RD 41217 55050 96267 9010G JR, GORDON C 135572 199357	,								
YAMPANIS, ANDREW J YAMPANIS, ANNEMARIE 218 FITZWILLIAM RD 64393 141632 206025 YEAGLE, PID 76 MICHIGAN RD 57935 103381 161316 YITZCHAK, DANIELLA L 23 SHERWOOD LN 86969 211519 298488 YOST, JOHN E 3 WHITE RD 510 0 510 0 510 96267 YOUNG JR, GORDON C YOUNG, DEBORAH A 79 LACY RD 41217 55050 96267 YOURGS, TRACY FITZWILLIAM RD 1611 0 1611 YOURK, ALEXANDER E YOURK, MARY 50USTIN LN 0 154873 YURENKA, KATRINA 7 DARCIE DR 57935 121063 17898 ZIMARDO, JOHN W SMITH, ELIZABETH A 77 PARKER RD 82733 324451 407184	,								
YEAGLE, PID 76 MICHIGAN RD 57935 103381 161316 YITZCHAK, DANIELLA L 23 SHERWOOD LN 86969 211519 298488 YOST, JOHN E 23 SHERWOOD LN 86969 211519 298488 YOST, JOHN E 3 WHITE RD 510 0 510 YOUNG JR, GORDON C YOUNG, DEBORAH A 79 LACY RD 63785 135572 199357 YOUNGS, TRACY FITZWILLIAM RD 1611 0 1611 YOURK, ALEXANDER E YOURK, MARY 5 DUSTIN LN 0 154873 YURENKA, KATRINA 7 DARCIE DR 57935 121063 178998 ZIMARDO, JOHN W SMITH, ELIZABETH A 77 PARKER RD 82733 324451 407184	,	,							
YITZCHÁK, DANIELLA L 23 SHERWOOD LN 86969 211519 298488 YOST, JOHN E WHITE RD 510 0 510 YOST, JOHN E 3 WHITE RD 3 WHITE RD 41217 55050 98267 YOUNG JR, GORDON C YOUNG, DEBORAH A 79 LACY RD 63785 135572 199357 YOUNGS, TRACY FITZWILLIAM RD 6161 0 1611 YOURK, ALEXANDER E YOURK, MARY 5 DUSTIN LN 0 154873 YURENKA, KATRINA 7 DARCIE DR 57935 121063 178998 ZIMARDO, JOHN W SMITH, ELIZABETH A 77 PARKER RD 82733 324451 407184	,	YAMPANIS, ANNEMARIE							
YOST, JOHN E WHITE RD 510 0 510 YOST, JOHN E 3 WHITE RD 3 WHITE RD 41217 55050 96267 YOUNG JR, GORDON C YOUNG, DEBORAH A 79 LACY RD 63785 135572 199357 YOUNGS, TRACY FITZWILLIAM RD 1611 0 1611 YOURK, ALEXANDER E YOURK, MARY 5 DUSTIN LN 0 154873 154898 YURENKA, KATRINA 7D ARCIE DR 57935 121063 178998 ZIMARDO, JOHN W SMITH, ELIZABETH A 77 PARKER RD 82733 324451 407184									
YOST, JOHN E 3 WHITE RD 41217 55050 96267 YOUNG JR, GORDON C YOUNG, DEBORAH A 79 LACY RD 63785 135572 199357 YOUNGS, TRACY FITZWILLIAM RD 1611 0 1611 YOURK, ALEXANDER E YOURK, MARY 5 DUSTIN LN 0 154873 YURENKA, KATRINA 7 DARCIE DR 57935 121063 178998 ZIMARDO, JOHN W SMITH, ELIZABETH A 77 PARKER RD 82733 324451 407184	,								
YOUNG JR, GORDON C YOUNG, DEBORAH A 79 LACY RD 63785 135572 199357 YOUNGS, TRACY FITZWILLIAM RD 1611 0 1611 YOURK, ALEXANDER E YOURK, MARY 5 DUSTIN LN 0 154873 YURENKA, KATRINA 7 DARCIE DR 57935 121063 178998 ZIMARDO, JOHN W SMITH, ELIZABETH A 77 PARKER RD 82733 324451 407184					-				
YOUNGS, TRACY FITZWILLIAM RD 1611 0 1611 YOURK, ALEXANDER E YOURK, MARY 5 DUSTIN LN 0 154873 154873 YURENKA, KATRINA 7 DARCIE DR 57935 121063 178998 ZIMARDO, JOHN W SMITH, ELIZABETH A 77 PARKER RD 82733 324451 407184									
YOURK, ALEXANDER E YOURK, MARY 5 DUSTIN LN 0 154873 154873 YURENKA, KATRINA 7 DARCIE DR 57935 121063 178998 ZIMARDO, JOHN W SMITH, ELIZABETH A 77 PARKER RD 82733 324451 407184		TOUNG, DEBORAH A							
YURENKA, KATRINA 7 DARCIE DR 57935 121063 178998 ZIMARDO, JOHN W SMITH, ELIZABETH A 77 PARKER RD 82733 324451 407184									
ZIMARDO, JOHN W SMITH, ELIZABETH A 77 PARKER RD 82733 324451 407184		YOURK, MARY							
ZIMMEL, JANE L 9 WEBSTER ST 61202 64811 126013		SMITH, ELIZABETH A							
			9 WEBSIER SI	61202	64811	126013			